

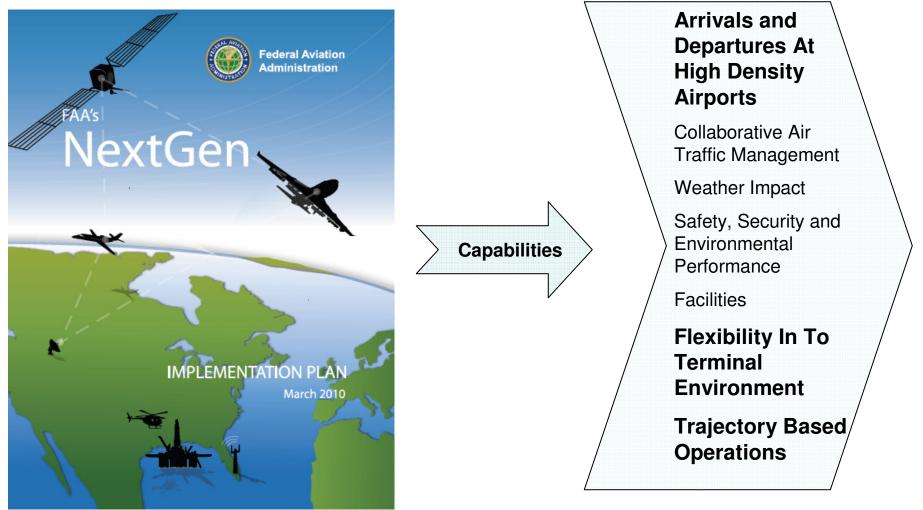


Aviation Augmentation Systems Update



GNSS is a Key Enabler for NextGen





International Committee on GNSS (ICG-5)

RNP and ADS-B (RAD) Enabled with GNSS PNT

	Navigation (≥ 99.0% Availability)		Surveillance (≥99.9% Availability)			Positioning	
	Accuracy (95%)	Containment (10 ⁻⁷)	Separation	NACp (95%)	NIC (10 ⁻⁷)	GNSS PNT (99.0 – 99.999%)	
En Route	*10 nm	20 nm	5 nm	0.1 nm (7)	1 nm (5)		
	*4 nm	8 nm				GPS	
	*2 nm	4 nm					
Terminal	*1 nm	2 nm	3 nm	0.05 nm (8)	0.6 nm (6)	SBAS	
LNAV	*0.3 nm	0.6 nm					
RNP (AR)	*0.1 nm	**0.1 nm	2.5 nm DPA	0.05 nm (8)	0.2 nm (7)		
LPV	16m/4m	40m/50m	2.5 nm	0.05 nm (8)	0.2 nm (7)		
LPV-200	16m/4m	40m/35m	DPA				
GLS Cat-I	16m/4m	40m/10m	2.0 nm	121 m (8)	0.2 nm (7)	GBAS	
GLS Cat-III	16m/2m	40m/10m	IPA			GDAO	

*Operational requirements are defined for total system accuracy, which is dominated by fight technical error. Position accuracy for these operations is negligible.

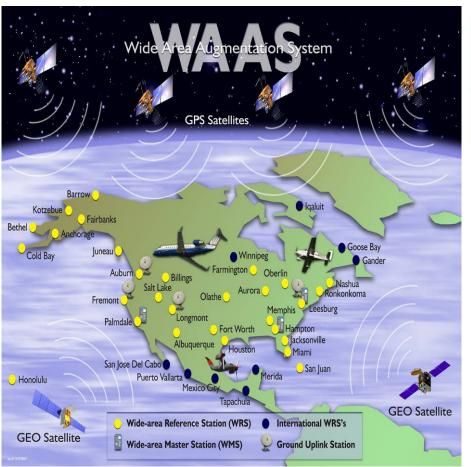
** Containment for RNP AR is specified as a total system requirement; value representative of current approvals.

Dependent Parallel Approach (DPA) Independent Parallel Approach (IPA) Surveillance Integrity Level (SIL) Navigation Integrity Category (NIC) Navigation Accuracy Category for Position (NACp)



Wide Area Augmentation System (WAAS)







38 Reference Stations

3 Master

Stations



4 Ground Earth Stations



2 Geostationary Satellite Links

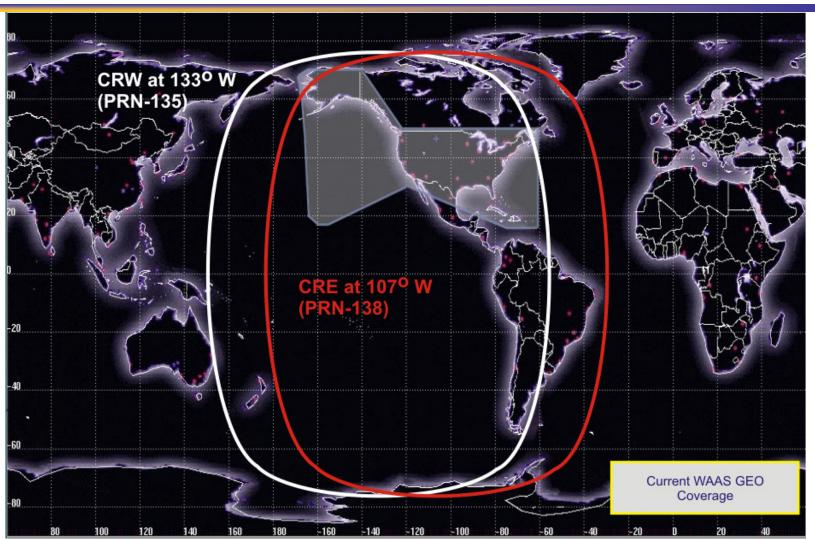


2 Operational Control Centers



Current WAAS GEOs



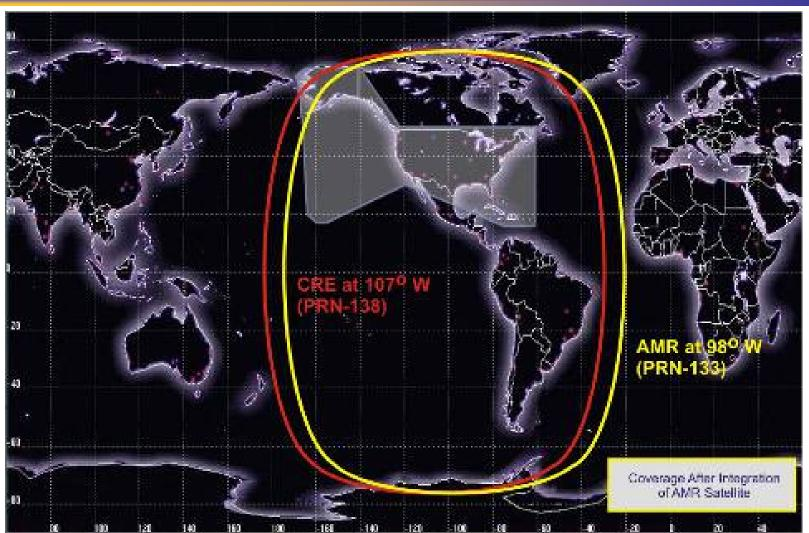


International Committee on GNSS (ICG-5)



Gap Filler GEO



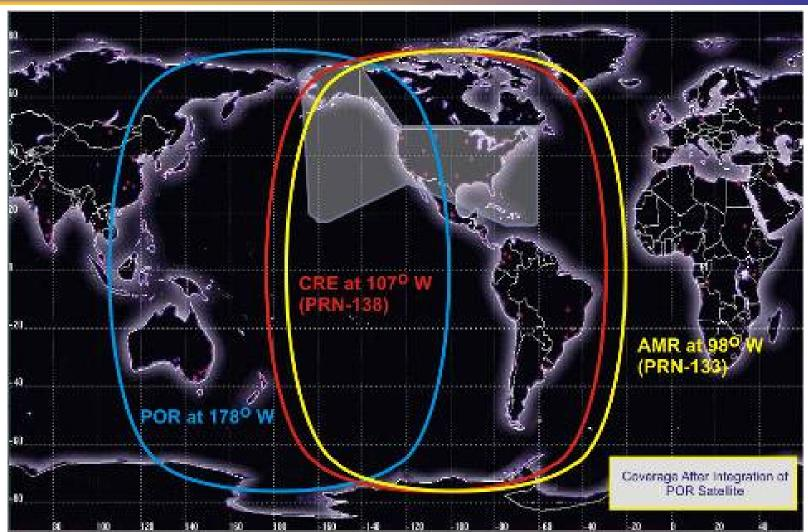


International Committee on GNSS (ICG-5)







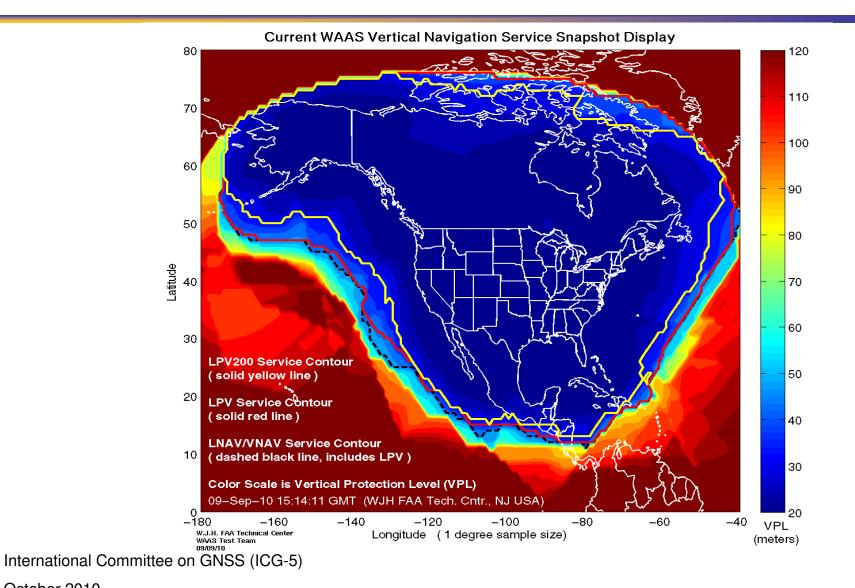


International Committee on GNSS (ICG-5)



Current WAAS LPV Performance

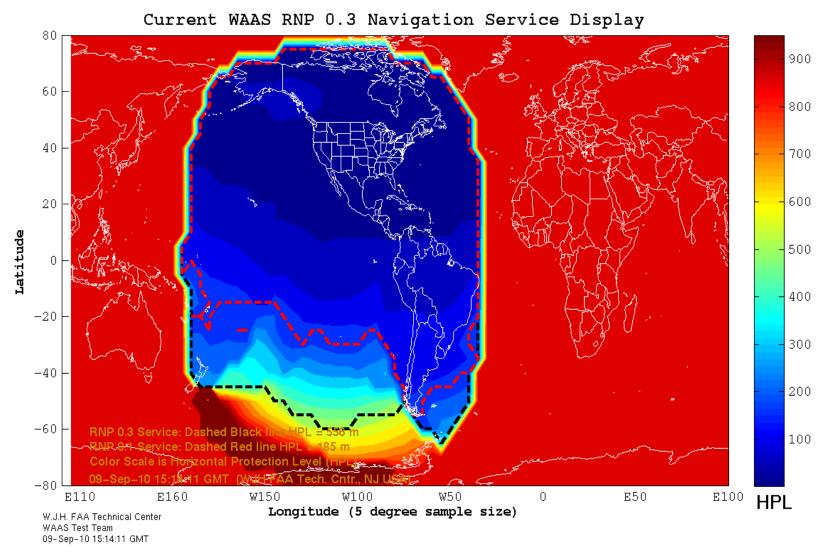






Current WAAS RNP .3 Performance



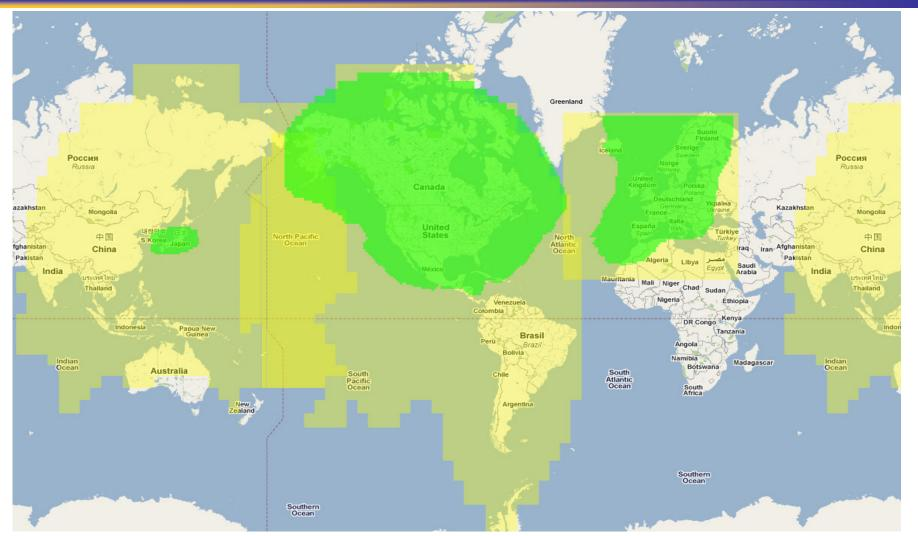


International Committee on GNSS (ICG-5)



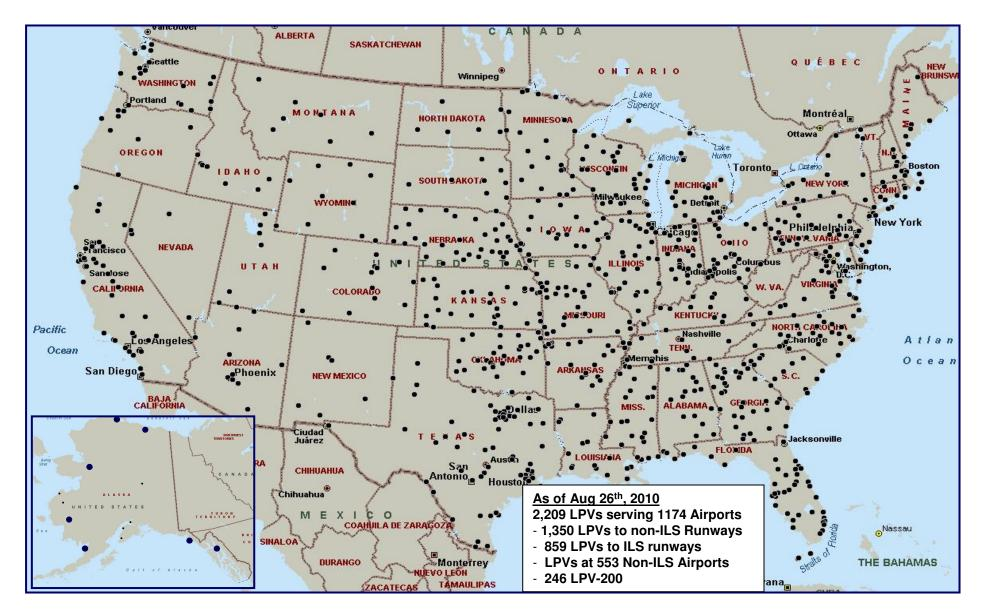
Combined SBAS Snapshot





International Committee on GNSS (ICG-5)

WAAS Approach Procedures Today







<u>Completed Aircraft Approvals</u>

- Astra 1125*
- Beech 400*,
- Boeing B-737-200, B-727-200, B-737
- Bombardier Q-series, Q-300, Q-400
- Bombardier CL-600/60
- Bombardier DHC-8-400 series 'Q-400'
- Citation 550 Bravo Series,
- Citation V 560 Series, & XL, , 525*, Fleet
- DeHaviland 'Dash-8'
- Falcon 10, 20D, 50, 50*

- Gulfstream G-II*
- KingAir 200*, 350
- LEAR 31A, 35, 35A,
- LEAR 40, 40XR, 45, 45XR, 60
- MD-87
- S-76, S-76B, S-76C++
- Sabre 65
- **Projected Aircraft Approvals**

- ATR-42
- Beech Be-200, -300
- Boeing B-727-200 C&F, B-737
- Bell 412
- Cessna Citation II
- Cessna Citation 560XL/XLS, 650
- Cessna Citation VII, Encore
- C-9

International Committee on GNSS (ICG-5)

- Northrop Grumman T-38
- Gulfstream G-II, G-III
- Falcon 20, 2000
- Hawker 125-700B
- King Air 300, RC-12, US Army
- PC-12
- Embraer NB-145



Rockwell-Collins



Completed Aircraft LPV STCs:

- Bombardier Challenger CL-604
- Bombardier CRJ-200
- Cessna Citation Jet CJ-1+, 2+, 3
- King Air-300
- Hawker 800XP
- Cessna Citation Encore+



International Committee on GNSS (ICG-5) October 2010

Aircraft LPV STCs in work:

Estimate completion w/in 6 months:

- Bombardier CRJ-700/900
- Beechcraft Premier 1 & 1A
- Beechcraft King Air
- 200,200GT,300,350,C90GTi
- Hawker 400XP, 750, 850/XP, 900XP
- Beechjet 400A (est. 30 Sep for STC)

Estimate completion w/in 12 months:

- Dassault Falcon 20, 50/EX, 2000/EX
- Piaggio P-180
- Gulfstream G-150, G-200
- Bombardier Lear 60XR

Estimate Completion w/in 18 months:

Bombardier Challenger CL-300, CL-605







Approved Avionics LPV TSOs:

• Primus Epic FMS

Pending Avionics LPV TSOs:

- Primus 2000 (NZ-2000)
- APEX
- EPIC (in other airframes)
- KSN 770 (for GA aircaft)

Approved Aircraft LPV STCs:

• Gulfstream G-450 & -550

Pending LPV STC Approvals:

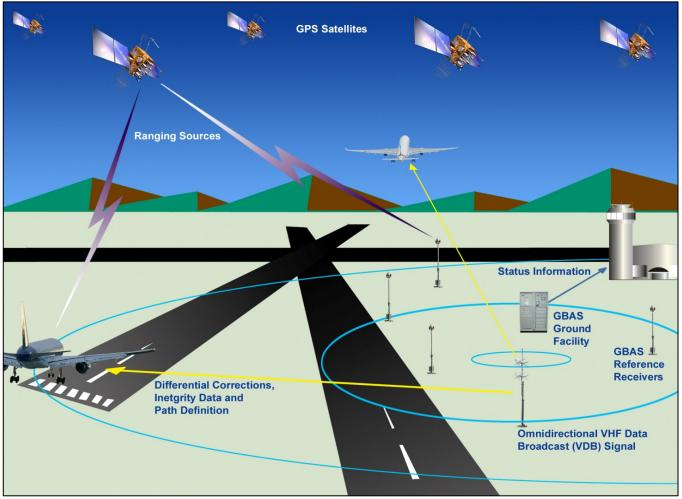
- Gulfstream G-IV, G-V
- F-900B,-900EXC
- Challenger CL-601
- Hawker 800
- Citation X
- PC-12
- Viking
- Dassault EASy
- Cessna Sovereign



Local Area Augmentation System (LAAS)



- Precision Approach For CAT- I, II, III
- Multiple Runway Coverage At An Airport
- 3D RNP Procedures (RTA), CDAs
- Navigation for Closely Spaced Parallels
- Super Density Operations



International Committee on GNSS (ICG-5)





- Cat-I System Design Approval at Memphis Complete
- Cat-III Validation by 2010
- Cat-III Final Investment Decision by 2012

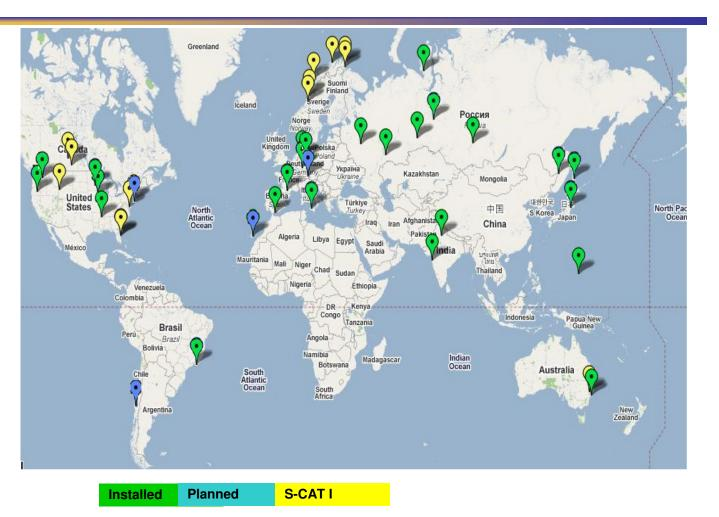




GBAS Facilities



- Current airlines GBAS equipped
 - Continental
 - Delta Airlines
 - Qantas
 - Air Berlin
 - TuiFly
 - Sonair
 - Air Vanatu
 - Emirates
- Over 15 countries have active GBAS programs





LAAS/GBAS International Efforts







Commercially Available GPS Jammer (so called "Personal Privacy Device")






International Committee on GNSS (ICG-5)



LAAS Antenna Location



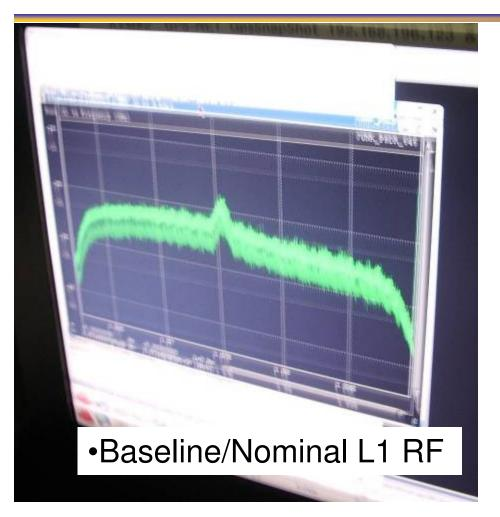


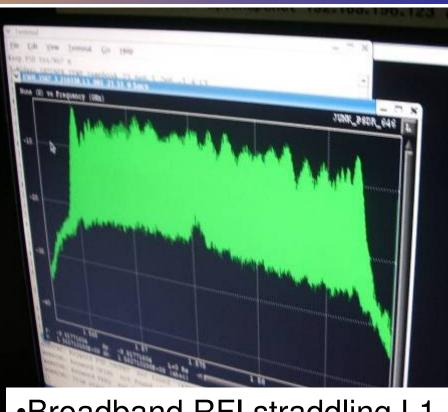
International Committee on GNSS (ICG-5)



Zeta "SnapShot" System Data







•Broadband RFI straddling L1







Summary



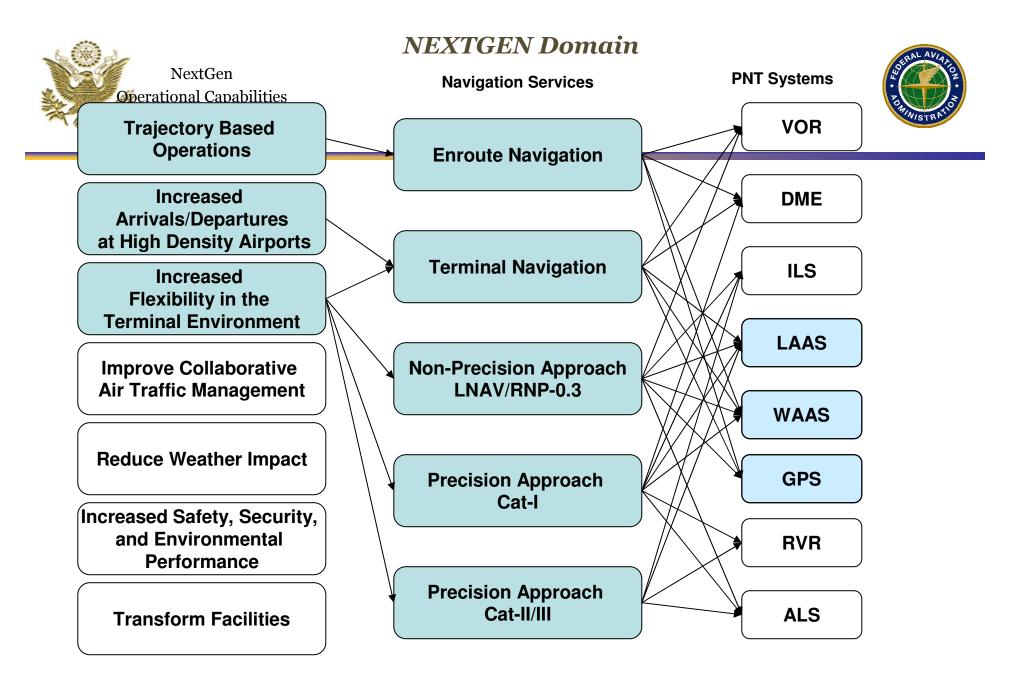
- WAAS implementation progressing on track
- Geostationary satellite procurement activities underway to mitigate recent failures
- LAAS program activities underway for Cat-III
- RFI challenges being investigated





Questions

International Committee on GNSS (ICG-5)



International Committee on GNSS (ICG-5)