

GNSS for the Developing World:

Collaborations for Scientific Exploration and Applications for Societal Benefits



Patricia H. Doherty
Institute for Scientific Research
Boston College

Space-Based Positioning Navigation and Timing National Advisory Board Meeting 20 November 2019. Cocoa Beach, Florida

The Boston College/Abdus Salam International Centre for Theoretical Physics Collaboration and Outreach Workshops

2009 - the first joint activity









G8-UNESCO World Forum on 'Education, Research and Innovation: New Partnership for Sustainable Development'

(My introduction to the developing world...

Africa's Science and Technology Plan of Action (1) clearly states Africa's commitment to develop and use science and technology for socio-economic transformation and full integration into the world economy.





Global Navigation Satellite Systems (GNSS) are a space technology that can help meet that goal.

1) Africa's Science and Technology: Consolidated Plan of Action (2006): www.nepadst.org

GNSS Applications – Significant Benefits to the Developing World

- Increase food security
- Provide efficient emergency location services; disaster relief
- Improve mapping and surveying
- Wildlife conservation and natural resource management
- Provide greater precision and safety in land, sea and air navigation
- Scientific research and exploration SPACE SCIENCE



Wildlife Conservation



Land Navigation

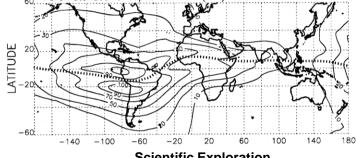


Water Navigation

Air Navigation



Disaster Relief



Scientific Exploration

Initial Project Goals

- To help build a knowledgeable GNSS African workforce
- To encourage the use of GNSS for societal and economic development and scientific exploration
 - Increase food security; manage natural resources; wildlife conservation
 - Provide efficient emergency location services;
 disaster relief
 - Improve mapping and surveying
 - Provide greater precision and safety in land, sea and air navigation
 - Scientific research and exploration













10 Workshops held since 2009



Most held at the Abdus Salam International Centre for

Theoretical Physics, Trieste, Italy

2014 held in Kigali, Rwanda

Curriculum

- Fundamentals of GNSS
- State of the art GNSS Technologies
- Scientific Exploration using GNSS
 - Ionosphere, Space Weather
- Data acquisition, processing and analysis
- Aviation Applications
- Lego Robots Contest
- Geocache Challenge
- Android phones using GNSS







5th Workshop – 2014 Kigali, Rwanda African School on Space Science

GNSS fundamentals and scientific exploration together with a greater focus on space and solar physics and how solar events can affect our technology on Earth – specifically GNSS.









Themes have matured

GNSS, Navigation, Ionosphere, Space Weather

- 2009: Satellite Navigation Science and Technology for Africa
- 2010: Satellite Navigation Science and Technology for Africa
- 2012: Science Applications of GNSS in Developing Countries
- 2013: GNSS Data Application to Low Latitude Ionospheric Research
- 2014: African School on Space Science, Rwanda
- 2015: Ionospheric Effects on SBAS and GBAS Applications at Low Latitudes
- 2016: The Use of Ionospheric GNSS Satellite Derived TEC for Navigation, Ionospheric and Space Weather Research
- 2017: Space Weather Effects on GNSS Operations
- 2018: Space Weather Effects on GNSS Operations at Low Latitudes
- 2019: Ionospheric Forecasting on GNSS Operations in Developing Countries:

Findings and Challenges

Significant Relevance for PNT



Geographical Area Extended

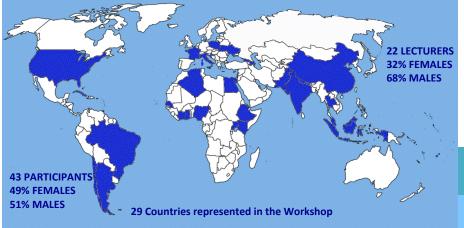


Workshop on Space Weather Effects on GNSS Operations at Low Latitudes

The Abdus Salam ICTP Trieste - Italy, 23 April - 4 May 2018



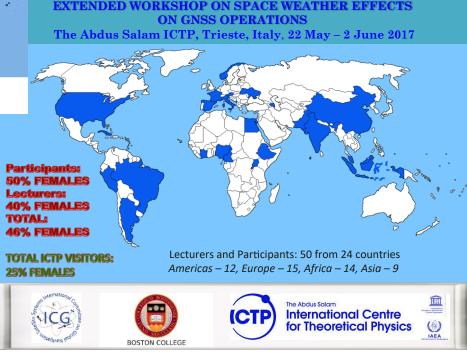




2018 - 29 countries 2019 + Mexico

WELCOME

2017 – 24 countries



Increasing number of students and young scientists studying and using GNSS and their applications

(Many more applications than we can support)













Increasing participation by women

45% in 2018, 49% in 2019







17 women from 14 countries – May 2017

Hands-On Laboratories



Small Group Projects Typically on Positioning under Space Weather Events



Workshops Resulted in Sustainable Developments Measuring the Impact

- Regional workshops
- Government interest
- Infrastructure
- Scientific

collaborations

- Academic programs
- •New PhD level

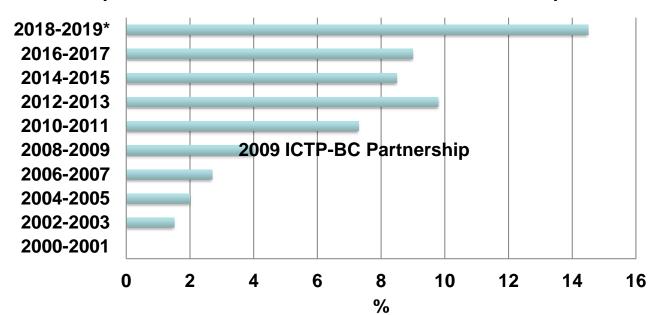
scientists using

GNSS

Increased publications

% of the Total number of papers published on "equatorial ionosphere" by African scientists

(first author African working in Africa)
(source Web of Science Core Collection)



From 2010 to May 2019: 86% of the papers written by African scientists trained trough ICTP-BC partnership activities

African Success Stories – just a few of many

Dr. Babatunde Rabiu
Director NASDRA

1st President, **African Geophysical Society**Delivered the 70th inaugural lecture
at Federal University of Technology, Akure

Dr. Baylie Damtie Former President Bahir Dar University President Kepler University, Rwanda

Dr. Melesseuw Nigussie Bahir Dar University – first PhD recipient ICTP STEP Program // AGU Award Winner

Dr. Andrew Akala, Nigeria BC Fullbright Scholar // AGU Award Winner

PhDs Awarded to former participants

Dr. Joseph Olwendo, Kenya

Dr. Amira Shimeis, Egypt

Dr. Ibrahim Salem, Egypt

Dr. John Bosco Habarulema, Uganda

Dr. Daniel Okoh, Nigeria

Dr. Patrick Sibanda, Zambia

And others...





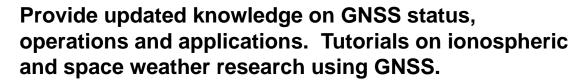
What's next?



2020 - African Workshop on GNSS and Space Weather

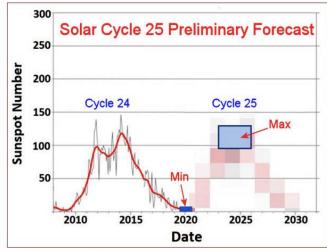
October 5-16, 2020 UN Affiliated Regional Centre for Space Science and Technology Education, Rabat, Morocco






Workshop expected to gain regional interest. Increased participation by African young scientists and students.





Participants Appreciate PNT Professionals



Thanks for your attention!

Please join us in a future workshop supporting the next generation of GNSS knowledgeable scientists in the developing world.

Patricia H. Doherty
Boston College
Patricia.Doherty@bc.edu
http://www.bc.edu/isr



Thanks to our collaborators and sponsors:







