MARITIME NAVIGATION NEXT-GEN. Back to the Future

14th. PNTAB Meeting Dec. 10-11, 2014

Washington

The Omni Shoreham Hotel
Refaat Rashad

GPS- a Component of the Global Critical Applications



14th. PNTAB Meeting Dec. 10-11, 2014, Omni Shoreham Hotel Washington

WORLED MARITIME GPS USERS



Overseas










Narrow Waterways






Surveying and offshore operations

GPS is playing an increasingly important role in the management of ports











Heavy left carriers







CRUISE LINER







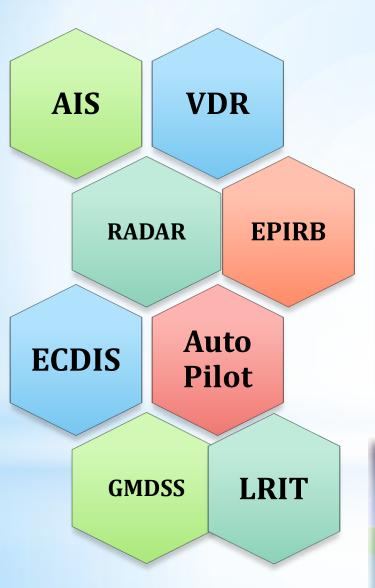
GPS is Already Central to the Maritime Navigation


*The maritime market includes merchant vessels, and vessels operating on inland waterways. Leisure vessels are by far the largest category with millions of devices.

All sea-going vessels of 100 gross tons or more are vessels that are required to comply with the International Maritime Organization's Safety of Life at Sea (SOLAS) are mandated to carry an Electronic Radio Navigation System.

*The efficiency and the safety are the key issues of the maritime transport.

SHIP'S EQUIPMENT DEPEND ON GPS









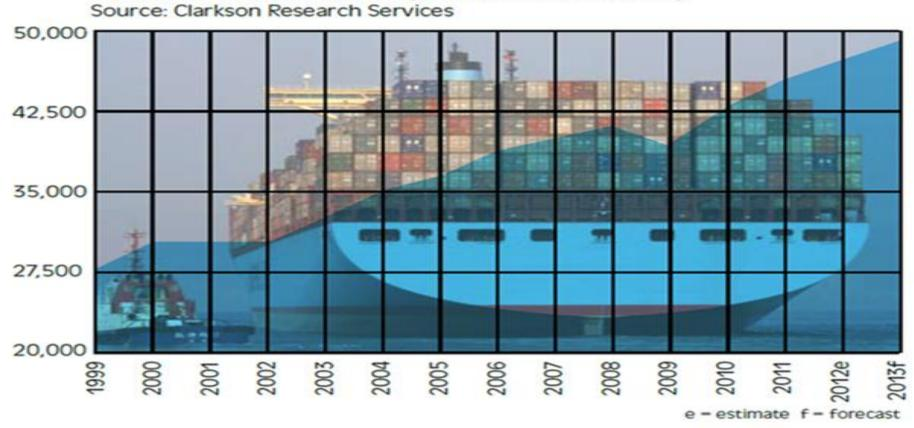
*MARITIME USER REQUIRIMENTS

- *Availability
- *Accuracy
- *Reliability
- *Continuity
- *Accessibility
- *Integrity

This requirements are provided by the GPS and Augmentation systems

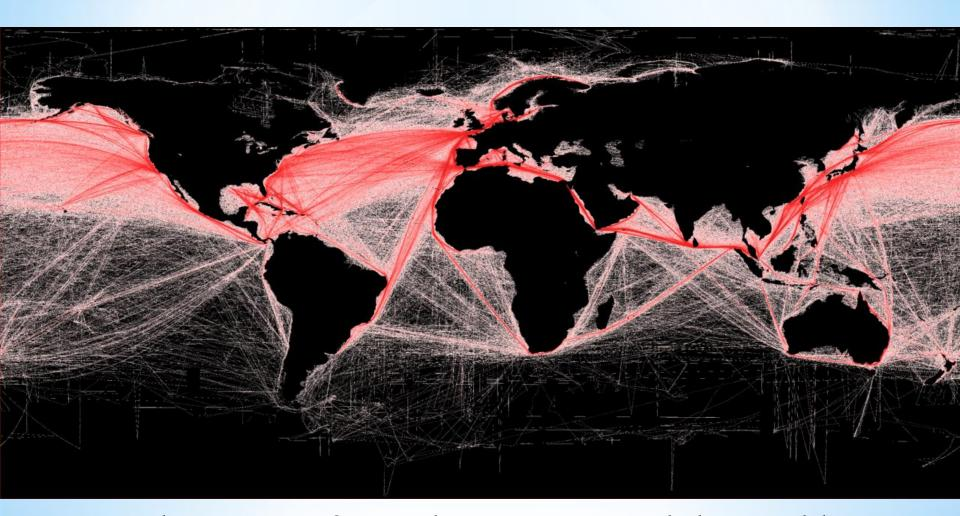
Why Maritime

World seaborne trade (billion tonne-miles)



Sea-born Trade amounted to 8.7 billion Tons 2013 About 700,000 ships carry the world Trade

*MARITIME ROUTES



A wide variety of vessels moves around the world Maritime Transport Increasingly Relays on the GPS

14th. PNTAB Meeting Dec. 10-11, 2014, Omni Shoreham Hotel Washington



- *In U.S over 300 commercial sea and river ports, handle more than 2 billion tons of import/export cargo annually.
- * In 2011, oceangoing vessels made 68,036 calls at U.S. ports.
- *The average vessel size per call was 53,832 deadweight tons.
- *In 2011, U.S. ports accounted for nearly 7.3% of global vessel calls and ranked second in terms of overall calls.



14th. PNTAB Meeting Dec. 10-11, 2014, Omni Shoreham Hotel Washington



14th. PNTAB Meeting Dec. 10-11, 2014, Omni Shoreham Hotel Washington

So, What is The Problem



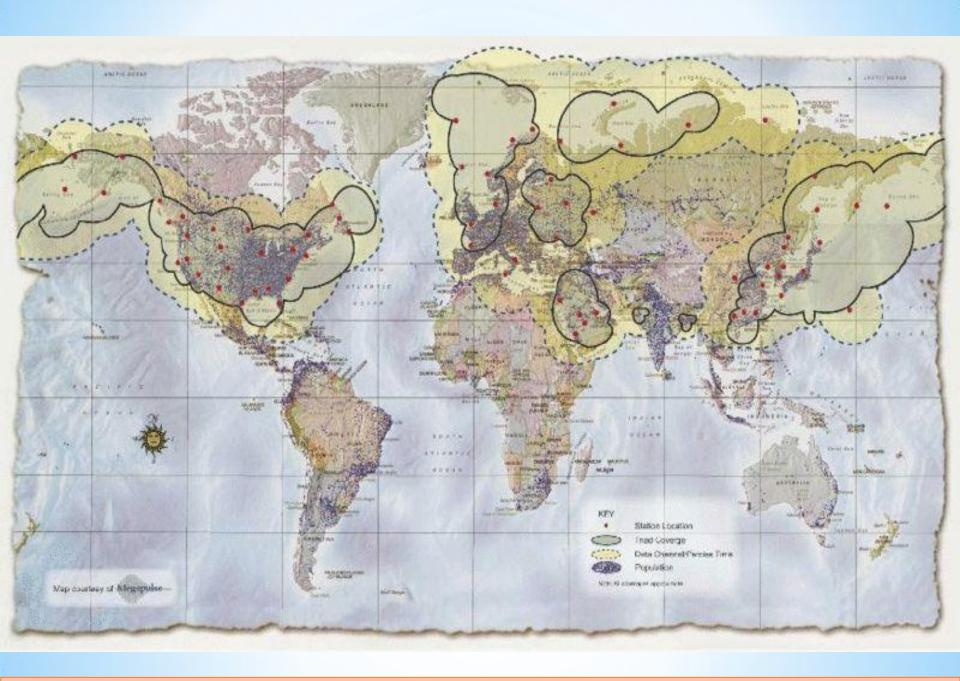
Where is The Question

* Can The Maritime Transport Withstand The Jamming Or Outage Of GPS?

The Answer is **NO**

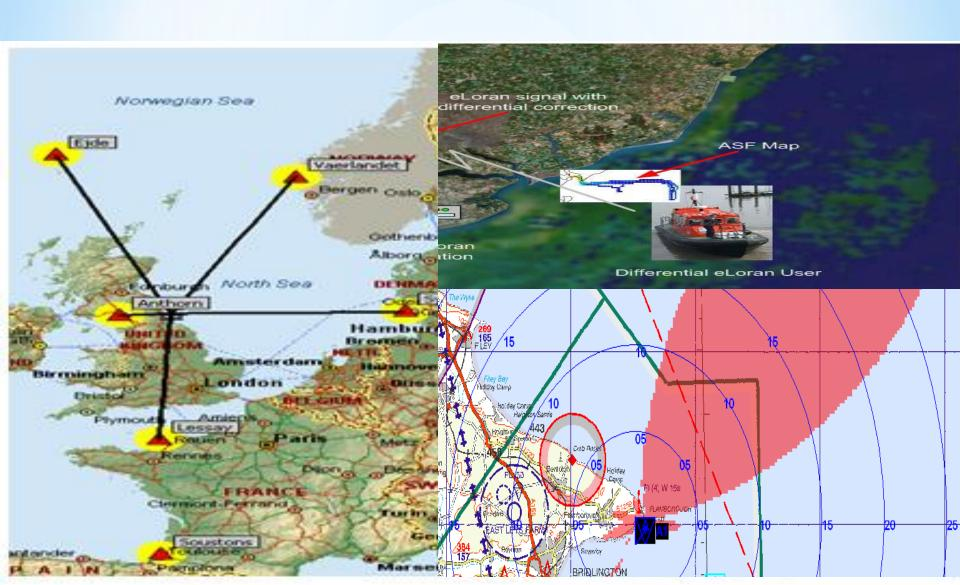
Back To The History TO Secure the Future

eLORAN is the Way Ahead to Backup GPS and Secure PNT



14th. PNTAB Meeting Dec. 10-11, 2014, Omni Shoreham Hotel Washington

* THE UK HAS TAKING THE INITIATIVE To Backup The GPS Denial



- *eLoran, is the advanced system of the original long lasted of old loran-c system.
- *eLoran will be based on low frequency, strong signals with interference resistance capability, Pseudo Range measurement, and capable of prorogating, for hundreds of miles.
- *eLoran meets the: Accuracy, Availability, Reliability, Continuity, Accessibility and Integrity requirements for the PNT and can augment for GPS
- *Loran signal is 10,000 times stronger than the GPS signal
- *IMO and IALA have recognized eLoran as an independent backup system to the GNSS for Marine Navigation.

*Conclusion

*e Loran is The Number One Candidate to Complement For PNT *And is The Genuine Backup System To Maintain The Success of *The GPS



*Three messages I wanted to pass,

*1-Maritime Transport is important for the nations economy,

*2- GPS is essential for the safety of marine navigation and

*3- eloran May Save The Day If GPS Signal Is Lost.

