

Space-Based PNT Executive Committee and Interagency Focus

December 10, 2014
Harold W. Martin III
Director



National Space Policy, 2010



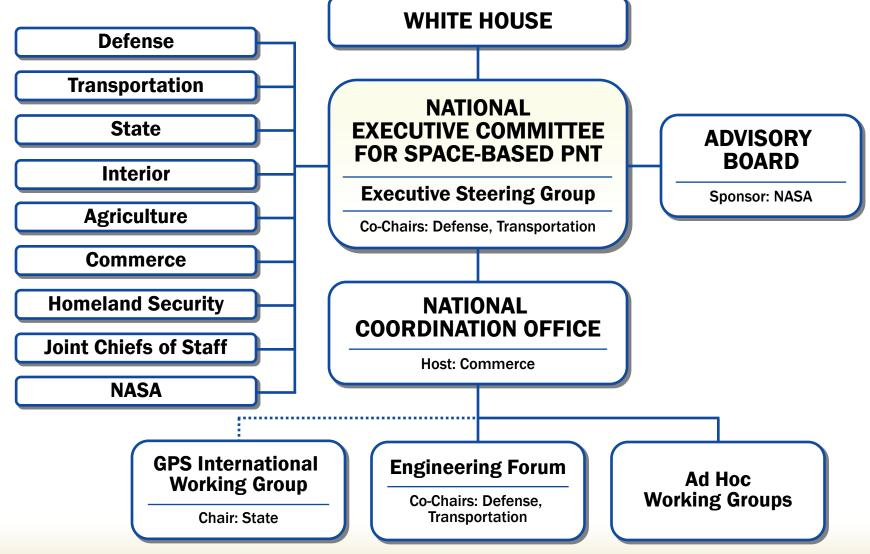
The U.S. must maintain its leadership in the service, provision and use of Global Navigation Satellite Systems (GNSS)

- Provide continuous worldwide access to GPS for peaceful uses, free of direct user charges
- Encourage compatibility and interoperability with foreign GNSS services
- Operate and maintain constellation to satisfy civil and national security needs
 - Foreign PNT may be used to strengthen resiliency
- Invest in domestic capabilities and support international activities to detect, mitigate and increase resiliency to harmful interference



U.S. Space-Based PNT Organization Structure







EXCOM Scope



- GPS: Maintain U.S. Leadership
- Augmentations:
 - Wide-Area Augmentation System (WAAS)
 - Nationwide Differential GPS System (NDGPS)
 - Others
- Resilience of GPS users
- Spectrum: from RF Jamming to Management
- Outreach: Government, Industry, and International

Space-Based PNT EXCOM: More Than Just GPS



EXCOM Focus Areas



- Critical Infrastructure Security and Resiliency
 - NSPD-39, National Space Policy (PPD-4)
 - Presidential Policy Directive (PPD) -21 Critical Infrastructure Security and Resilience
 - Executive Order (EO) 13636 Improving Critical Infrastructure Cybersecurity
 - National Infrastructure Protection Plan 2013
- Civil Jammer Proliferation and Enforcement Actions
- Economic Assessment Phase 2
- Spectrum

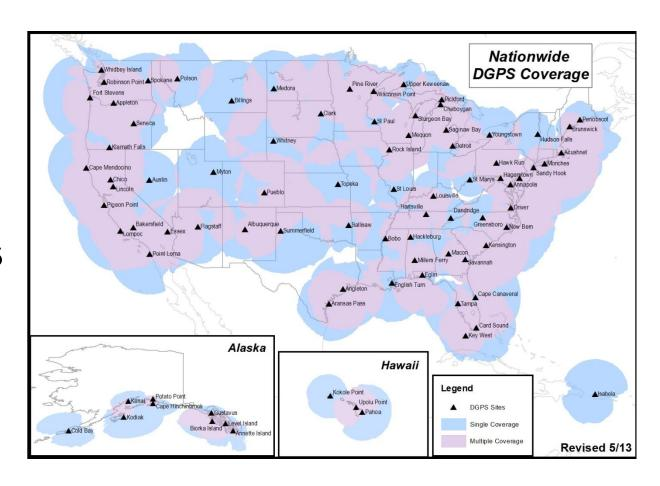


Nationwide Differential GPS (NDGPS)



Sponsors: U.S. Coast Guard & Department of Transportation

- 80+ sites
- Broadcasts GPS correction signals
- Improved accuracy & integrity





Assessment of Future of NDGPS



- Joint U.S. Coast Guard & Department of Transportation Federal Register Notice 16 April 2013
- Current Activity: Identify and assess alternatives
- Decision timeline: No earlier than fall/winter 2014
- Continue uninterrupted NDGPS service to users as currently provided until future decision reached
- Public/user community information/ involvement in decision processes and next steps

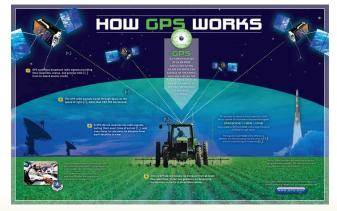


GPS Outreach: Raising Public Awareness



- GPS.gov
 - Customer oriented
 - Mobile-friendly format
 - Education homepage with resources for teachers
- STEM education efforts
- Co-sponsored museum exhibits
- International conferences
- Newsletter for Capitol Hill







Summary



- GPS receives national-level attention and guidance
- U.S. policy upholds longstanding commitments to free, continuous, worldwide GPS access
- GPS component of Critical Infrastructure Resiliency is being examined
- Spectrum protection issues continue for GPS and have national-level attention
- Broad outreach efforts to promote understanding of GPS across America and beyond



Thank You!



Contact Information:

National Coordination Office for Space-Based PNT

1401 Constitution Ave, NW - Room **2518**

Washington, DC 20230

Phone: (202) 482-5809

www.gps.gov

Harold.Martin@gps.gov