Banda Aceh, December 26, 2004

Tracking Tsunamis with GNSS: Towards an Improved Indo-Pacific Tsunami Early Warning Network

Craig Dobson and John LaBrecque NASA Science Mission Directorate And

The READI Network Team

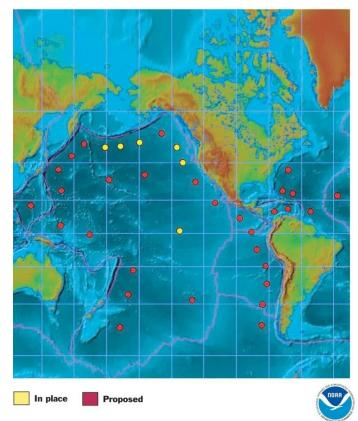
Japan, March 11, 2011

Current Tsunami Warning System

Earthquake-Magnitude-Based Tsunami Warnings (NOAA's PTWC)

Mw less than 6.5 (Mw: Moment Magnitude)	Earthquake Message Only
Mw 6.5 to 7.5	Tsunami Information Bulletin
Mw 7.6 to 7.8	Regional Tsunami Warning
Mw > 7.8	Expanding Warning / Watch
Confirmed Teletsunami	Pacific-Wide Warning

Proposed DART Buoy System



Unfortunately,

- 1. Seismic Mw estimates require 20 minutes or more for an accurate solution;
- 2. Earthquake magnitude is not a reliable indicator of a resulting tsunami;
- 3. DART system requires considerable maintenance and provides point source data.

Proposed: Indo-Pacific GNSS Disaster Early Warning Network

Pacific Basin Earthquakes and Volcanic Eruptions pose regional hazards that do not obey national boundaries.

The Pacific Basin is ringed by subduction zones and violent volcanoes with demonstrated ability to generate large earthquakes and devastating tsunamis that propagate basin wide.

A moderately sufficient GNSS network has been deployed within the circum-Pacific and on Pacific Islands.

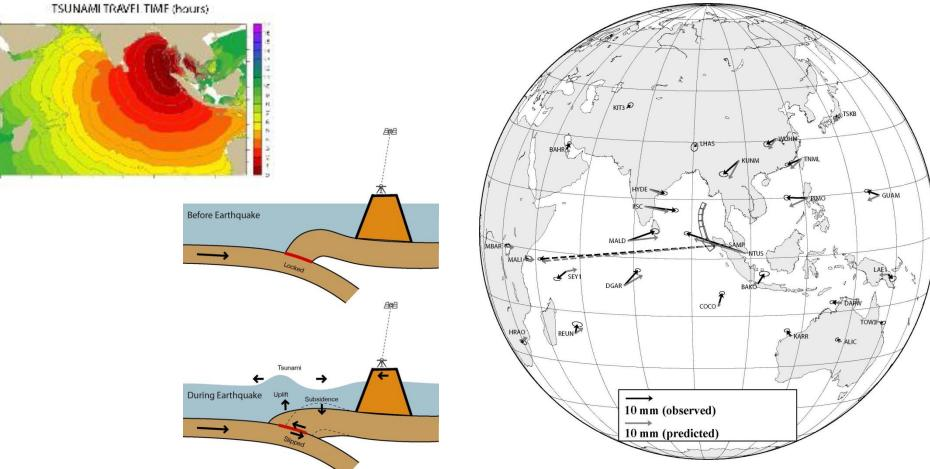
Communication infrastructure is available for near real time GNSS data distribution either continuous or event responsive.

It is proposed that this network begin real time distribution.

Global Navigation Satellite Systems (GNSS) Can Provide Faster Tsunami Prediction

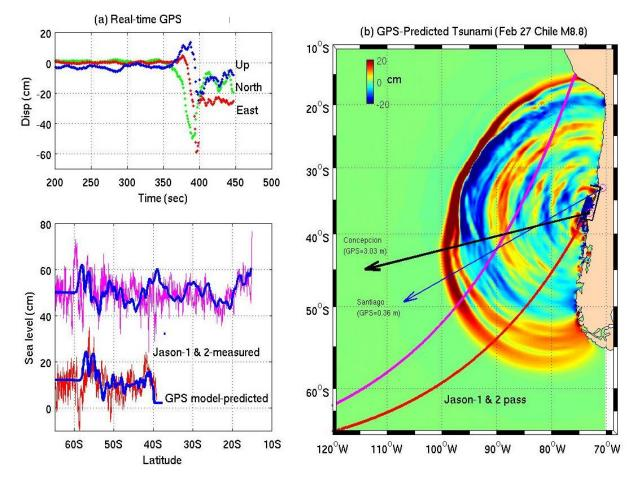
Post Processing of regional geodetic data taken on December 26[,]2004 Demonstrated the Value of a Global Regional GNSS Real Time Network

A Dense Global Real Time GPS Network would have warned of the Indian Ocean Tsunami within minutes- hours to days before the seismic analysis-



GPS station displacements on 26 December, 2004 observed by the International GNSS Service Network (IGS/GGOS). The largest arrow (SAMP) has been scaled down by a factor of two for clarity. Ref: Blewitt, Hammond, Kreemer, Plag, Stein, Okal, 2009, J. Geodesy.

February 27, 2010: Chile M8.8 Earthquake Demonstrated First Real **Time GPS based Tsunami Prediction using GDGPS** with NASA Applied Sciences funding to The GREAT Alert Project



Tony Song , Yoaz Bar-Sever, et al. /JPL

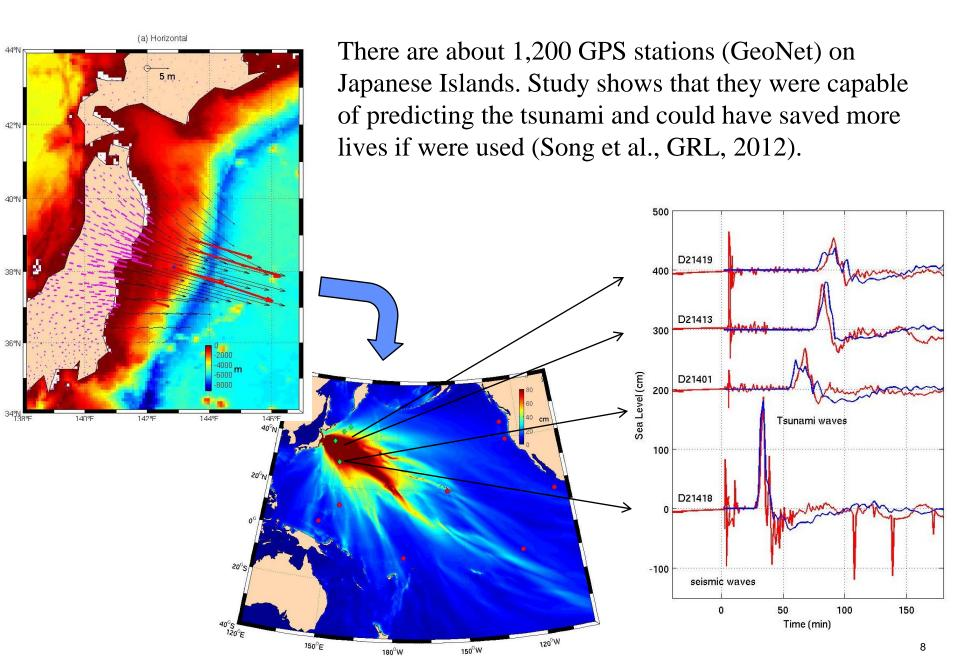
Song Y.T., 2007, Detecting tsunami genesis and scales directly from coastal GPS Stations, Geophys Res. Ltts. (a): NASA's Global **Differential GPS (GDGPS)** measures the Chile M8.8 earthquake displacement in real time at Santiago.

(b): JPL GREAT alert team predicts a moderate sized tsunami using the realtime GPS and the Song tsunami generation model.

(c): NASA/CNES satellites Jason-1 and Jason-2 confirm the tsunami amplitude prediction of the GPS-based model prediction.

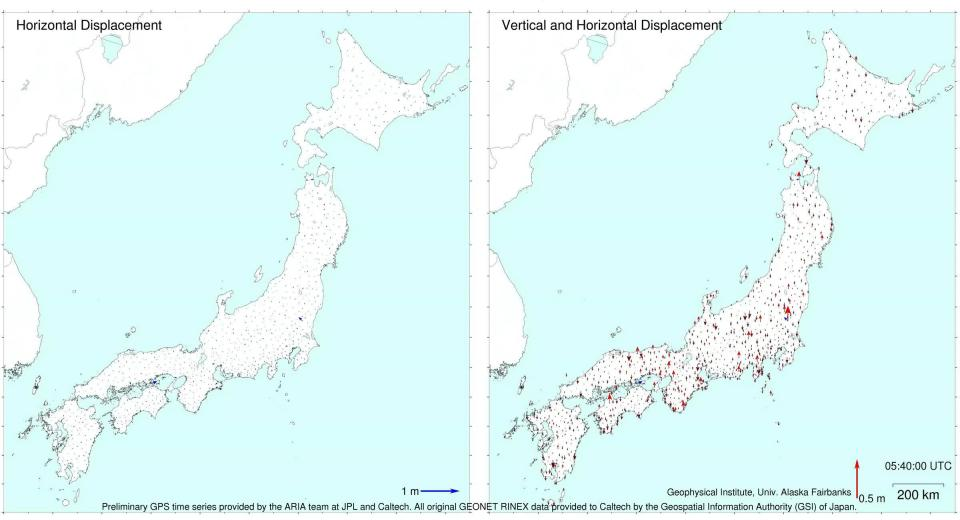
(d): Next steps: Strengthen real time **GDPS** network, automate models.

The 2011 Tohoku-Oki Tsunami



March 11, 2011: The GSI GEONET GPS Array

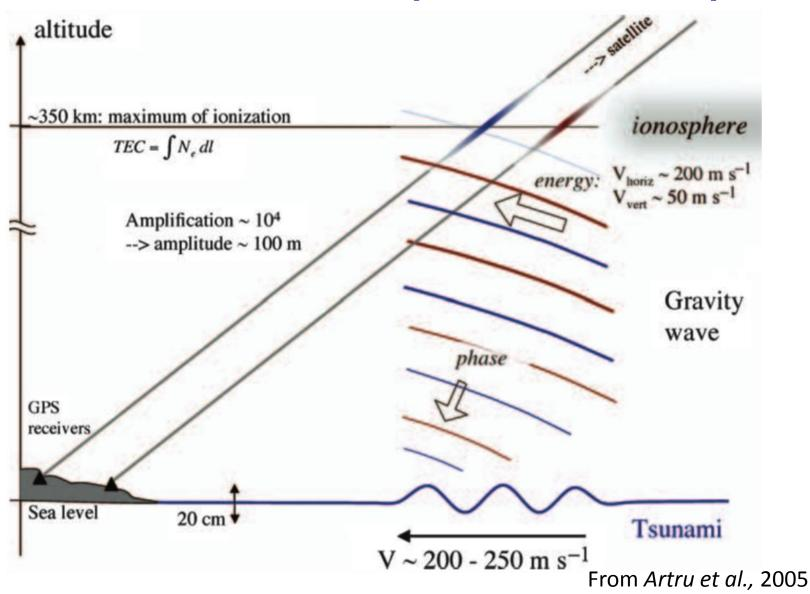
- Demonstrated Capability to Predict a Tsunami
- First use of GPS to Predict
- First Observe the Resulting Tsunami

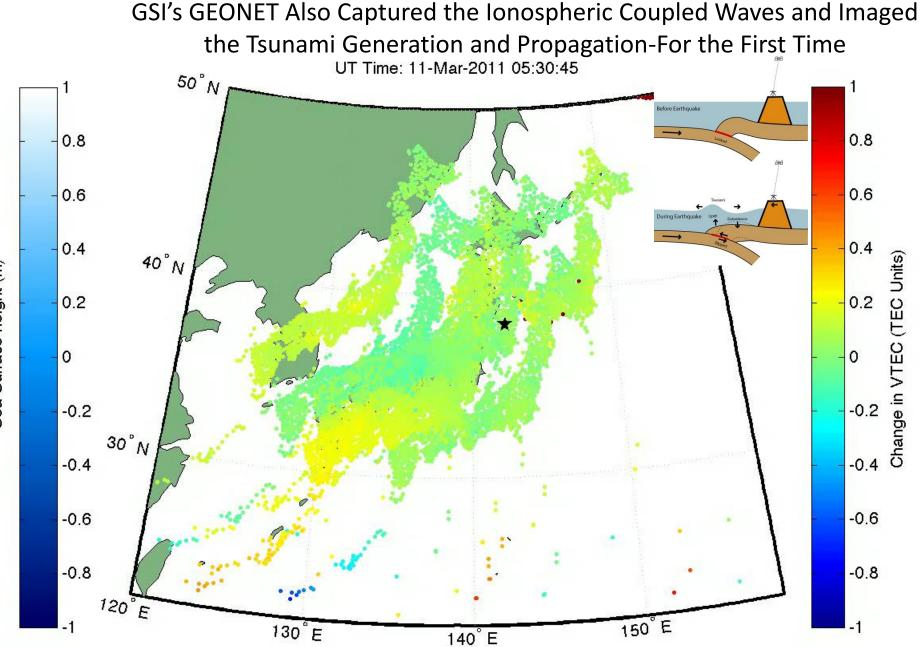


http://gps.alaska.edu/ronni/sendai2011.html: Ronni Grapenthin

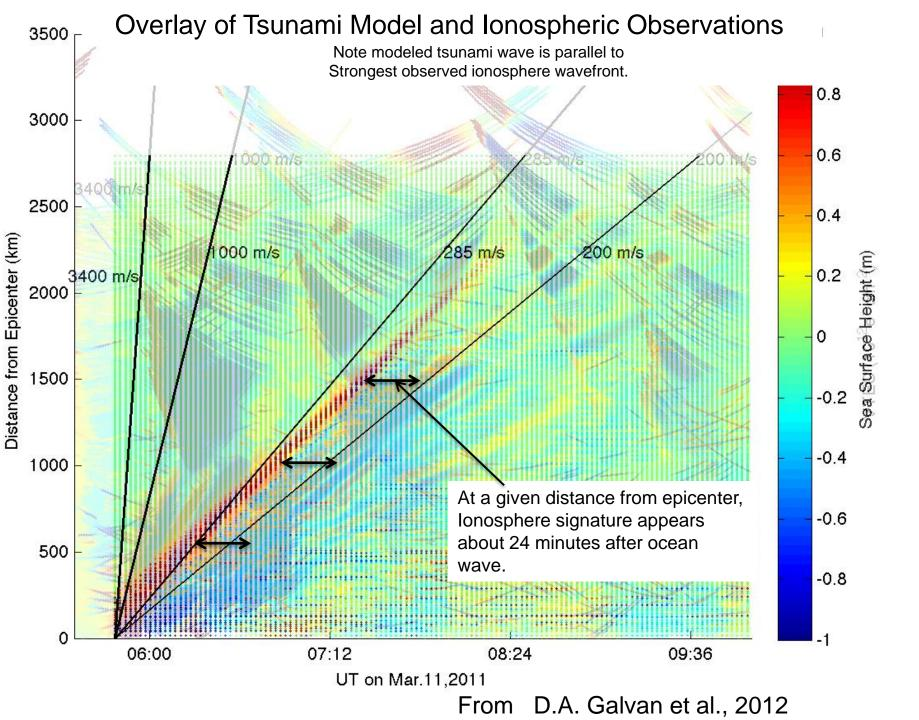
Global Navigation Satellite Systems (GNSS) Can Track Tsunamis Across the Indo-Pacific

The Tsunami Generated Displacement of the Ocean Surface Couples to the lonosphere






Ionospheric Response to Mw9.0 Tohoku Earthquake and Tsunami in Japan on March 11, 2011, A.Komjathy, D.A.Galvan, M.P. Hickey, P.Stephens, Mark Butala, and A.Mannucci, (http://visibleearth.nasa.gov/view.php?id=77377)



Global Navigation Satellite System (GNSS) Size Will Increase By More Than 400% In This Decade

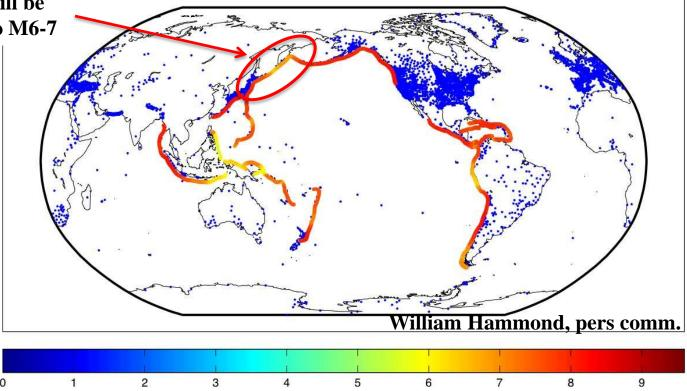
The Global Navigation Satellite System (GNSS) constellations will increase to over 110 satellites by 2020



Tsunami Prediction Capability of the Current Network

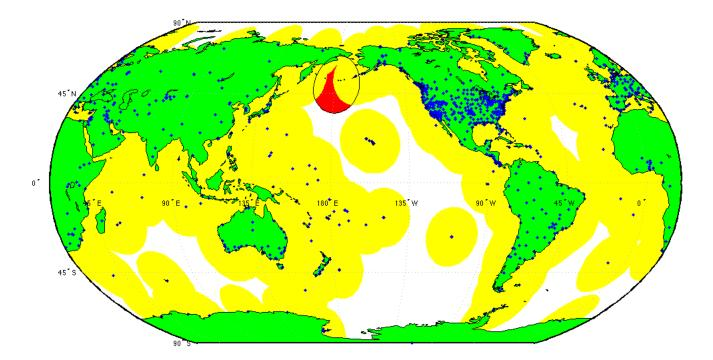
Simulating the ability to resolve a M9 Earthquake along the "Ring of Fire" using available GPS networks

M9 earthquake will be under-resolved into M6-7



Simulations indicate that the Kamchatka-Kuril region (as well as many other regions along the "ring of fire") is not equipped with sufficient density of GNSS receivers to enable GNSS-based resolution of large earthquakes

Tsunami Tracking Capability of Current Network



Prepared by A. Komjathy et al, JPL. Assumes > 10 degree elevation angle

> Red zone is the only circum-Pacific gap in coverage for mapping ionospheric dynamics. The coverage gaps in the central could be filled by strategicly positioned GNSS equipped mid-ocean DART buoys

The READI Working Group


- Real-Time Earthquake Analysis for Disaster mItigation network (READI): ~550 GPS stations
- Super set of GPS networks maintained by (sorted according to largest to smallest number of stations):

UNAVCO/PBO

USGS (Pasadena and Menlo Park)

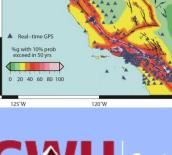
UC Berkeley

- Scripps Institution of Oceanography
- •California Department of Transportation













an NSF+USGS center

Central Washington University







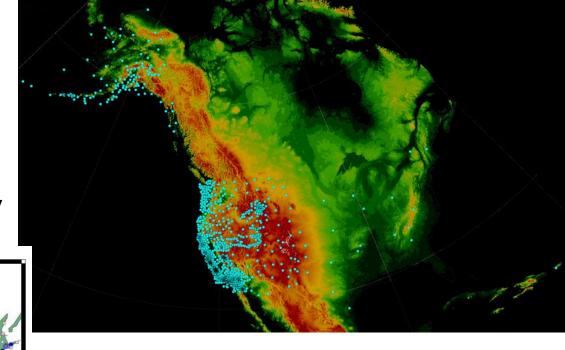
Over 3,000 Pacific Basin GNSS Stations

Earthscope Plate Boundary Observatory

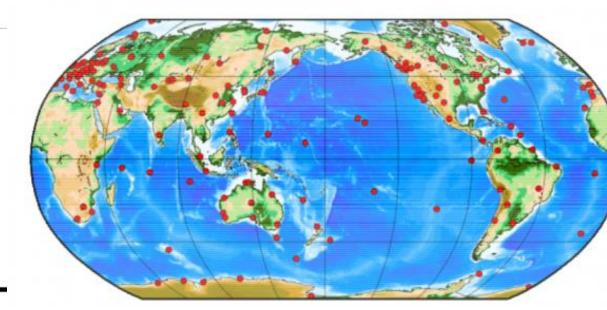
140°

GSI / GEONET

- TOPCON TOP700779A + GSI3
- TOPCON TOP700779A + GSI4
- TRIMBLE TRM23903.00 +GSI1
- TRIMBLE TRM23903.00 + GSI2
- TRIMBLE TRM23903.00 + GSI4
- LEICA LEIAT303 + GSI4



GGOS/IGS Real-TimeNetwork



130°

40

What's Needed to Move This Forward

- 1. Lead by example.
 - Continue demonstration/prototyping efforts by READI group and NOAA Pacific Tsunami Warning Center
 - Provide for open access to US real-time GNSS data
 - Evaluate existing US GNSS networks (i.e., the EarthScope PBO network) and how they might evolve to better support such a capability. Use simulations to study optimum network density, location and communications.
- 2. Engage the international community.
 - Use international organizations and fora, such as APEC and GGOS, as well as bilateral discussions to encourage the nations of the Indo-Pacific in the creation of an Indo-Pacific GNSS Disaster Early Warning Network:
 - \checkmark Through the sharing of real time GNSS data;
 - ✓ Analyzed by multiple regional analysis centers;
 - ✓ Under the scientific leadership of the Global Geodetic Observing System.