Civil GPS Service Interface Committee (CGSIC)

and the

U.S. Coast Guard Navigation Center



Sakhalin - Hokkaido - Honshu area



Korea Air Flt #007

Anchorage, Alaska to Seoul. Korea

01 Sept 1983



Civil Users Need A Means For:

Provider officials to disseminate system information (system status, health and modernization plans).

Worldwide user input/feedback (feedback on adequacy of signals for user needs, new applications).

Global industry participation.

Interference/outage reporting mechanism (process for interference detection and mitigation).

User advocacy (a means by which system users can be represented in all parts of the system planning and operation).



Assignment of Civil Interface Duties

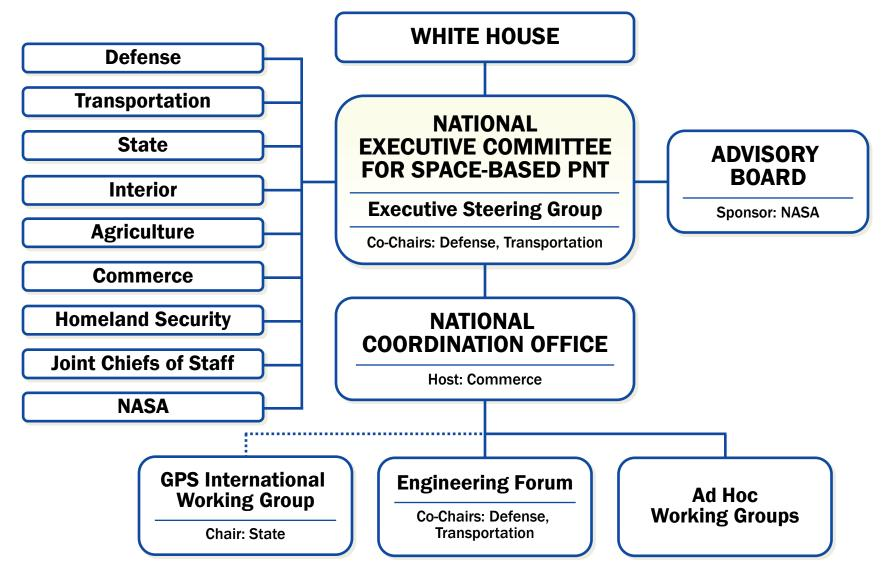
- 1986 When GPS became a dual-use (Military/Civil) system, DOD formed an MOU with DOT for GPS Civil Interface.
- DOT assigned operational interface to U.S. Coast Guard for dissemination of GPS operational information
- Civil GPS Service Interface Committee (CGSIC) was formed. This is now a DOT responsibility as liaison between world's civil GPS users and the U.S. GPS authorities

U.S. Department of Homeland Security United States Coast Guard

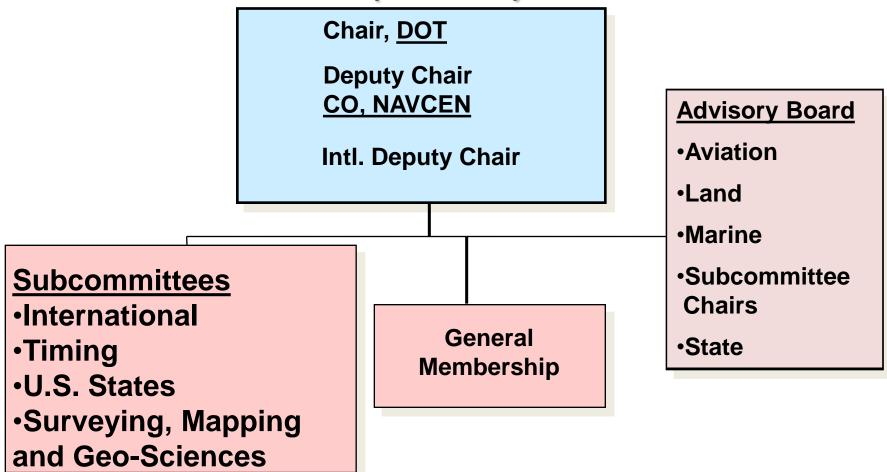


UNCLASSIFIED

U.S. Space-Based PNT Organization Structure



Civil GPS Service Interface Committee (CGSIC)



CGSIC is the World-Wide Forum Between Civil GPS Users and U.S. Government Service Providers

Civil GPS User Interface Committee (CGSIC)

Background

- 1989 DOT Takes Lead for Civil Users
- 1991 Civil GPS User Interface Committee (CGSIC):
 - Chair (DOT/Office of the Assistant Secretary for Research and Technology)
 - Deputy Chair (CO NAVCEN)
 - Executive Secretariat (NAVCEN Staff)
 - Liaison for World's Civil GPS Users

Operations

- CGSIC Provides:
 - Technical Information Exchange with Civil GPS Community
 - Identify Type of Information & Distribution Methods
 - Identify Issues for Resolution by U.S. GPS Authorities
 - Conduct GPS Information Studies on Civil User Needs
 - Advocate for civil use of GPS



CGSIC Plenary Session, Nashville Tennessee, September 2012

Stakeholders

Subcommittees

- Survey, Mapping & Geo-Sciences
- Timing
- U.S. States & Local Government
- International Information

Advisors

- Land
- Aviation
- Marine
- GPS Innovation Alliance



Homeland Security



Civil Liaison

DOT PNT Program Manager assigned PNT Lead for Civil GPS

Civilian liaison positions were established throughout the GPS program to safeguard civil interests:

- GPS Directorate Liaison
- Civil Liaison at U.S. Space Command
- U.S. Coast Guard Navigation Center Committee Deputy-Chair Executive Secretariat



NAVCEN Liaison With USAF GPSOC

- Provide for the civil interface to GPS Operations Center.
- Work closely with DOD staff to monitor GPS satellite operations and maintenance to safeguard civil interests.
- Coordinate issue resolution between the GPS user and the DOD service providers.
- Support civil users in resolving GPS outages by facilitating reports, coordinating findings, and disseminating results.
- Attend DOD Constellation Sustainment Assessment Team (CSAT) meetings to represent civil user input on GPS launch decisions.



Outreach

Annual meeting co-located with ION

Subcommittee Meetings:

•International Information Subcommittee (UK Chair) Annual European and Asia meetings

•Timing (BIPM Chair)

•Survey, Mapping and Geo-sciences (NGS Chair)

•States and Local Government (DOT/OST-R Chair) Two meetings annually in different cities around the country

Annual GPS Industry Partnership Day (LA AFB)

Conferences:

- •Institute of Navigation (ION) GNSS Conference
- •ION Joint Navigation Conference
- •European Navigation Conference
- Munich Satellite Navigation Conference



Civil GPS Representation

CGSIC provides for civil representation and advocates for civil use of GPS at government meetings:

- GPS Constellation Sustainment and Assessment Team (CSAT)
- GPS Interagency Forum for Operational Requirements (IFOR)
- Civil GPS Program Management Review (PMR)
- National PNT Engineering Forum (NPEF)
- DOS GPS International Working Group (GIWG)
- GPS Information Dissemination Coordination Team (IDCT)
- United Nations International Committee on GNSS (UN-ICG)
- DOT and DHS POS-Nav and Extended POS-Nav Committees
- GPS Joint Service Review
- Interface Control Working Group (ICWG)

U.S. Department of Homeland Security United States Coast Guard



UNCLASSIFIED

Information Flow

- Performance Standard and Interface Control Documents (ICD) provide technical information necessary to build equipment.
 - IS-GPS-200 Navstar GPS Space Segment/Navigation User Interfaces
 - IS-GPS-800 Navstar GPS Space Segment/User Segment L1C Interface
 - IS-GPS-705 Navstar GPS Space Segment/User Segment L5 Interface
 - ICD-GPS-060 GPS User Equipment (Phase III) Interface Control Document for the Precise Time and Interval (PTTI)
- ICD-GPS-240 details flow of operational information from 2SOPS to Triad.
- Triad operations centers disseminate information through a variety of web-sites and notification methods

UNCLASSIFIED



GPS CIVIL NOTIFICATION

- The TRIAD uses working relationships with partners to disseminate operational information
- NAVCEN has working relationships with
 - Japan DGPS Center
 - GLONASS Analysis Center
 - Korea DGPS Center
 - Canada: Nav Canada
 - Trinity House, UK
 - Australia Air Services
 - Et al
- Information is shared when it indicates effect to systems operated by other countries or areas of responsibility held by these U.S. Department of Horneland Security
 UNCLASSIFIED

United States Coast Guard



GPS Civil Performance

- The TRIAD uses DOD developed tools to predict GPS performance impacts due to planned changes to the satellite constellation status
- Enables prediction of Dilution of Precision (DOP); measure of GPS user accuracy.
- High DOP triggers a coordinated regional user notification
 - Notice to Mariners (NTM)
 - Notice to Airman (NOTAM)
 - CGSIC List Server Membership

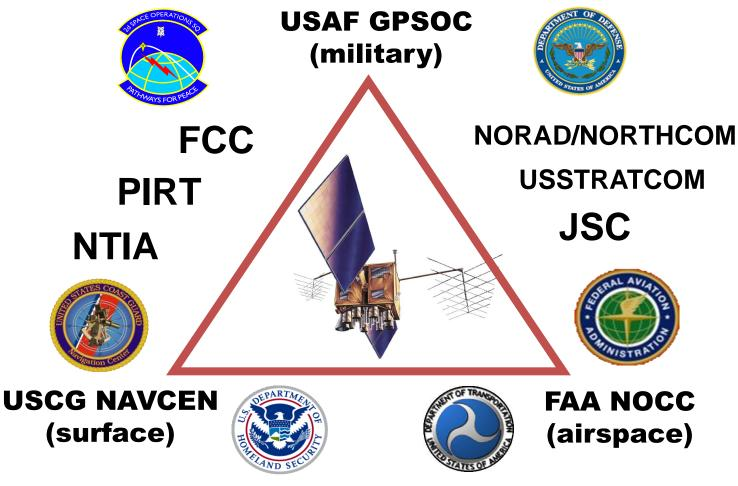
U.S. Department of Homeland Security **United States Coast Guard**



UNCLASSIFIED

The GPS Triad

Joint GPS User Support Service




Patriot Watch Customer Base/Users

Maritime Information Operations Center Responsibilities

<u>24/7 Operation:</u>

- Web based Information Services
- Navigation Information Service (NIS)
- GPS Civil Interface
- Long Range Identification and Tracking (LRIT)
- DGPS Monitor & Control.
- Nationwide Automatic Information System (AIS).



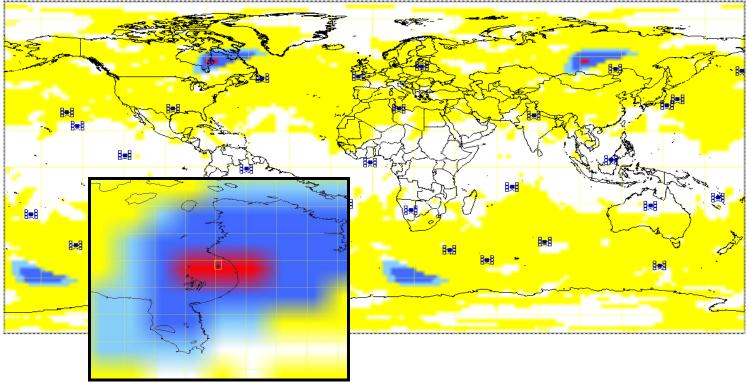




NAVCEN DAILY SYSTEMS BRIEF

GPS HDOP

Prediction 16 AUG 2010



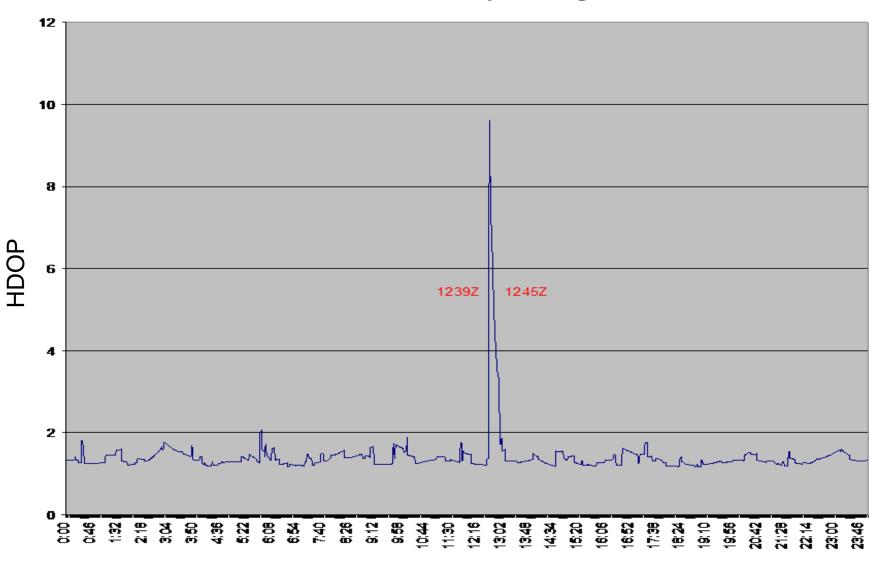
Contour Legend							
Metric: HDOP Max	Scenario: 16AUG10	Latitude Increment: 02° 00'	> 12.0 0.0 - 2.0				
Production Date: 08/15/2010 20:44:44	Route: World - 4 channels	Longitude Increment: 002° 00'	9.0 - 12.0				
Almanac File: 227.AL3	Start Time: 16 Aug 2010 00:00:00Z	Number of Channels: 4	6.0 - 9.0				
SOF File: 2010_225_214929_v02	End Time: 16 Aug 2010 23:59:00Z	Mask Angle: 5°	4.0 - 6.0				
PSF File: N/A	Altitude: 0 ft HAE	Signal Modulation: BPSK	2.0 - 4.0				
PRN: 25 Outage: 28 May 2010 03:00:00 to Until Further Notice							

PRN: 25 Outage: 28 May 2010 03:00:00 to Until Furthe UNCLASSIFIED

UNCLASSIFIED

UNCLASSIFIED

HDOP Hudson Bay 16Aug2010



UNCLASSIFIED

RAA2012-002: Boston Light Buoy, GPS Outage GPS Performance Analysis 0000z - 2359z, 09 Jan 12

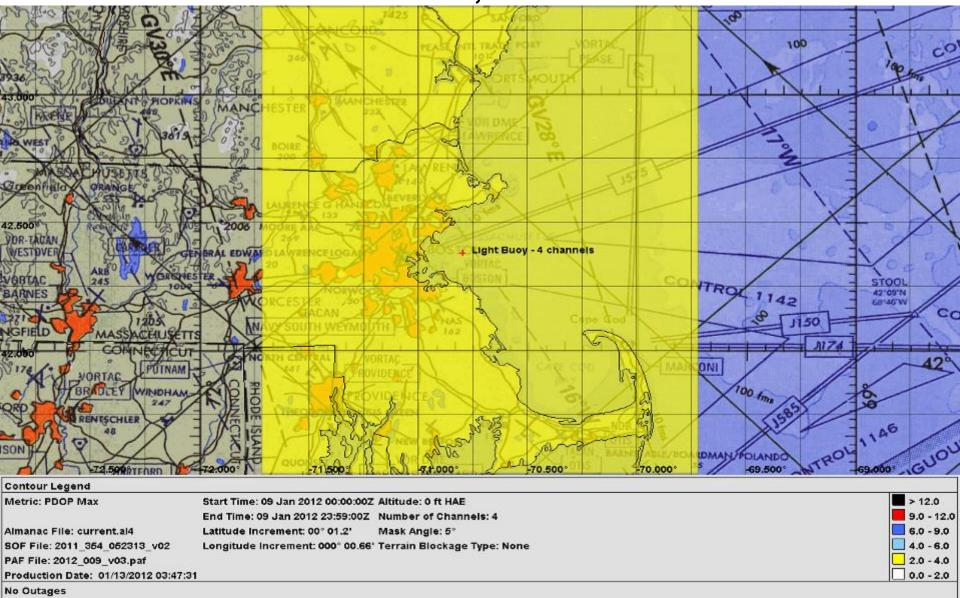
Analysis Overview / Assumptions

- Location of Incident:
 - Boston Light Buoy
- Coordinates:
 - Location N 42.2282° W 070.4171°
- Date of Incident:
 - 2000z, 09 Jan 12
- Number of Incidents:
 1
- Mask Angle:
 - Visibility Charts 0°
 - Contour and Spike Charts 5°
- Caveats:
 - None

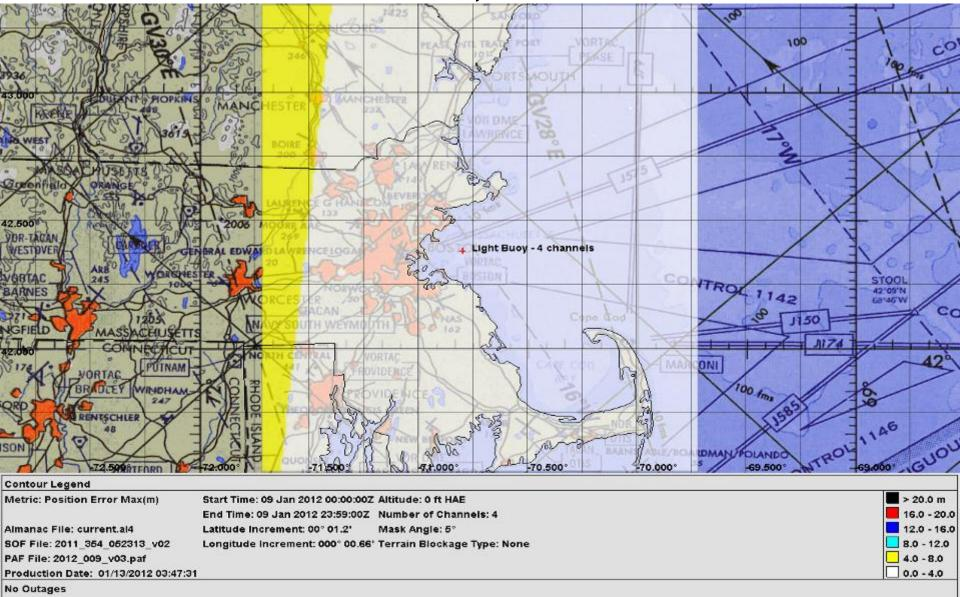
Summary of Findings

- GPS Performance:
 - Best-4 PDOP at 2000z, 09 Jan 12 in AOI was less than 3
 - Best-4 Position Error at 2000z, 09 Jan 12 in AOI was less than 3 meters
 - All In View PDOP at 2000z, 09 Jan 12 in AOI was less than 2
 - All In View Position Error at 2000z, 09 Jan 12 in AOI was less than 2 meters
- Satellite Outages:
 - No outages
- Solar and Geophysical Weather:
 - Energetic Events: Nothing significant
 - Proton Events: Nothing significant
 - Space Environment Analysis: Nothing significant
 - X-Ray Flux: Nothing significant
- EMI/RFI
 - No EMI/RFI events were observed at or near the locations in question.
- Other Analysis/Findings:
 - No other factors were found indicating a possible cause for loss or degradation of the GPS signal over the requested area.

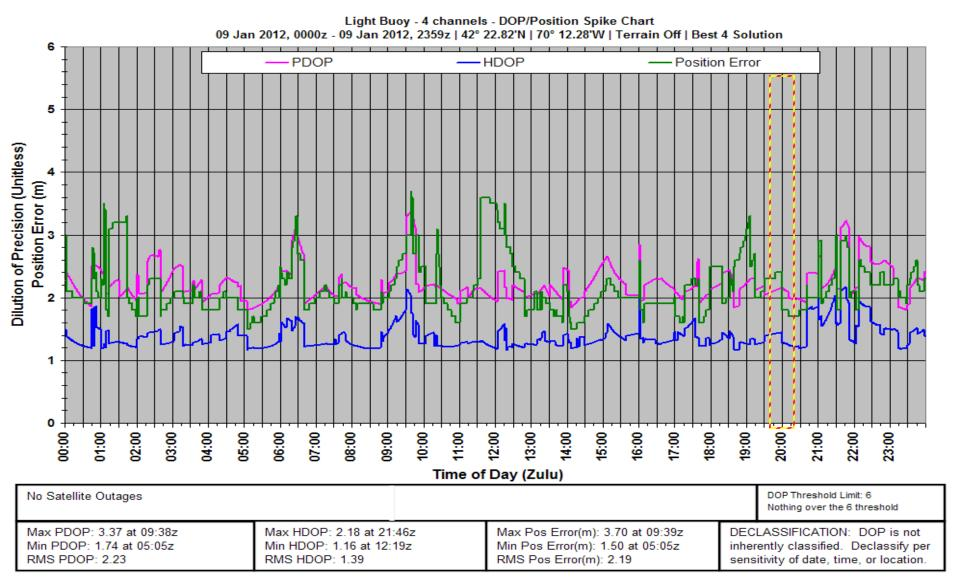
PDOP Max | Best 4 | Boston Light Buoy 0000z-2359z, 09 Jan 2012



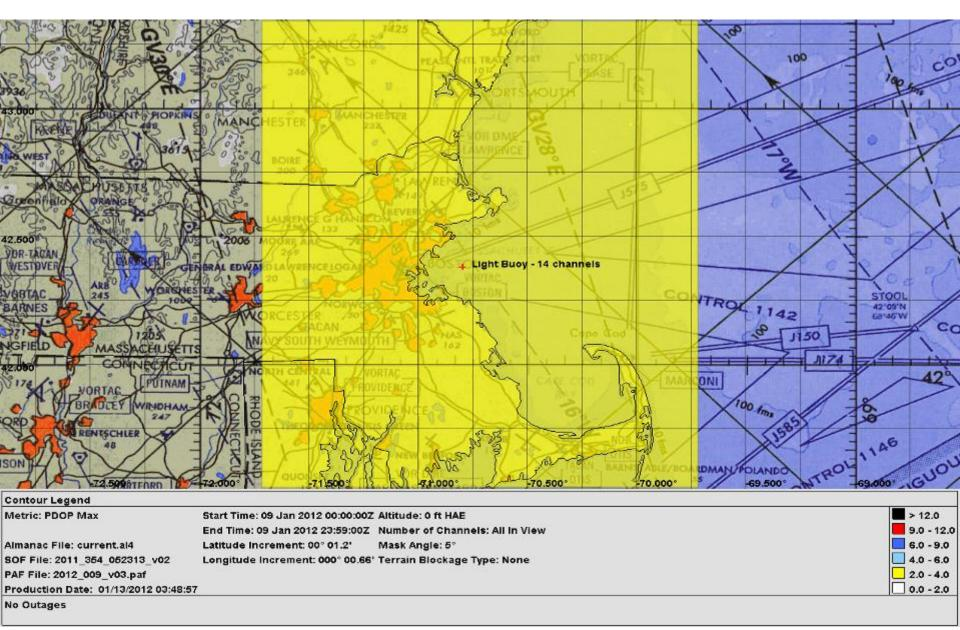
Position Error Max (m) | Best 4 | Boston Light Buoy 0000z-2359z, 09 Jan 2012



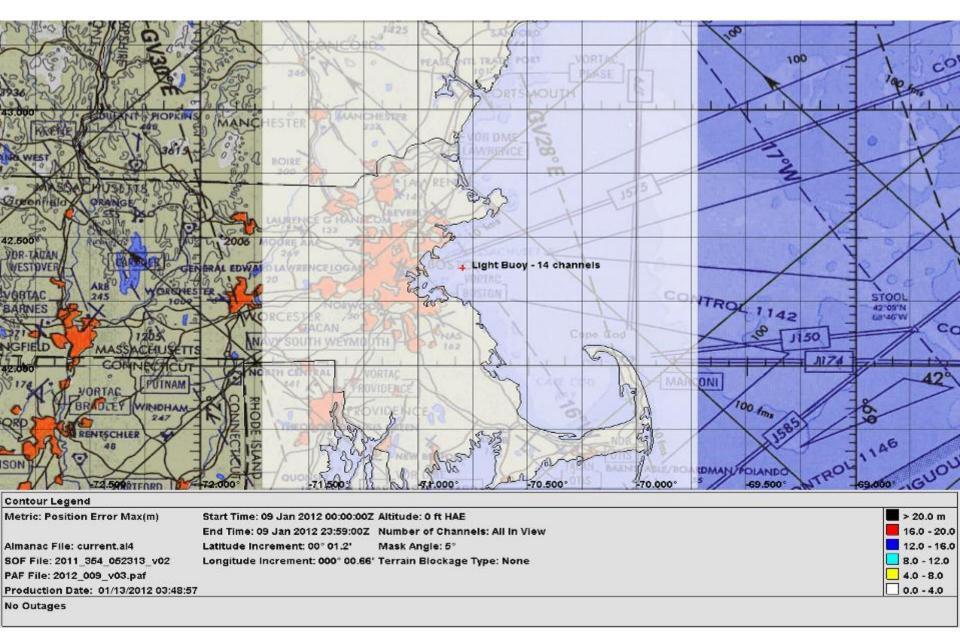
PDOP/HDOP/Position Error Chart | Best-4 | Boston Light Buoy 0000z-2359z, 09 Jan 2012



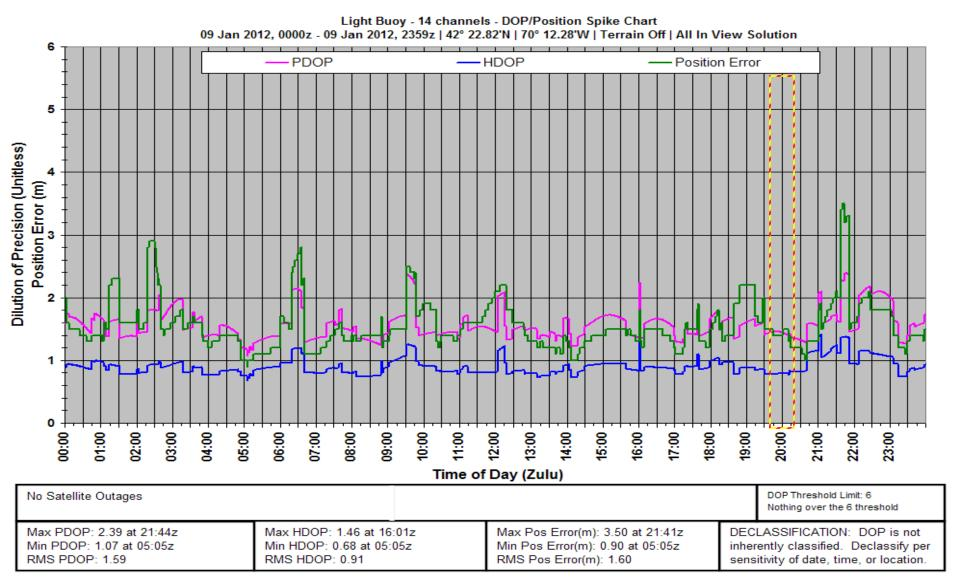
PDOP Max | All In View | Boston Light Buoy 0000z-2359z, 09 Jan 2012



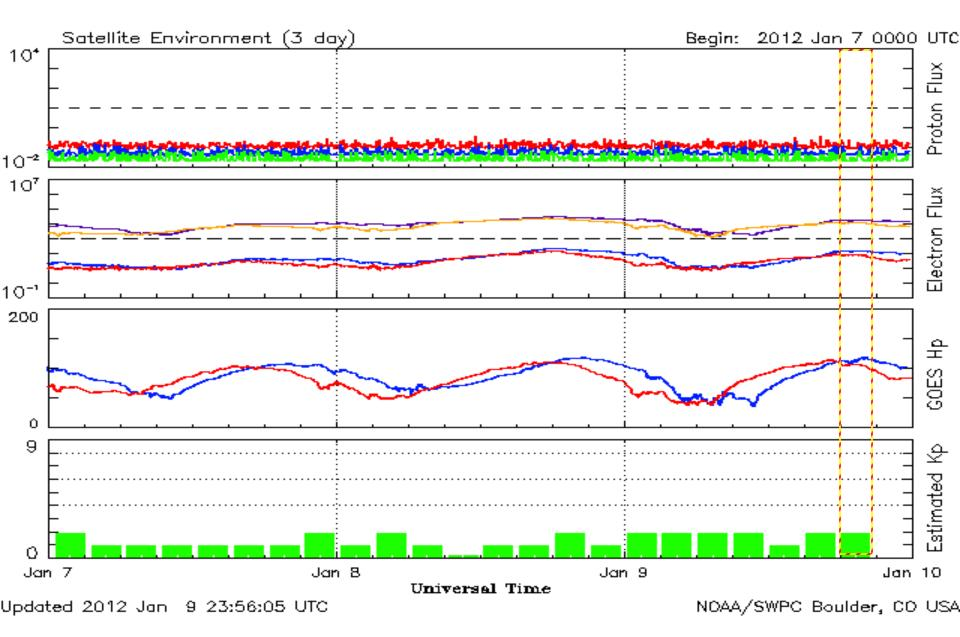
Position Error Max (m) | All In View | Boston Light Buoy 0000z-2359z, 09 Jan 2012



PDOP/HDOP/Position Error Chart | All In View | Boston Light Buoy 0000z-2359z, 09 Jan 2012

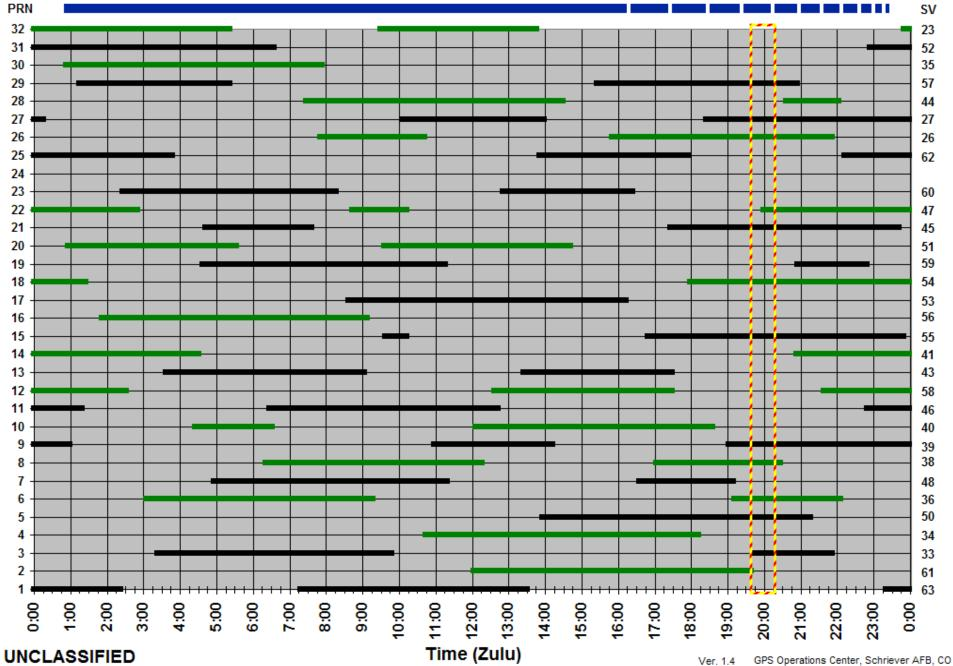


Space Environment Analysis 09 Jan 2012





Light Buoy - 14 channels - GPS SVNs in View 09-Jan-2012 | Mask Angle: 0° | N 42.38 W 070.80 | 0 ft MSL





NAVIGATION CENTER

The Navigation Center of Excellence

U.S. Department of Homeland Security



Home Consolidated Nav Info C	DGPS Advisories	GPS Advisories / NANUs	GPS Testing Notices	LNMs	Almanacs	Nav Rules	AIS	Contact Us	Search

GPS

GPS General Information

- GPS Status and Outage Information
- GPS Ops Advisories
- GPS Ops Advisory Tutorial
- NANUs & NANU Information
- GPS Service Interruptions
- GPS Almanac Information
- Precise Ephemeris Info
- Subscribe to List Serve Msgs
- Space Weather Information
- Selective Availability
- Report a GPS Problem
- Frequently Asked Questions
- GPS Acronyms and Abbreviations
- Augmentation Systems
- Reference Information
- GPS Modernization

Primary Mission Areas:

- Global Positioning System
- Differential GPS
- Nationwide DGPS
- LORAN C
- Inland River Vessel Movement Center
- Long Range Identification and Tracking
- Civil GPS Service Interface Committee
- Automatic Identification System
- Nationwide AIS (NAIS)

GENERAL INFORMATION ON GPS

The Global Positioning System (GPS) was designed as a dual-use system with the primary purpose of enhancing the effectiveness of U.S. and allied military forces. GPS is rapidly becoming an integral component of the emerging Global Information Infrastructure, with applications ranging from mapping and surveying to international air traffic management and global change research. The growing demand from military, civil, commercial, and scientific users has generated a U.S. commercial GPS equipment and service industry that leads the world. Augmentations to enhance basic GPS services could further expand these civil and commercial markets.

GPS is managed by the National Space-Based Positioning, Navigation, and Timing (PNT) Executive Committee, supported by the PNT Executive Secretariat (http://www.pnt.gov). The PNT manages GPS and U.S. Government augmentations to GPS, consistent with national policy, to support and enhance U.S. economic competitiveness and productivity while protecting national security and foreign policy interests.

The basic GPS is defined as the constellation of satellites, the navigation payloads which produce the GPS signals, ground stations, data links, and associated command and control facilities which are operated and maintained by the Department of Defense; the Standard Positioning Service (SPS) as the civil and commercial service provided by the basic GPS; and augmentations as those systems based on the GPS that provide real-time accuracy greater than the SPS. GPS permits land, sea, and airborne users to determine their three dimensional position, velocity, and time, 24 hours a day in all weather, anywhere in the world.

From our site, you may view or download current and archived GPS satellite information such as status messages, precise ephemeris data, and almanacs.

Specific, operational GPS information may be obtained from the links below or from the links on blue navigation bar at the left.

Subscribe to the GPS Status Message and/or the NANU List Serve

GPS Performance Reports (clicking on this link will open a new browser window showing the U.S. Air Force GPS Operations Center website)

GPS Status Messages

- Latest GPS Status Message
- GPS Status Message Archives

Papart CBS Broblems

www.navcen.uscg.gov