Nationwide DGPS (NDGPS)

Project Status

June 13, 2012







Agenda

- Coast Guard Navigation Center (NAVCEN)
- DOT Nationwide DGPS Coverage





NAVCEN Mission Statement

NAVCEN provides maritime navigation and information services that enhance the safety, security, and efficiency of U.S. waterways.

These services include:

- providing nationwide GPS augmentation signals,
- tracking vessel movements for enhanced situational awareness,
- publishing maritime advisories and related navigation information,
- managing the Coast Guard's electronic chart portfolio,
- receiving and coordinating investigation of GPS outage reports.





Maritime Information Operations Center

24/7 Operation of the following:

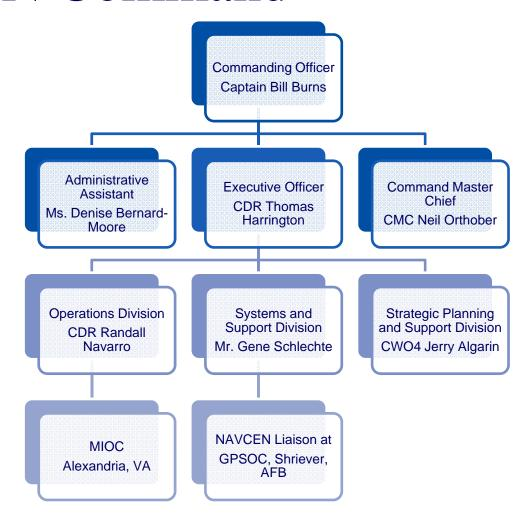
- Web based Information Services
- Navigation Information Service
- GPS Civil Interface
- DGPS Monitor & Control
- Inland River Vessel Movement Center
- Nationwide Automatic Information System







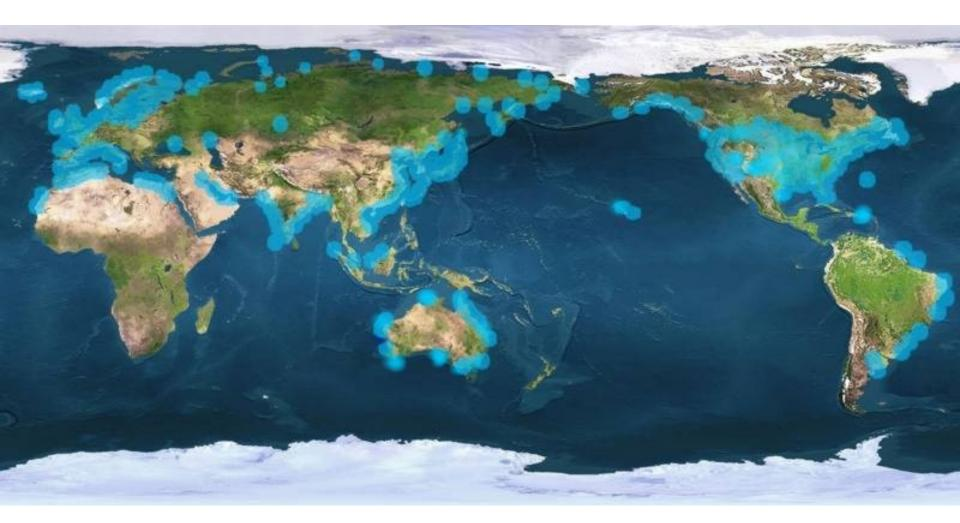
NAVCEN Command





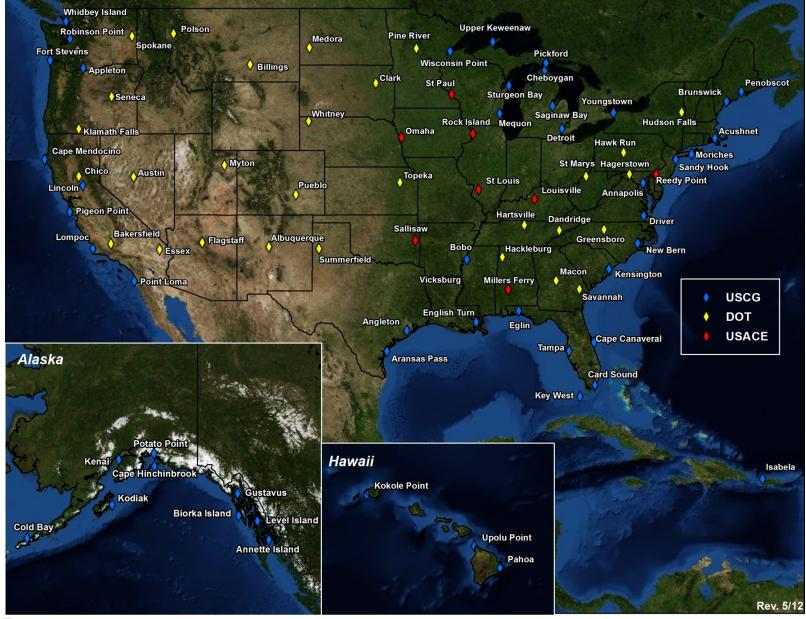


World DGPS Coverage



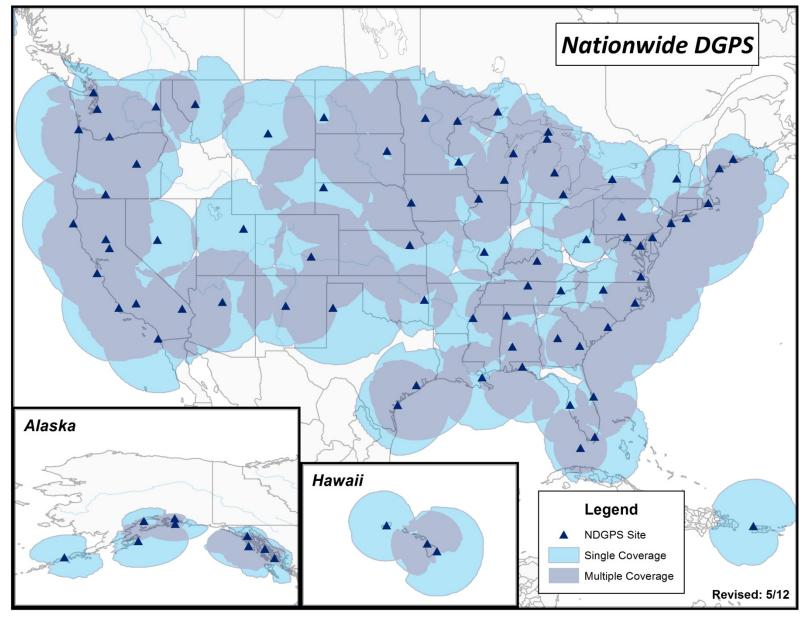






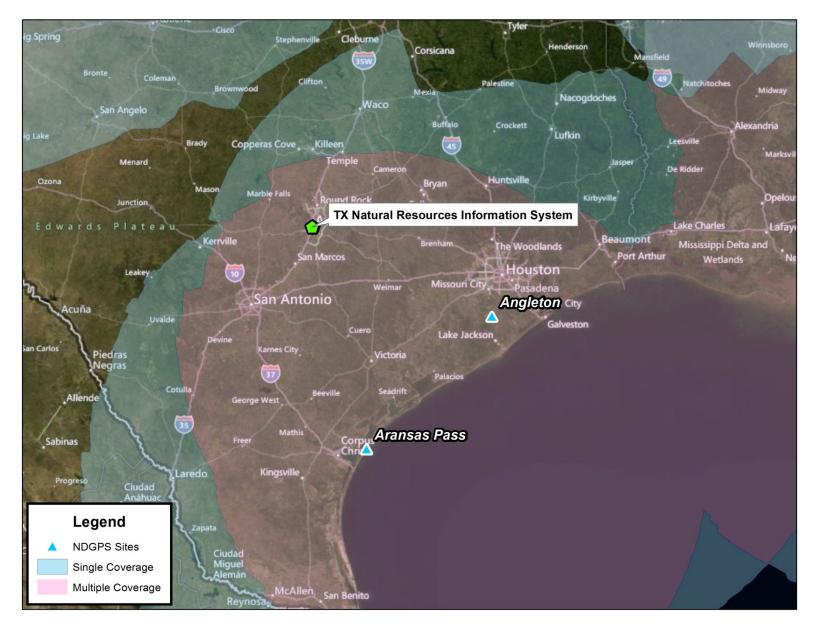






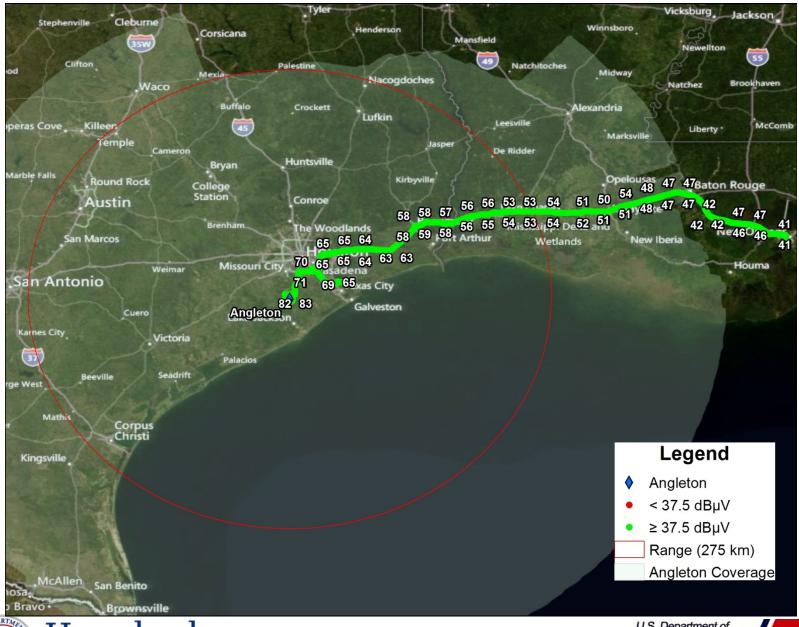














U.S. Department of Homeland Security
United States
Coast Guard

NAVCEN Website

www.navcen.uscg.gov







DGPS Outage







Contact Information

LT Hermie Mendoza

Hermie.P.Mendoza@uscg.mil Hermie.P.Mendoza@uscg.dhs.gov Office: (703) 313-5866







Homeland Security