Nationwide DGPS Project Status







NAVCEN Mission Statement

NAVCEN provides maritime navigation and information services that enhance the safety, security, and efficiency of U.S. waterways.

These services include:

- providing nationwide GPS augmentation signals
- tracking vessel movements for enhanced situational awareness
- publishing maritime advisories and related navigation information
- managing the Coast Guard's electronic chart portfolio
- receiving and coordinating investigation of GPS outage reports





Maritime Information Operations Center

24/7 Operation of the following:

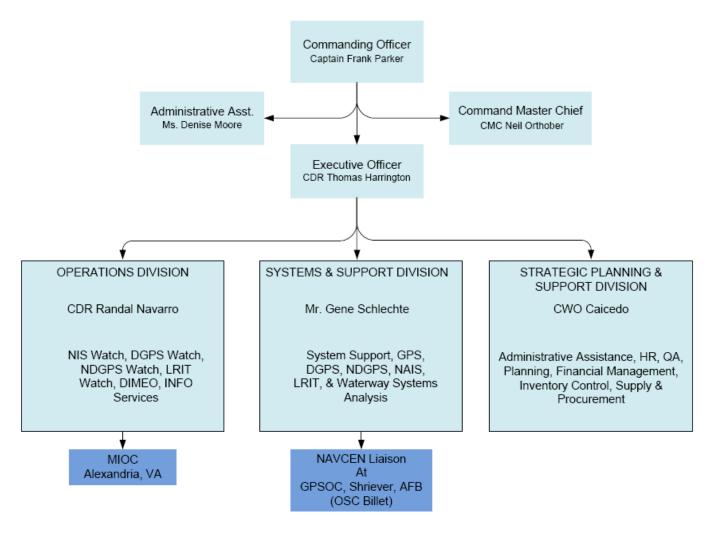
- •Web based Information Services.
- •Navigation Information Service.
- •GPS Civil Interface.
- •DGPS Monitor & Control.
- •Inland River Vessel Movement Center.
- •Nationwide Automatic Information System.







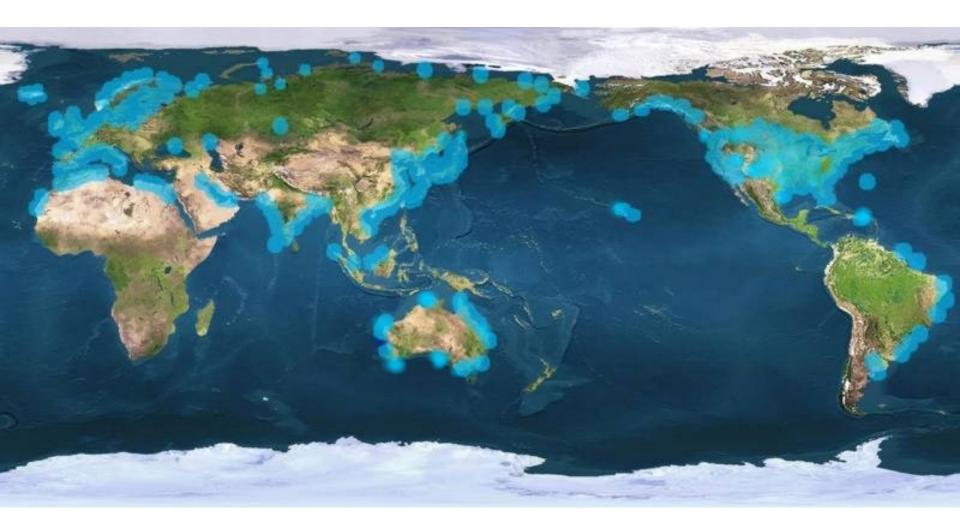
COMMAND OVERVIEW







Worldwide DGPS Coverage

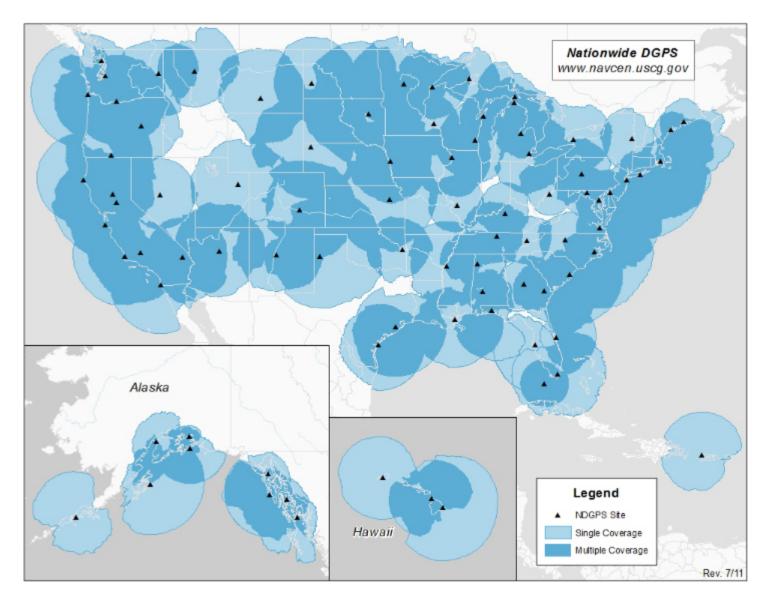






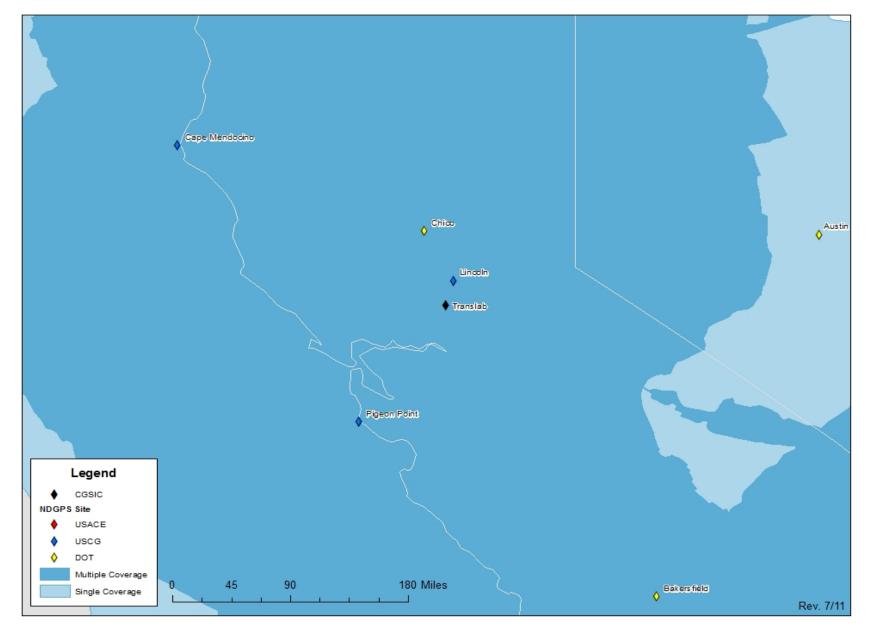














Nationwide DGPS

Coverage Planning & Verification







DOT DGPS Project Status Report





Prepping a Site

- Finding Candidate Property
- Conduct A Site Assessment
- Completion Of An Environmental Site Assessment (FONSI)
- Completion Of A Real Property Survey
- Completion Of The Installation Design Plan





Nationwide Single Coverage Goal

Initial Operational Capability (IOC) goal is 99% of continental United States with single coverage.

Currently, 6 sites are still needed to achieve IOC.

All advance preparation work has been finished or in progress for the remaining 6 sites.

•Bliss, ID (New Build)

•Tucson, AZ (New Build)

Carlsbad, NM (New Build)

Sage Junction, ID (New Build)

Marshall, TX (New Build)

Patten, ME (New Build)



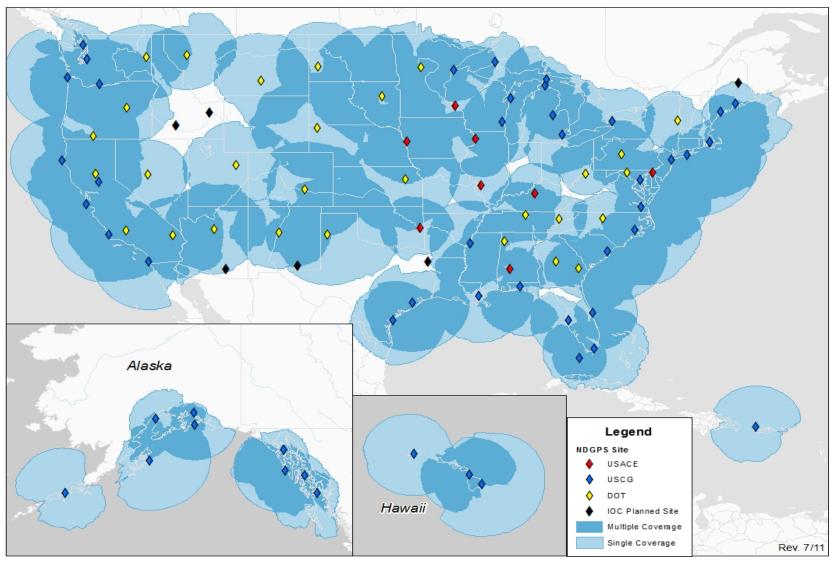


NDGPS Construction Status

FUNDED SITE PREPS.							FUNDS REQ.	
Site Name	Property Located	Site Assessment	Real Property Survey	Environmental Investigation	Installation Design Plan	Property Use Agreement	Estimated Construction cost in FY 11	Lease Dates, Timelines and Cost
Tucson, AZ	Complete	Complete	Complete	Complete	Awaiting Bore Samples and Eng Approval	Complete	\$747,500.00	Bore Samples to be taken just before build.
Carlsbad, NM	Complete	Complete	Complete	Complete	Complete	Complete	\$747,500.00	
Marshall, TX	Complete	Complete	Complete	Complete	Completed	RP Instrument pending w/DOI FWS	\$747,500.00	Updated drawings complete and being reviewed at CG level.
Bliss, ID	Complete	Complete	Complete	Complete	Complete	Complete	\$747,500.00	
Sage Junction, ID	Complete	Complete	Complete	Complete	Complete	Complete	\$747,500.00	Lease expires 31 Dec 2031
Patten, ME	Complete	Complete	Complete	Complete	Complete	Complete	\$747,500.00	



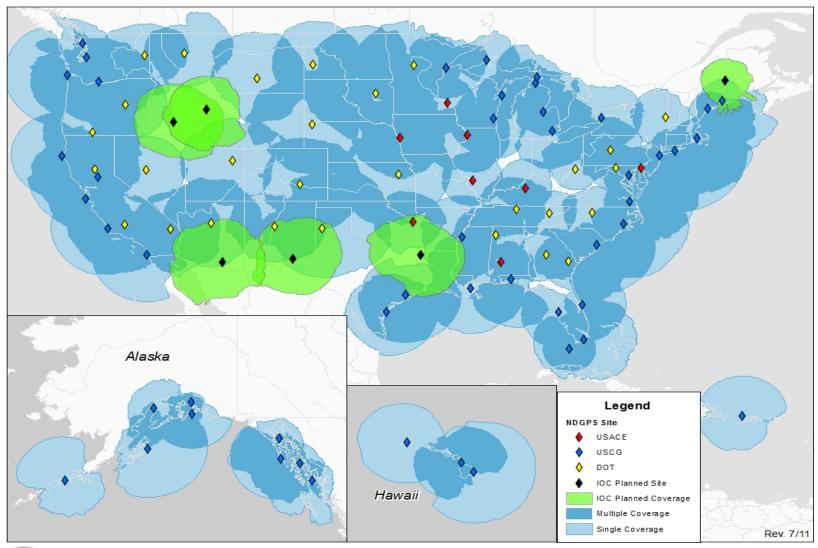
IOC as of 8/1/2011







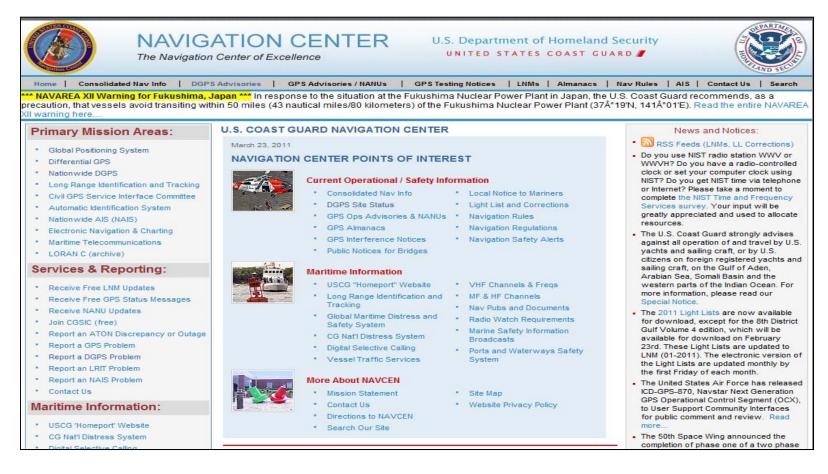
IOC UPON COMPLETION







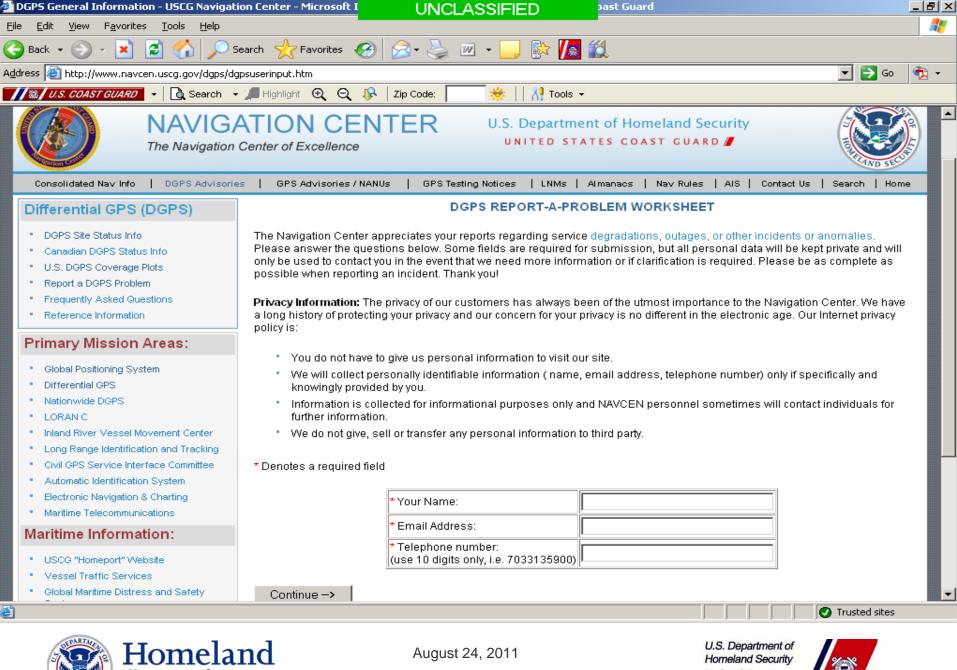
www.navcen.uscg.gov



The primary means of information dissemination used by the NIS is the NAVCEN Website. It is the focal point of all NAVCEN data regarding GPS, DGPS, NAV Rules, NAIS, LRIT, and much more.



U.S. Department of
Homeland Security
United States
Coast Guard









CWO Greg Sandness

Gregory.a.sandness@uscg.mil 703-313-5822

