

Civil GPS Service
Interface Committee
(CGSIC)

State and Local Government Subcommittee

Rick Hamilton
CGSIC Executive Secretariat
Sacramento, CA
August 24th, 2011











## Outline

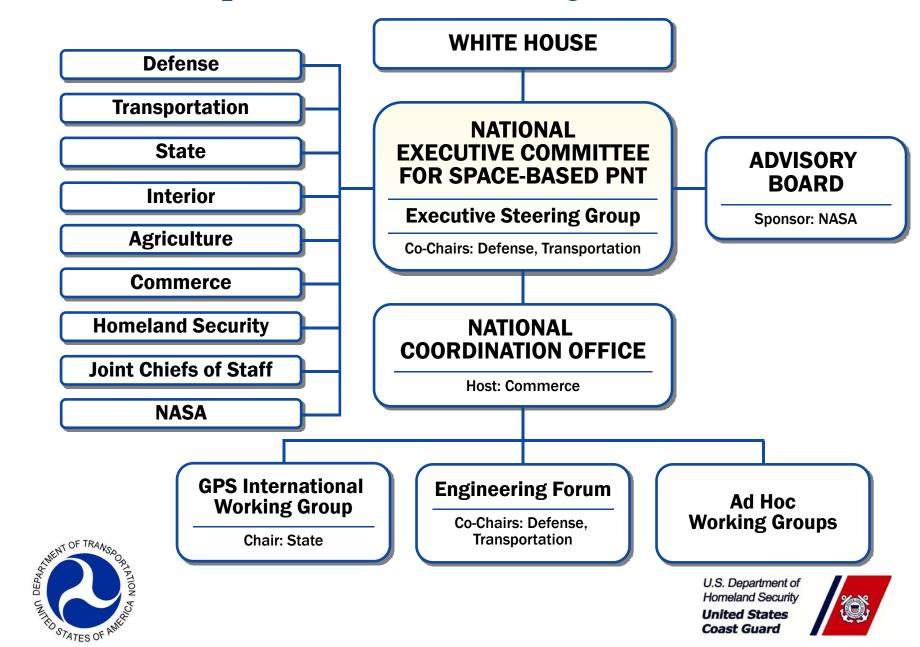
- Space-Based PNT Management Structure
- Civil GPS Service Interface Committee
- Relationship with the GPS Operations Center (GOC)
- Navigation Information Service







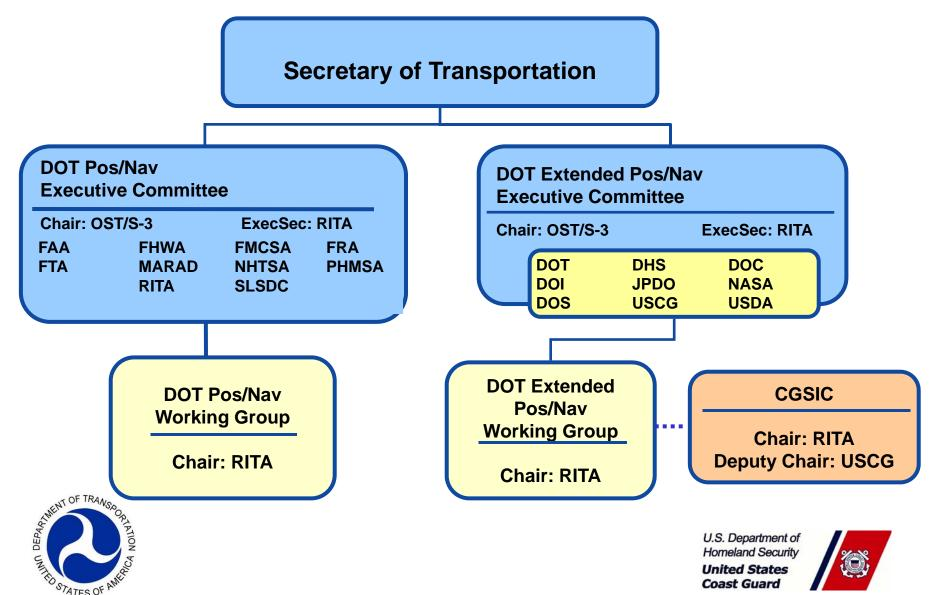
## National Space-Based PNT Organization Structure





STATES OF AME

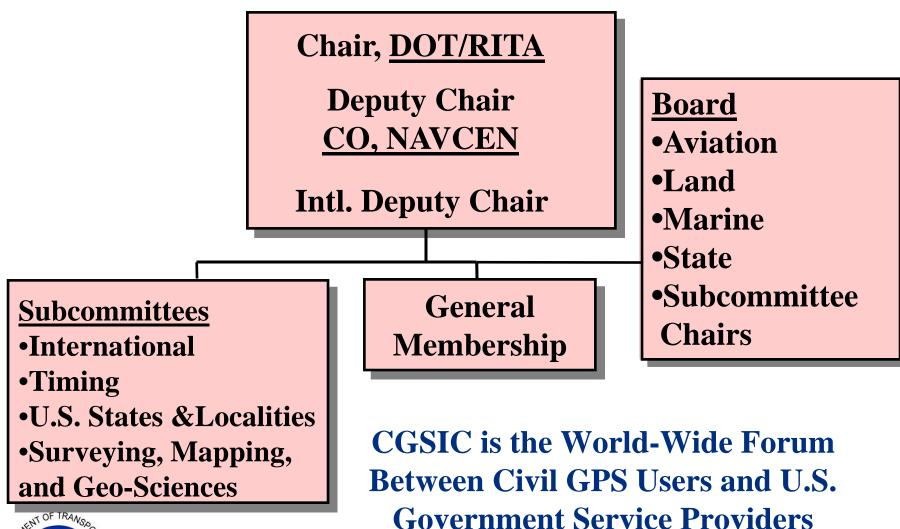
### Civil PNT Coordination







### Civil GPS Service Interface Committee









### Civil GPS Service Interface Committee

Over 1000 Members: U.S. Federal, State, Public, Non-U.S., Industry, Universities, 59 Nations

Meets once a year in plenary session and once in an international session

#### Subcommittees:

- International
- Timing
- U.S. States and Localities
- Surveying, Mapping, and Geo-Sciences







### Civil GPS Service Interface Committee

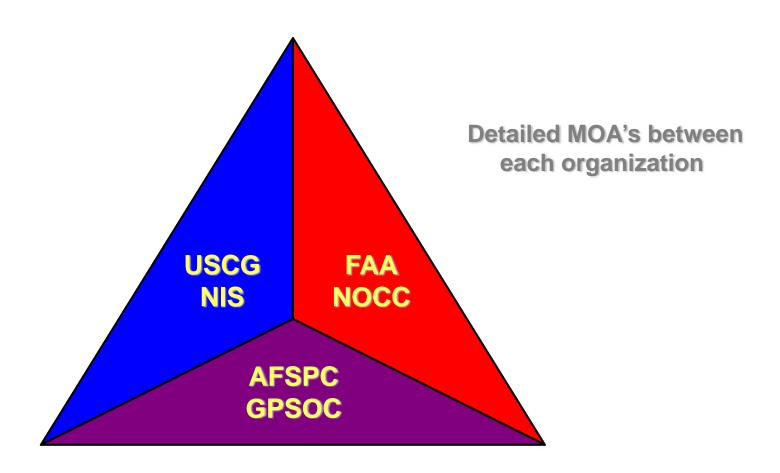
- Represent civil interests in GPS management and operations decisions
- Collect civil user requirements for GPS
- Collect information from users of GPS
- Support U.S. Space-Based PNT Policy







## Joint GPS User Support Service









### NAVCEN Liaison to GPSOC

- Work with DOD to safeguard civil interests in GPS satellite ops and maintenance.
- Provide civil liaison to the GPS Operations Center
- Coordinate issue resolution between GPS user and service provider
- Support civil users in resolving outages by facilitating outage reports, coordinating resolution and findings, and disseminating results







## Navigation Information Service

- 24 Hour P.O.C.
- Disseminate Information on GPS, DGPS, Maritime Safety,
   Maritime Communications, & Local Notice to Mariners
- Operational Advisory Broadcast Service
- Maintain Library of Radio-navigation Publications, Handbooks, Materials
- 600,000 Inquiries Per Month Via Internet, E-Mail/List Server, Phone, and Mail
- Collection Point for GPS Outage Reporting







# U.S. States & Local Government Subcommittee Charter

To <u>provide an open forum</u> for civil user information exchange concerning the use of GPS by state and local governments within the U.S. recommending appropriate action on those issues which concern their user needs.

To <u>identify the common needs</u> of state and local governments for GPS information, respond to such requests and concerns submitted by this user community, and forward issues to the full CGSIC.

<u>Identify information requirements</u> and <u>methods to distribute this</u> <u>information</u> to state and local government users of GPS,







## Charter (continued)

To maintain a <u>list of active points of contact</u> in state and local governments which support CGSIC activities.

To <u>conduct</u> state and local government GPS <u>information studies</u> on civil user needs.







## **NAVCEN Contact Information**

### **Navigation Information Service**

### http://www.navcen.uscg.gov

http://www.navcenter.org/ (mirror site)

E-mail: nisws@navcen.uscg.mil

Phone: +1 703 313 5900

Fax: +1 703 313 5920

#### Civil GPS Service Interface Committee Secretariat

E-mail: rick.hamilton@uscg.mil







### FHWA Contact Information

Tuner-Fairbank Highway Research Center

### http://www.tfhrc. gov

Rudy Persaud

E-mail: rudy.persaud@fhwa.dot.gov

Phone: +1 202 493 3391

Fax: +1 202 493 3419

Chair, State and Local Government Subcommittee of the Civil GPS Service Interface Committee





# Questions?





