## Applications of GPS in Meteorology


Professor Steven Businger University of Hawaii businger@hawaii.edu



CGSIC Regional Meeting Honolulu, Hawaii, June 23 – 24, 2009

## OUTLINE

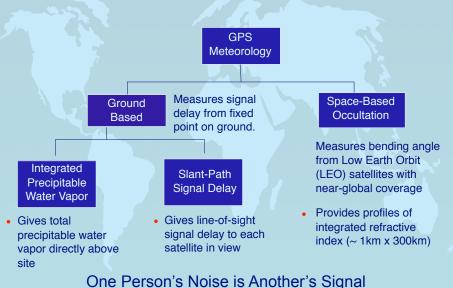
- Brief Review of GPS Meteorology
- Space-Based GPS Meteorology (COSMIC)
  - Atmospheric profiles
- Earth-Based GPS Meteorology
  - Integrated
    Precipitable Water
    Vapor (IPV)



One Person's Noise is Another's Signal

- GPS signals are slowed and refracted as they pass through the Earth's atmosphere.
- Measurement of the bending angle produced by atmospheric refraction provides the observable that is the basis of space-based GPS meteorology.
- Resolving the delay of GPS signals by the atmosphere using the most accurate geodetic receivers provides the observable that is the basis for ground-based GPS meteorology.
- Water vapor's permanent dipole moment provides a unique delay in the GPS signal that can be isolated.

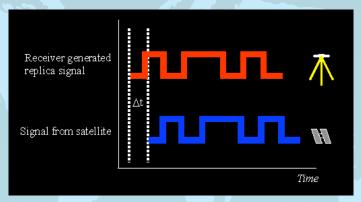




#### GPS Observables

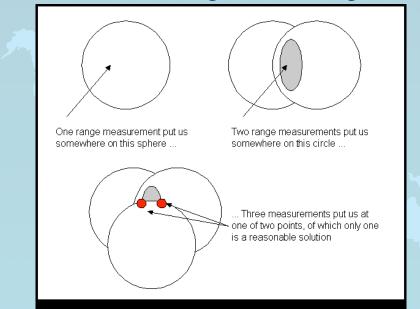
- PSEUDO-RANGE
  - Based on signal travel time from satellite to receiver
  - Accuracy: meters
- CARRIER PHASE
  - Compares phases from incoming signals
  - Accuracy: millimeters to centimeters

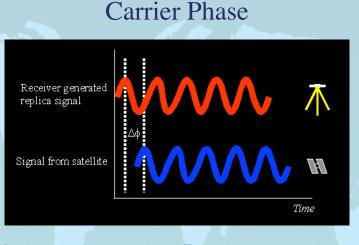
## PseudoRange



- Δt\*c = R (range from satellite)
- Low resolution measurement (1-10s of m)
- Unknown receiver (and satellite) clock offset

## Pseudorange Positioning






- $\Delta \Phi$  gives high-resolution differential range (sub-mm)
- Unknown number of total integer phase cycles must be estimated

#### GPS Positioning Environmental Error Sources

- Ionospheric Delay
  - Mitigated by dual-frequencies
- Multipath
  - Mitigated by choke-ring antenna
- Solar activity
  - Mitigated by higher power signal/signal-tracking
- Troposphere
  - Basis for GPS meteorology

## The COSMIC System

Constellation Observing System for Meteorology Ionosphere and Climate





Six Low-Earth Orbit (LEO) micro satellites were launched on one rocket on 15 April 2006.

## **COSMIC** System

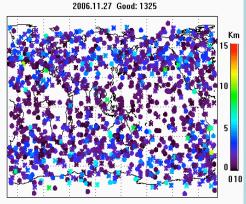
- Three instruments: GPS receiver, TIP (tiny ionospheric photometer), Tri-band beacon
- Global observations of
  - Refractivity
  - Pressure, Temperature, Humidity
  - Ionospheric Electron Density
  - Ionospheric Scintillation
- Operational GPS limb sounding with global coverage in near-real time





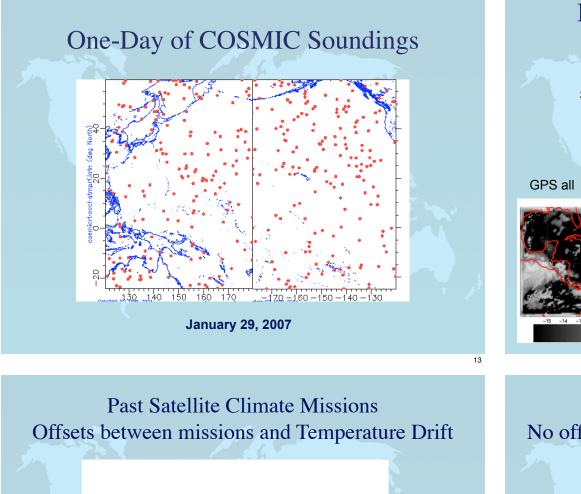
## FORMOSAT-3/COSMIC Daily Soundings



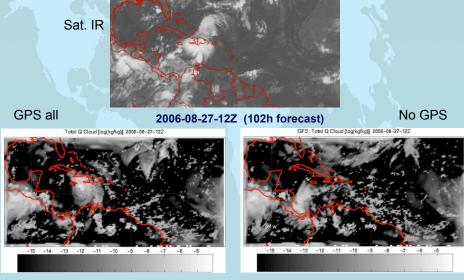


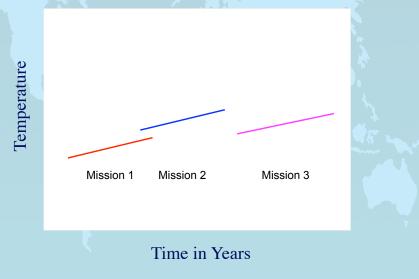
Distribution of occultation events observed by FORMOSAT-3

Color represents lowest height of vertical sounding profiles

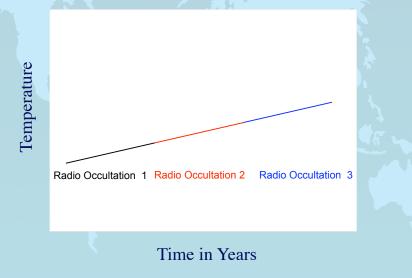


## Impact of COSMIC on Forecast of Hurricane Ernesto (2006)





GPS Satellite Climate Missions No offset between missions and Temperature Drift




## **COSMIC Summary and Conclusions**

- First constellation of microsatellites to observe Earth atmosphere and ionosphere
- New cost effective paradigm for making observations of Earth atmosphere from space
- First demonstration of radio occultation soundings of pressure, temperature, and water vapor, with global coverage in near real time for testing in weather models
- Unprecedented capability to measure atmospheric structure from 25 miles to surface in all weather (sees through clouds)

## **COSMIC Summary and Conclusions**

- World's most accurate, precise and stable thermometer for climate monitoring
- First satellite system to observe Earth's boundary layer (lowest mile of atmosphere above ground; important for weather forecasting and climate research)
- First global observations of ionospheric electron density in near real time – for monitoring space weather
- International cooperation; free and open sharing of data for benefit of all the world's people

## Earth-Based GPS Met



## Earth-based GPS Meteorolgy

- Special Role of Water Vapor
- National GPS IPW Network
- Some GPS-IPW applications







## Role of Water Vapor in Weather

- The distribution of water vapor is highly variable and is not dynamically linked with temperature and pressure.
- Very large latent heat is released with condensation and deposition with immediate dynamic impact.
- Water vapor is under observed in time and space, especially during active weather when the information is needed most.





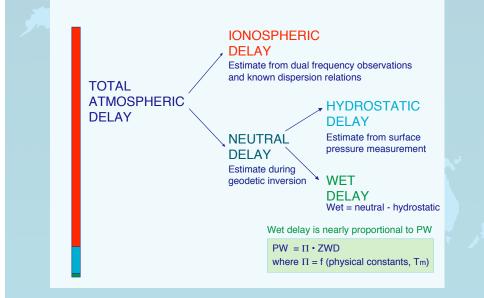


## Role of Water Vapor in Climate

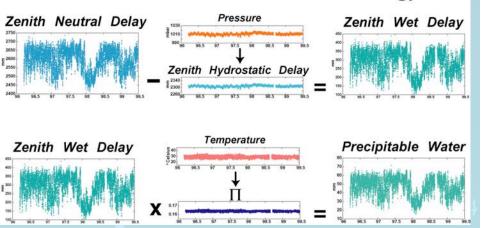
- It is the most plentiful greenhouse gas.
- Effects the formation of clouds, aerosols, atmospheric electricity, and the chemistry of the lower atmosphere.
- In turn, clouds absorb and reflect energy from the sun.
- Multi-year climate changes are linked to large changes in SST and water vapor in the tropical Pacific associated with the El Niño-Southern Oscillation.



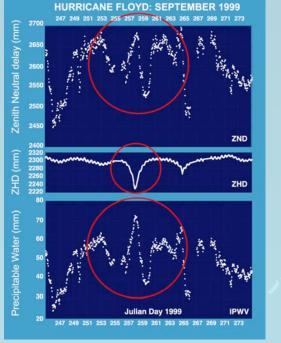
#### Structure of the GPS signal delay



#### **Transformations of GPS Meteorology**



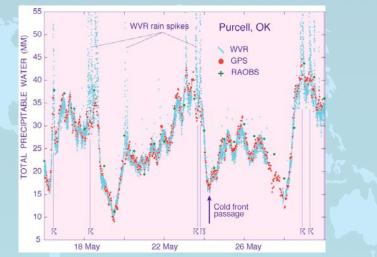
## IMPACT OF HYDROSTATIC DELAY



## GPS IPW APPLICATIONS USING TIME-SERIES DATA

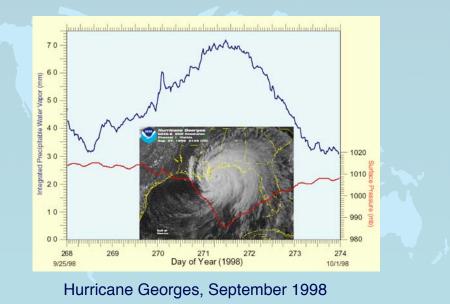
- Numerical Weather Prediction
- Predict Lightning
- Predict Flash Flooding
- Predict Fog Formation
- Calibrate Satellite IPW Algorithms

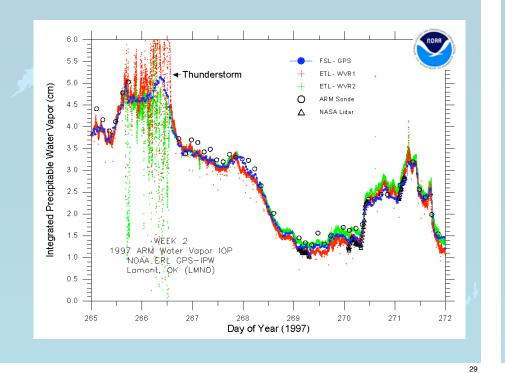
#### **GPS IPWV TIME SERIES**

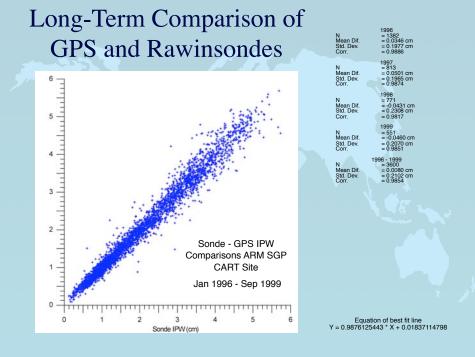


Integrated precipitable water vapor at Purcell, Oklahoma from 16 to 30 May 1993.

#### **GPS IPWV TIME SERIES**

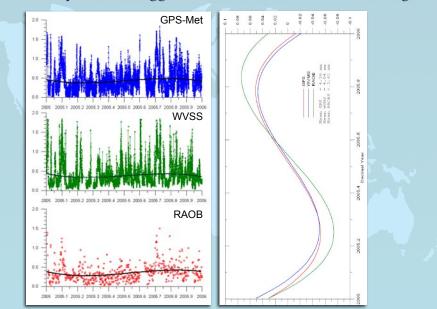




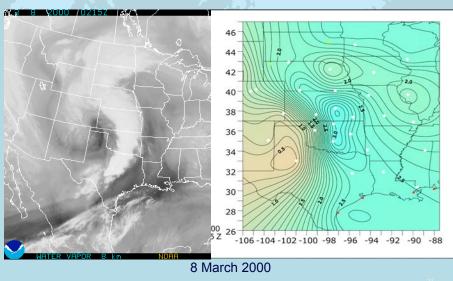


30

Middle-upper tropospheric water vapor at Mauna Loa observatory in 2005 suggests GPS role in climate monitoring



Strong spatial moisture gradients across a dryline resolved by GPS in an

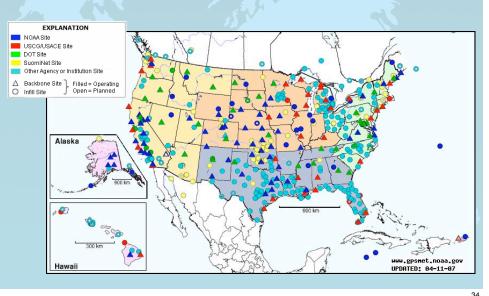


## National GPS IPWV Network

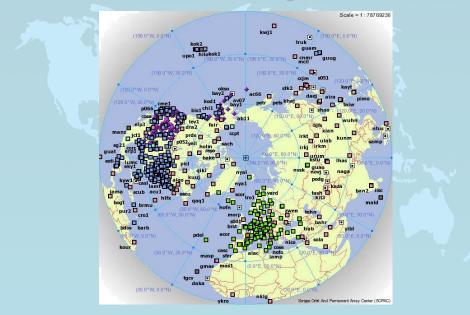
#### **Motivation**

- · Improve precipitation and severe weather forecasts
  - Improved transportation safety depends on accurate weather forecasts
  - Our ability to produce accurate forecasts is compromised by the lack of timely and accurate observations of the atmospheric water vapor distribution.

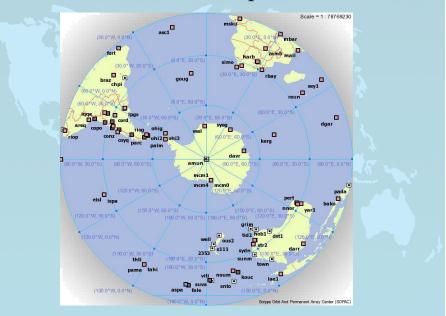
# Current Configuration of the NOAA GPS Water Vapor Network



## Global GPS Water Vapor Networks



#### Global GPS Water Vapor Networks



## **GSOS** Surface Met Sensors



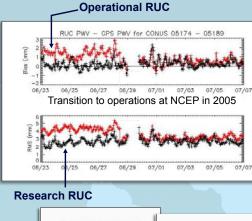



#### Typical GPS Water Vapor Network Sites



NOAA Wind Profiler Sites, Platteville, CO (PLTC) Other NOAA Sites Blacksburg, VA WFO (BLKV) USCG and FHWA NDGPS Sites Clark, SD (CLK1)

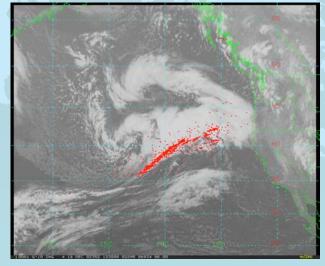
38





- Hourly assimilation of GPS into RUC, especially at asynoptic times, reduces model moisture bias; error by  $\sim$  50%.
- 10% improvement in 3h RH forecasts below 500 hPa in Midwest (lower left); 6% over entire CONUS (lower right).
- Significant improvements in 3h CAPE forecast and skill scores (ETS) for heavy precipitation events are also observed.

## Long-Range Lightning Detection Made possible by GPS



Northeast Pacific Winter Storm 18-20 December 2002

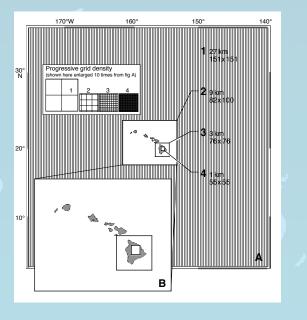
## Applications – Hurricanes



Hurricane Humberto – September 2007

## **Improving Weather Models**

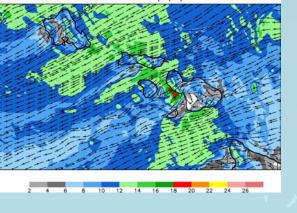
- 1. Collect Observations
- 2. Divide data onto a map.
- 3. Apply laws of air motion.
- 4. Visualize model predictions on forecast maps.



## Improving Weather Models

- 1. Collect Observations
- 2. Divide data onto a map.
- 3. Apply laws of air motion.
- 4. Visualize model predictions on forecast maps.



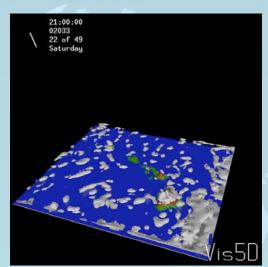


#### Computer Model of Hawai'i's Atmosphere

#### A high resolution model of the atmosphere can simulate the impact of the Big Island on the wind field.

GPS Met data improves these forecasts.

Custom forecasts available for Hawaii at: <u>http://weather.hawaii.edu</u>



41

## SUMMARY/CONCLUSIONS

- Ground-based GPS improves forecast accuracy, especially under conditions of active weather when it is most needed.
- The use of GPS for weather forecasting enhances the value of federal (DoT, DoD, and NOAA) programs at little or no additional cost. By leveraging the federal investment in GPS, an IPW observing system can expand quickly, at low cost and risk.
- As observation density increases, assimilation of slant path data may provide 3-D distribution of water vapor.
- Many research opportunities exist for use of time series IPW data to develop tools for forecast guidance.