

# The Plate Boundary Observatory: GPS Operational & Data Status

**Greg Anderson** 

PBO Data Products Manager

anderson@unavco.org

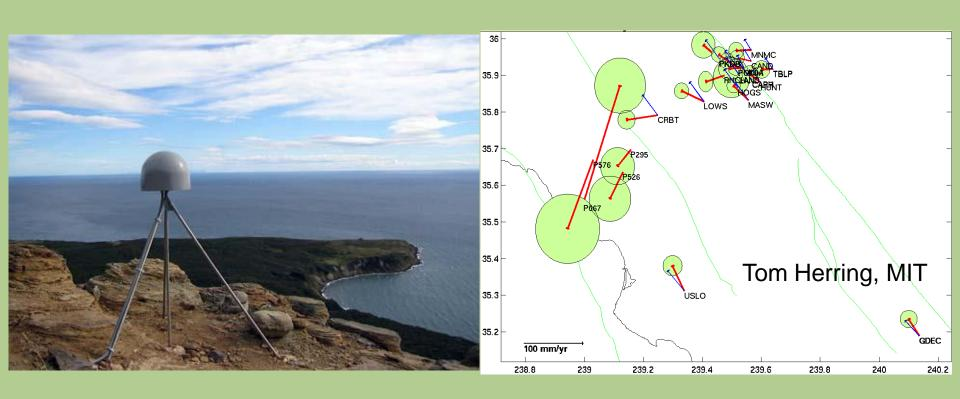
CORS Users Forum, 21 Sep 2004





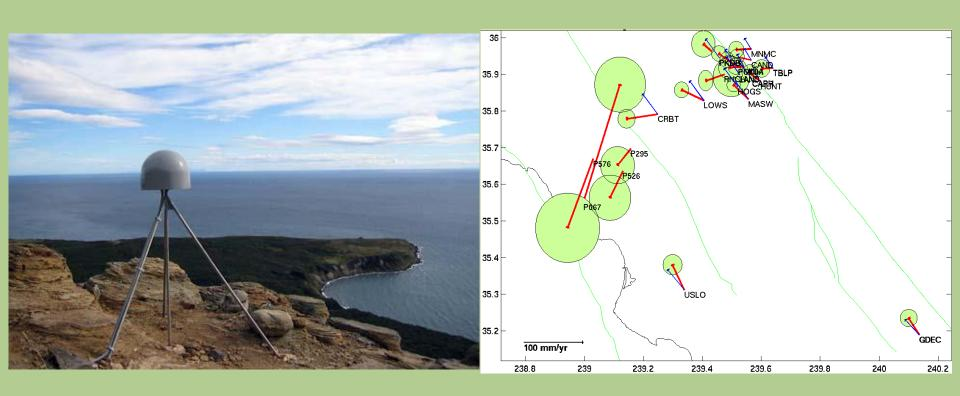
# Topics

- What is the Plate Boundary Observatory?
- Network Operations/Construction Status
- Data Management Status



# Topics

- What is the Plate Boundary Observatory?
- Network Operations/Construction Status
- Data Management Status



- Geodetic component of NSF-funded EarthScope project
- Install & run large geodetic network to study:
  - Earthquake processes & seismic hazards
  - Magmatic processes & volcanic hazards
  - Active deformation & tectonics
  - Continental geodynamics

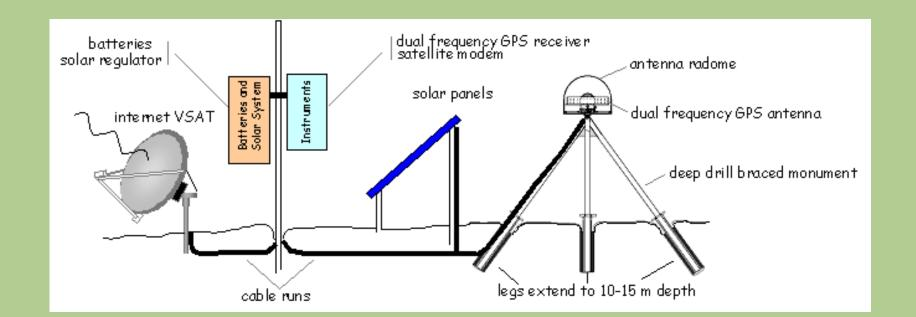
- 875 new CGPS stations
- 225 existing CGPS stations
- 100 SGPS receivers
- 143 BSM stations
- 5 LSM stations

- Year 1 goals:
  - 50 installed CGPS stations
  - 1 installed BSM station

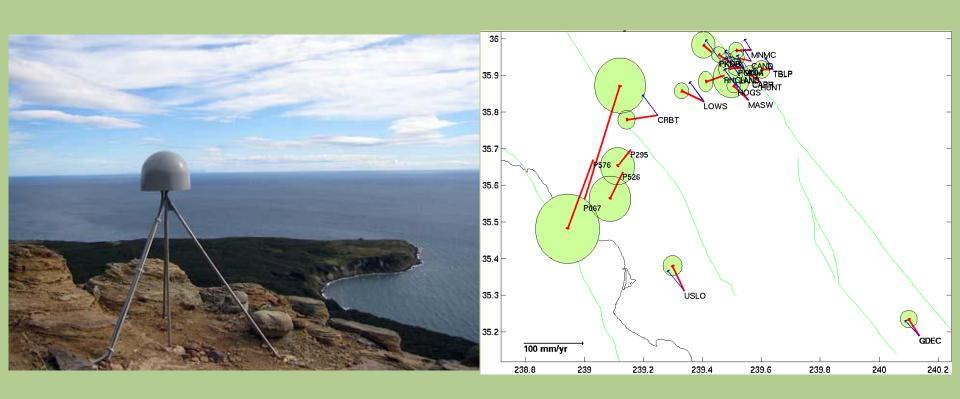


# **©GPS Instrumentation**

- Trimble NetRS receivers and choke-ring antennas
- SCIGN-type deep- and shallow-drilled monuments
- Solar/wind DC power, AC where possible
- IP-based data comms over CDMA, VSAT, Internet radio, etc.



- What is the Plate Boundary Observatory?
- Network Operations/Construction Status
- Data Management Status



# **PBO Regions**

- Project broken down into 6 regional offices.
  - Rocky Mountain
  - Basin & Range
  - Pacific Northwest
  - Northern California
  - Southern California
  - Alaska
- Use UNAVCO Facility engineers, when available.
- Installations occur simultaneously in all regions





# Network Progress: 21 Sep 2004

Preliminary station locations identified	342
Final station locations identified	203
Permits submitted	154
Permits accepted	80
Monuments installed	48
Data available	29
Routine archiving	22

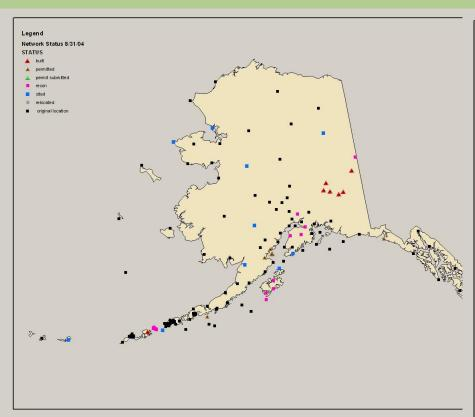


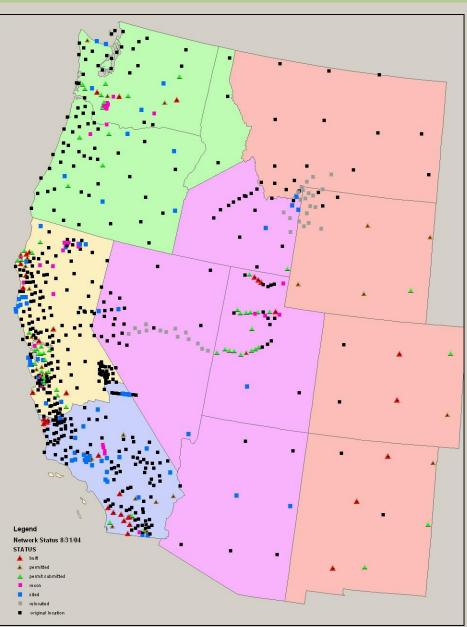


CORS Users Forum, 21 Sep 2004



### Status Maps: 1 Sep 2004

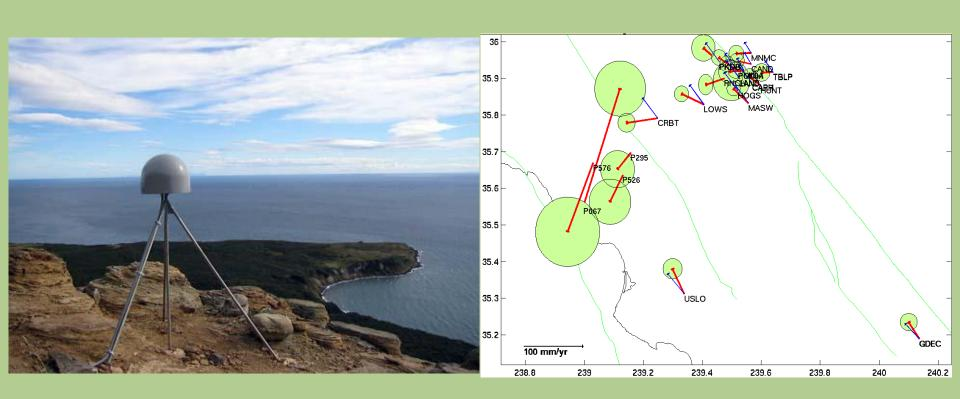




**CORS Users Fc** 

# Topics

- What is the Plate Boundary Observatory?
- Network Operations/Construction Status
- Data Management Status





### Data Management Overview

#### Data Status

- 29 of 46 stations have returned data
- 22 stations archived routinely
- Others lack comms or have comms problems
- Data for Jan-Sep available via GPS archives

### Data Analysis

- 2 Analysis Centers & 1 GPS AC Coordinator
- Data products: position & velocity solutions, time series, etc.
- Archived at GPS Archives
- All products available from Archives & EarthScope Data Access
  System

### Data Management

- Data Management web site: <a href="http://pbo.unavco.org/data">http://pbo.unavco.org/data</a>
- GPS ACs/ACC RFPs in final review



### PBO GPS Data Products

Less

Processe.

More

#### Level 0: Raw data & Metadata

- 15-sec, 24-hour BINEX files, at least daily download
- 5-sps BINEX, triggered download
- 1-sps real-time BINEX & RTCM, where possible

#### Level 1: Processed data

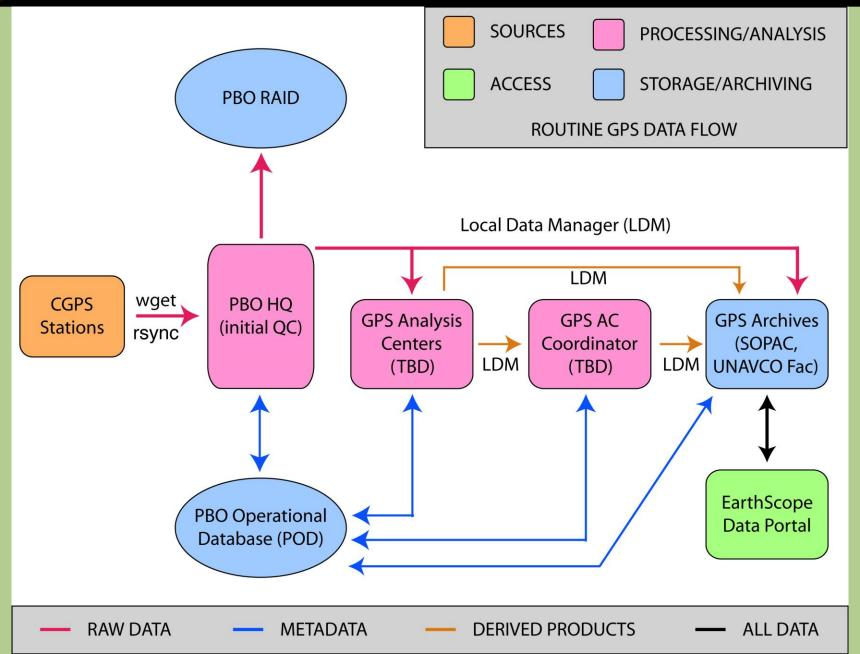
- GPS position solution
- Processing input & output files
- Created by 2 ACs, TBD

### **Level 2: Derived quantities**

- Combined position & velocity solutions
- Position & baseline time series
- Coseismic offsets
- Created by ACC, TBD

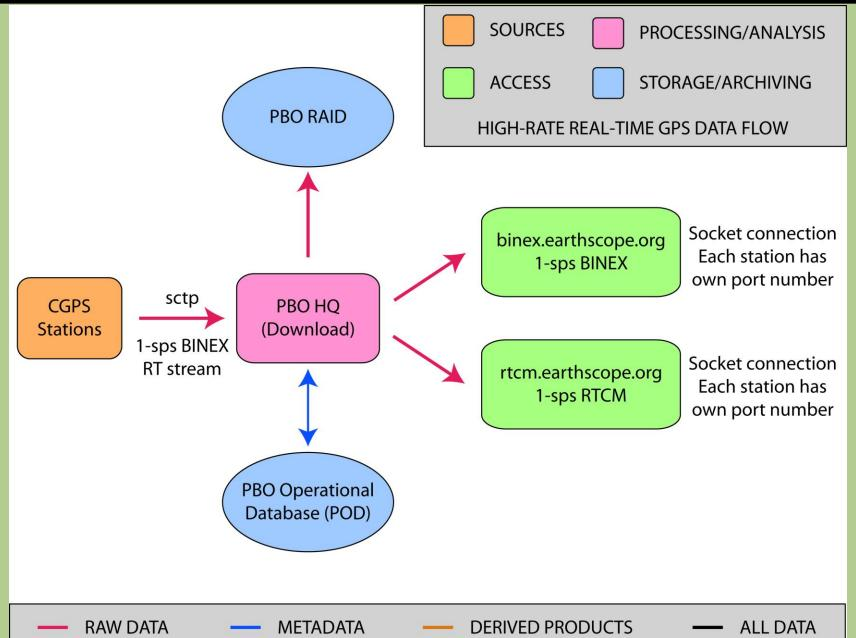
Level 1 & 2: 3-day, 15-day, 6-month latencies Archived at PBO GPS Archives

# **©GPS Data Flow**

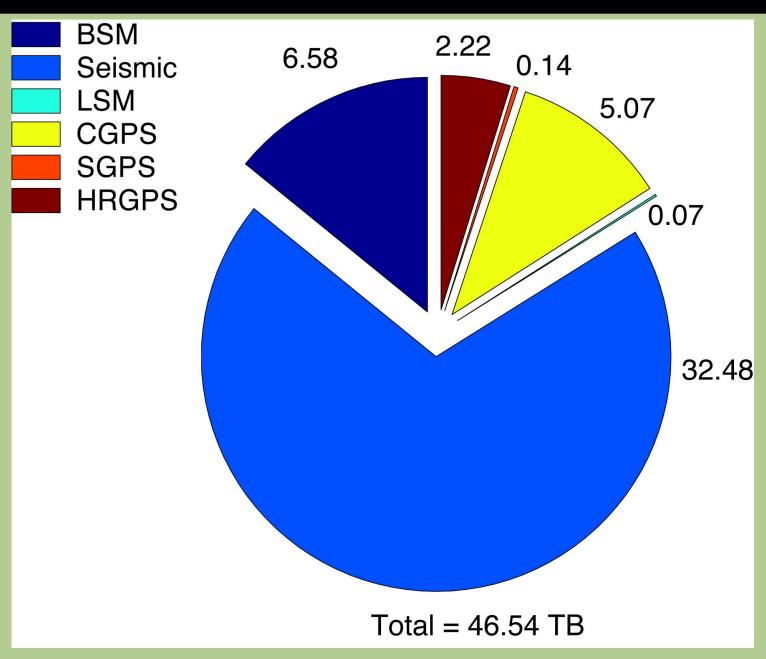




### **WHigh-rate RT GPS Data Flow**



### **PBO Network Total Data**



- PBO is geodetic component of EarthScope project
- Network Operations Status
  - 875 new CGPS stations over next 5 years
  - 48 new stations are installed
- Data Management Status
  - Data Management web site: <a href="http://pbo.unavco.org/data">http://pbo.unavco.org/data</a>
  - 29 of 48 stations have returned data, 29 routinely
  - Data for Jan-Sep available via GPS archives
- Data Analysis
  - RFPs for Analysis Centers & AC Coordinator in final review
  - Data products: position and velocity solutions, time series, etc.
  - All products available from Archives and EarthScope Data Access System



### For more information...

### http://pbo.unavco.org

### www.earthscope.org

