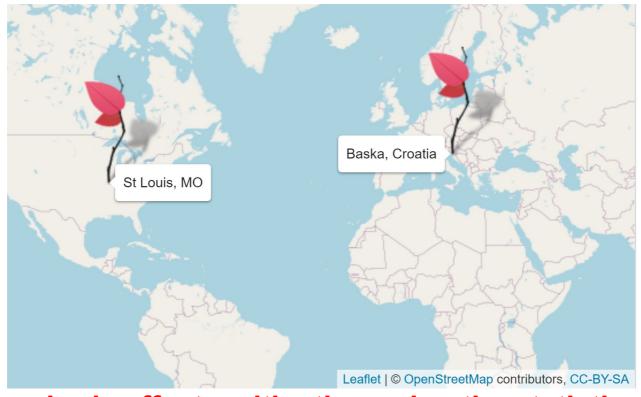


61st Meeting of the Civil GPS Service Interface Committee Institute of Navigation GNSS+ 2021 Conference Union Station Hotel, St. Louis, MO 20th September, 2021





GNSS ionospheric effects mitigation using the statistical learningbased method embedded in the position estimation process



Renato Filjar

(with contribution from Prof Jasna Prpić-Oršić, and Dr Oliver Jukić)



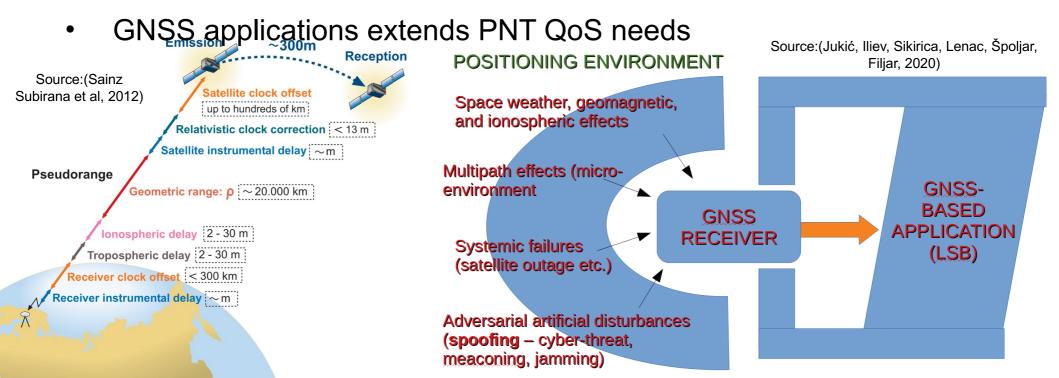


Faculty of Engineering, University of Rijeka, Rijeka, Croatia, and Krapina University of Applied Sciences, Krapina, Croatia



- Content of presentation
- Problem statement
- State-of-the-art
- Existing and emerging technologies
- Positioning environment-adaptive SDR-based GNSS position estimation algorithm with statistical learning mitigation of ionospheric effects
- GNSS positioning as a service
- The quest of accuracy
- Summary
- Reference

- Problem statement
- Exposure to systemic, natural, and artificial sources of disturbances and disruptions originated in the positioning environment
- Position estimation process equalised with a GNSS receiver
- GNSS operators are expected to guarantee PNT QoS, in the uncontrolled positioning environment



- State-of-the-art background accomplishments
- GNSS pseudorange error correction using the global models → failure in recognition of the real positioning environment conditions
- Specification of the core PNT QoS do not translate into GNSS application QoS needs easily
- Augmentation and assistance (SBAS: WAAS, EGNOS) → additional infrastructure, expensive for establishment, operation, and maintenance
- Additional infrastructure and effort for mitigation of artificial disruptions and disturbances, while potential GNSS cyberattacks may raise the mitigation costs
- Calls for 'GNSS receiver standardisation' and 'certification'

GNSS ionospheric effects mitigation using the statistical learning-based method embedded in the position estimation process (*R Filjar, Croatia*) <sub>GNSS</sub>

- Related technology developments
- Transition to transparent Software-Defined Radio (SDR) platform

PSEUDORAN-

GNSS
SDR
DOMAIN

RECEIVER

RF
DOMAIN

RF
DOMAIN

RF
DOMAIN

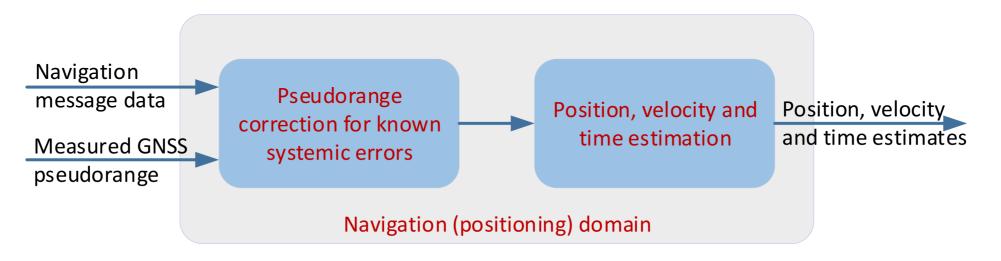
RAVIGATION
(POSITIONING)
DOMAIN

PNT QoS

- Availability of the positioning environment-related observations, real-time and archived (space weather, geomagnetic, ionospheric, and tropospheric conditions)
- Motion and environment sensors availability in users devices
- Raising computational capacity of user devices
- A wide-spread use of statistical learning methods
- Availability of efficient methods for sensor information fusion
- Advanced computational architectures and services (cloud, mist, advanced encryption and authentication etc.)

GNSS ionospheric effects mitigation using the statistical learning-based method embedded in the position estimation process (*R Filjar, Croatia*)

- State-of-the-art GNSS position estimation process
- Input: raw GNSS pseudorange measurements, corrected for known systematic errors (bias, trend, seasonality) using globalised correction models (Klobuchar, NeQuick, standard atmosphere-based Saastamoinen); navigation message data
- Diverse position estimation algorithms based on different optimisation approaches



Source: (Zogg, 2009)

GNSS ionospheric effects mitigation using the statistical learning-based method embedded in the position estimation process (*R Filjar, Croatia*)

- Mathematical foundations of GNSS position estimation process
- GNSS position estimation algorithm as a solution of the optimisation problem

$$d_{2} = \sqrt{(x - x_{s2})^{2} + (y - y_{s2})^{2} + (z - z_{s2})^{2} + c \cdot d_{T}}$$

$$d_{3} = \sqrt{(x - x_{s3})^{2} + (y - y_{s3})^{2} + (z - z_{s3})^{2} + c \cdot d_{T}}$$

$$d_{4} = \sqrt{(x - x_{s4})^{2} + (y - y_{s4})^{2} + (z - z_{s4})^{2} + c \cdot d_{T}}$$

$$\boldsymbol{\rho} := (d_{1}, d_{2}, d_{3}, d_{4})^{T} \quad \boldsymbol{v} := (v_{1}, v_{2}, v_{3}, v_{4})^{T}$$

$$\boldsymbol{x} := (x, y, z, d_{T})^{T}$$

$$\boldsymbol{x}_{1:3} := \boldsymbol{x}[1:3] \quad \boldsymbol{h}(\boldsymbol{x}) := \begin{bmatrix} [(s_{1} - x_{1:3} + x_{4} \cdot c)] \\ [(s_{2} - x_{1:3} + x_{4} \cdot c)] \\ [(s_{3} - x_{1:3} + x_{4} \cdot c)] \end{bmatrix}$$

$$\boldsymbol{s}_{i} := (x_{i}, y_{i}, z_{i})^{T}$$

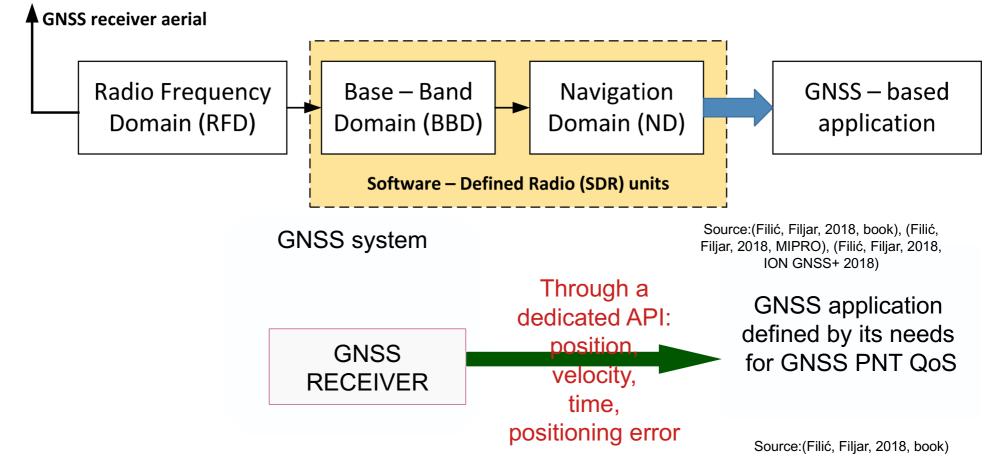
 $d_1 = \sqrt{(x-x_{s1})^2 + (y-y_{s1})^2 + (z-z_{s1})^2 + c \cdot d_T}$ 

$$\hat{\mathbf{x}} = \underset{\mathbf{x}}{arg \ min \ p} (\mathbf{x})^T \mathbf{\Sigma}^{-1} \ p(\mathbf{x})$$

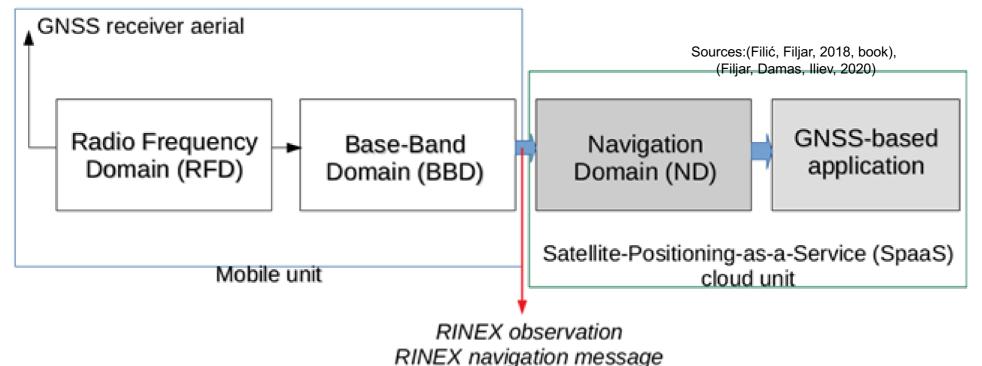
$$\mathbf{\Sigma} \stackrel{\text{def}}{=} cov(\mathbf{v})$$
Sources:
(Filić, 2021), and
(Filić, Grubišić, Filjar, 2018)

Conclusion: Mitigation of the GNSS positioning environment effects may be embedded within the GNSS position estimation algorithm, should the statistical properties of the effects are known or identified.

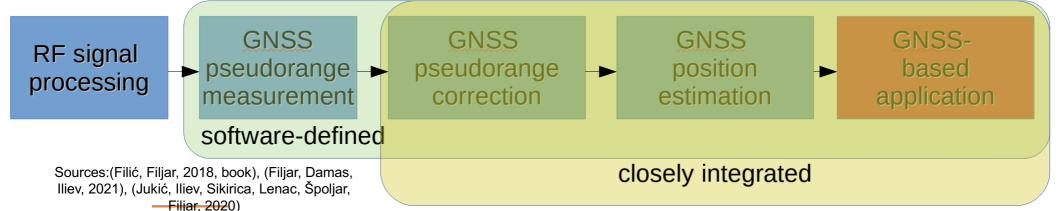
- A traditional GNSS application model
- Unnecessary equivalence between a GNSS receiver and a GNSS position estimation process/algorithm as a considerable obstacle in transparent definition of the GNSS application QoS



- A proposal for a transparent and distributed GNSS position estimation algorithm based on SDR
- GNSS position estimation detached from traditional GNSS receiver architecture, and integrated with the GNSS application
- SDR renders the GNSS position estimation algorithm transparent



- Positioning environment-adaptive GNSS position estimation algorithm integrated with the GNSS application
- GNSS application manages QoS (selection of suitable GNSS position estimation method and error correction procedures based on real-time positioning environment conditions, scalable GNSS positioning performance)
- GNSS operator remains responsible for the matters of GNSS spectrum and signals
- Positioning to become expandable towards context recognition



- The quest of GNSS positioning accuracy not anymore!
- Majority of GNSS applications does not require absolute accuracy, and does not need the best accuracy possible
- Transition of positioning towards context recognition and localisation
- Re-definition of the positioning accuracy as the GNSS positioning performance indicator → GNSS operator should concern with the GNSS spectrum and GNSS signal integrity maintenance

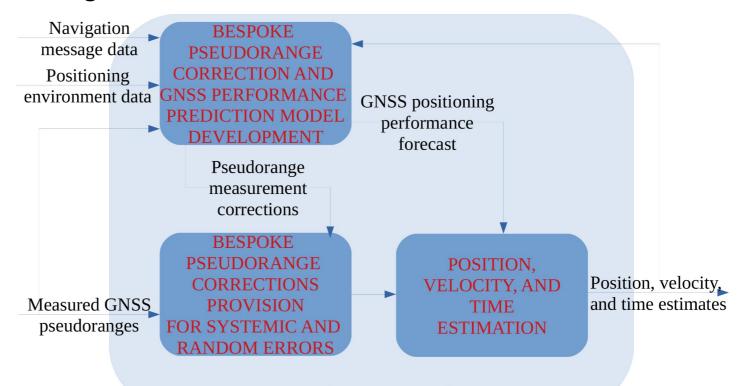






GNSS ionospheric effects mitigation using the statistical learning-based method embedded in the position estimation process (*R Filjar, Croatia*)

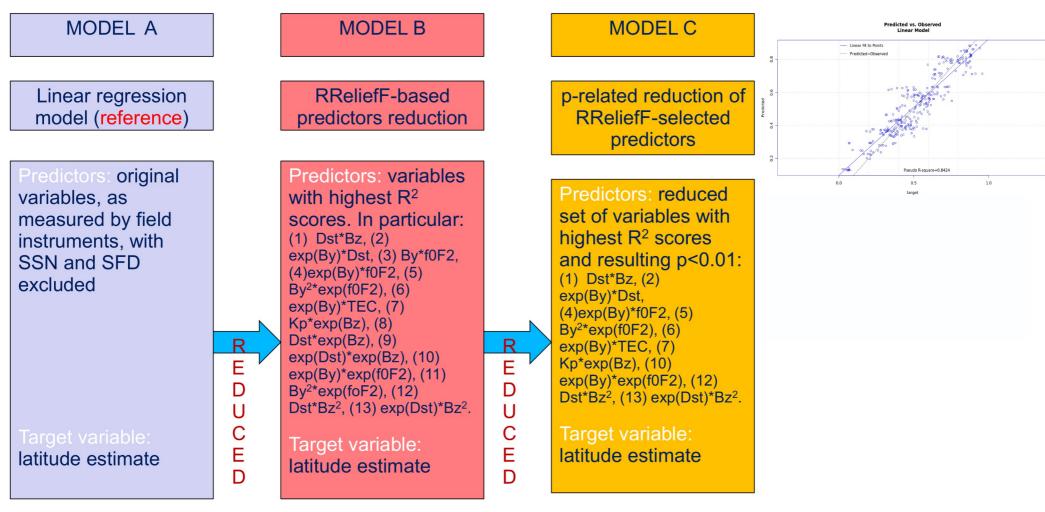
- Positioning environment-adaptive GNSS position estimation algorithm with mitigation of ionospheric effects
- GNSS Software-Defined Radio empowered with mitigating position estimation algorithms, real-time space weather observations, and statistical learning-based correction models



NAVIGATION (POSITIONING) DOMAIN

GNSS ionospheric effects mitigation using the statistical learning-based method embedded in the position estimation process (*R Filjar, Croatia*)

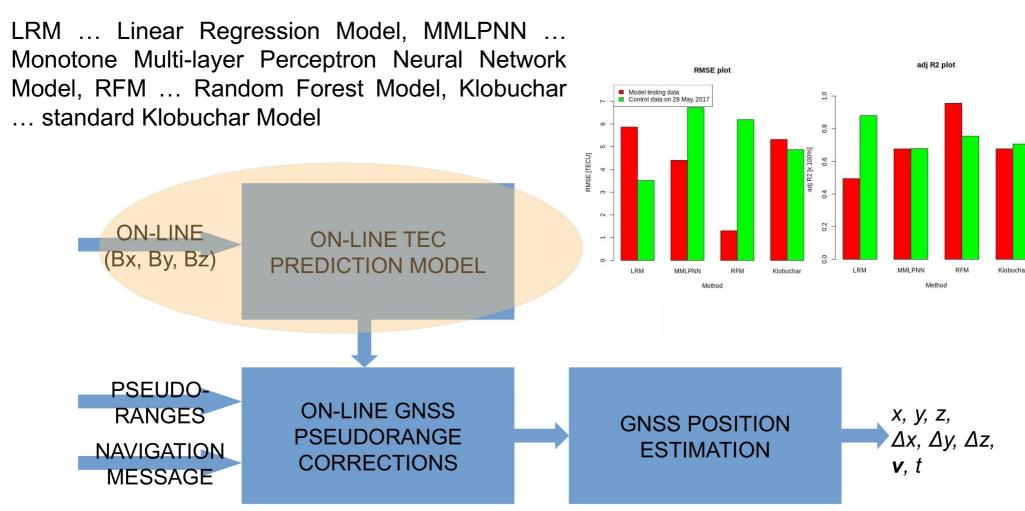
Space weather feature extraction method for TEC correction model development using statistical learning



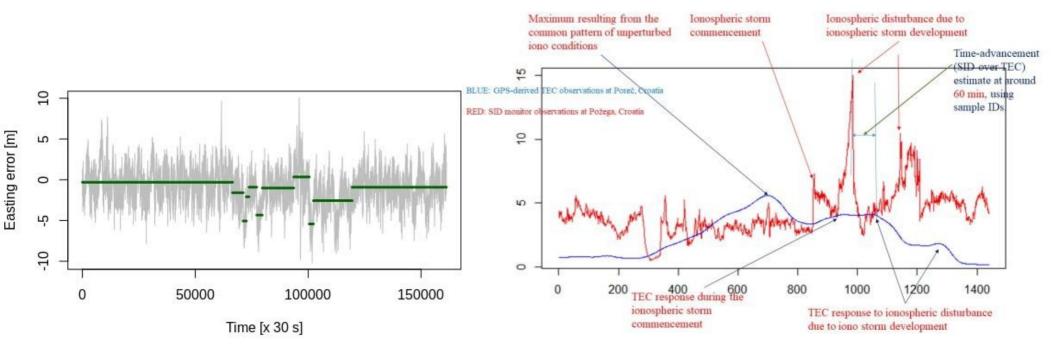
Source: (Filić, Filjar, 2018, ION GNSS+, Miami, FL)

GNSS ionospheric effects mitigation using the statistical learning-based method embedded in the position estimation process (*R Filjar, Croatia*)

 Case-study of short-term rapidly developing geomagnetic storm in sub-equatorial area (Darwin, NT)

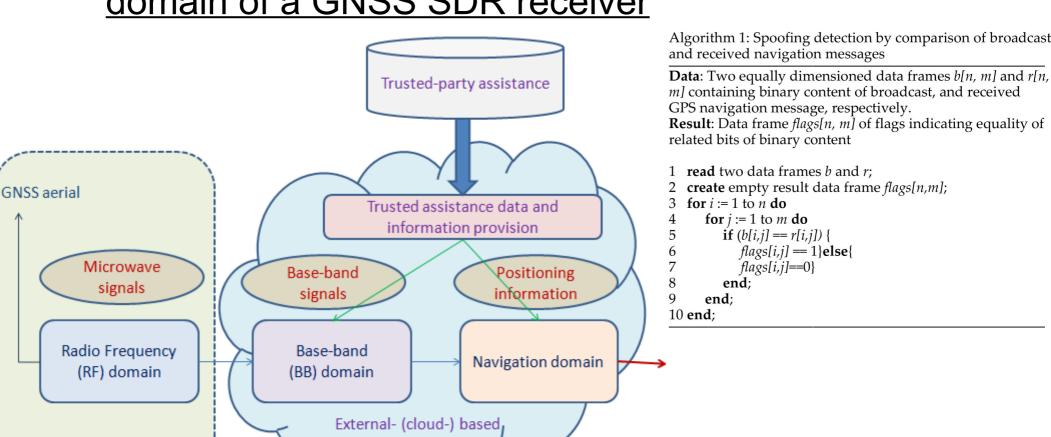


- GNSS ionsopheric disturbance detection algorithm in navigation domain of a GNSS SDR receiver
- Statistical learning deployed for anomaly detection, and continuous observation of the immediate positioning environment



GNSS ionospheric effects mitigation using the statistical learning-based method embedded in the position estimation process (*R Filjar, Croatia*)

GNSS spoofing detection algorithm in navigation domain of a GNSS SDR receiver



Source: (Filić, 2018)

Rover-based

GNSS ionospheric effects mitigation using the statistical learning-based method embedded in the position estimation process (*R Filjar, Croatia*)

- Enhanced GNSS position estimation algorithm, with mitigation of ionospheric effects
- Weighted Least Squared GNSS position estimation method
- Weights selected in relation to geomagnetic/ionospheric conditions, using statistical learning methods
- Ionospheric effects mitigation may be embedded in position estimation algorithm

$$\hat{\mathbf{x}} = \arg\min_{\mathbf{x}} \tilde{\mathbf{p}}(\mathbf{x})^T \tilde{\mathbf{p}}(\mathbf{x}).$$

$$\tilde{\mathbf{p}}'(\mathbf{x}) = (p_1'(\mathbf{x}), p_2'(\mathbf{x}), p_3'(\mathbf{x}), p_4'(\mathbf{x}))^T 
= \begin{bmatrix} 2(x_1 - x) & 2(y_1 - y) & 2(z_1 - z) & -2c(d_1 - cd_T) \\ 2(x_2 - x) & 2(y_2 - y) & 2(z_2 - z) & -2c(d_2 - cd_T) \\ 2(x_3 - x) & 2(y_3 - y) & 2(z_3 - z) & -2c(d_3 - cd_T) \\ 2(x_4 - x) & 2(y_4 - y) & 2(z_4 - z) & -2c(d_4 - cd_T) \end{bmatrix}$$

$$W = diag(k_1, k_2, \dots, k_N)$$

$$k_{i1} = \frac{1}{\sigma_{i1}^2}$$

$$\sigma_{i1}^2 = \frac{1}{\sin(Ele_i)}$$

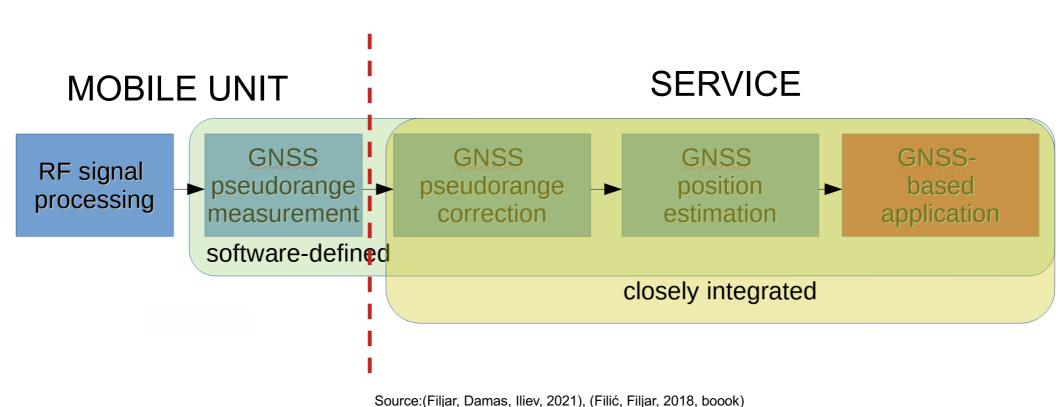
$$k_{i2} = \frac{1}{\sigma_{i2}^2}$$

$$\sigma_{i2}^2 = 1 + \frac{2}{\sin(Ele_i)}$$

Sources:(Filić, 2021), (Filić, Grubišić, Filjar, 2018)

GNSS ionospheric effects mitigation using the statistical learning-based method embedded in the position estimation process (*R Filjar, Croatia*)

 Satellite-based position determination ceased to be product-oriented, and becomes a service



- Substance of presentation (I)
- State-of-the-art
- Positioning environment conditions as the cause of GNSS positioning performance degradation at various scales of intensity, occurrence, and duration → traditionally mitigated with costly augmentation infrastructures, and global and generalised correction models
- Traditional approach assumes equivalence between GNSS receiver and GNSS positioning process
- GNSS operators cannot control the positioning environment, but are requested to provide guarantees of PNT service quality
- Software-defined radio deployment renders GNSS positioning process transparent, in computationally capable technology environment

- Substance of presentation (II)
- Environment-adaptive GNSS positioning process is proposed
- GNSS positioning process rendered distributed, and considered independent from GNSS receiver architecture, with GNSS position estimation associated with GNSS application
- Immediate real-time positioning environment conditions awareness achieved through sensor information fusion (third-party data, or direct measurements at the positioning spot)
- Statistical learning on GNSS positioning environment conditions data → detection, identification, modelling, correction, learning from direct experience → adaptiveness to the actual environmental conditions
- Position estimation process associated with GNSS application, not GNSS receiver → fitting the process design with GNSS application needs, this relieving GNSS operators from GNSS augmentations, corrections, and PNT guarantees provision

- Resources (GNSS operators)
- GPS. (2020). Global Positioning System Standard Positioning Service Performance Standard (5<sup>th</sup> ed). Government of the USA, Department of Defense. Washington, DC. Available at: https://www.gps.gov/technical/ps/2020-SPS-performance-standard.pdf
- GLONASS. (2020). GLOBAL NAVIGATION SATELLITE SYSTEM GLONASS
   Open Service Performance Standard (GLONASS OS PS), with Appendices A,
   B, and C. Information and Analysis Center for Positioning, navigation and
   Timing (IAC PNT), State Space Corporation Roscosmos. Korolev, Russia.
   Available: https://www.glonass-iac.ru/en/GLONASS/documents.php
- Beidou. (2019). BeiDou Navigation Satellite System Signal In Space Interface Control Document Open Service Signal B1I (Version 3.0). China Satellite Navigation Office. Beijing, China. Available at: http://www.beidou.gov.cn/xt/gfxz/201902/P020190227593621142475.pdf
- Galileo. (2021). European GNSS (Galielo Open Service Signal-in-Space Interace Control Document. European Union. Available at: https://www.gsc-europa.eu/sites/default/files/sites/all/files/Galileo\_OS\_SIS\_ICD\_v2.0.pdf

GNSS ionospheric effects mitigation using the statistical learning-based method embedded in the position estimation process (*R Filjar, Croatia*)

### Resources (third-party)

- ETSI. (2020). Satellite Earth Stations and Systems (SES); GNSS based location systems; Part 3: Performance requirements. Technical Specification ETSI TS 103 246-3 V1.3.1. ETSI. Sophia Antipolis, France. Available at: https://www.etsi.org/deliver/etsi\_ts/103200\_103299/10324603/01.03.01\_60/ts\_10324603v010301p.pdf
- Zao, Zh, Lu, M. (2021). Next-Generation GNSS Signal Design: Theories, Principles and Technologies. Springer Nature Singapore Pte Ltd. Singapore, Singapore.
- Zogg, J-M. (2009). GPS: Essentials of Satellite Navigation Compendium. u-blox AG. Thalwil, Switzerland. Available at: https://www.u-blox.com/sites/default/files/products/documents/GPS-Compendium\_Book\_%28GPS-X-02007%29.pdf
- Cannon, P et al. (2013). Extreme space weather: impacts on engineered systems and infrastructure. Royal Academy of Engineering. London, UK. Available at: https://www.raeng.org.uk/publications/reports/space-weather-full-report
- GSA. (2019). GNSS user needs and requirements library. EUSPA (former GSA). Prague, Czechia. Available at: https://www.euspa.europa.eu/euspace-applications/euspace-users/user-needs-and-requirements
- Efron, B, and Hastie, T. (2016). Computer Age Statistical Inference: Algorithms, Evidence, and Data Science. Cambridge University Press. Cambridge, UK. Available at: https://web.stanford.edu/~hastie/CASI/

- Reference (books)
- Filić, M. (2021). Mathematics of single-point GNSS position estimation: Mathematical foundations of satellite-based positioning. In publication.
- Filić, M, Filjar, R. (2018). Forecasting model of space weather-driven GNSS positioning performance. Lambert Academic Publishing. Riga, Latvia. ISBN 978-613-9-90118-0.

GNSS ionospheric effects mitigation using the statistical learning-based method embedded in the position estimation process (*R Filjar, Croatia*)

### Reference (scientific journals)

- Špoljar, D, Jukić, O, Sikirica, N, Lenac, K, Filjar, R. (2021). Modelling GPS Positioning Performance in Northwest Passage during Extreme Space Weather Conditions. TransNav, 15(1), 165-169. doi:10.12716/1001.15.01.16
- Lenac, K, Filjar, R. (2021). Recurrence Plot Analysis of GPS Ionospheric Delay Time Series in Extreme Ionospheric Conditions. Computers & Geoscience, 147, No. 104613 (11 pages). doi: https://doi.org/10.1016/j.cageo.2020.104613 (CC, WoS CC)
- Filić, M, Filjar, R. (2019). GNSS positioning error change-point detection in GNSS positioning performance modelling. TransNav, 13(3), 575-579. doi: 10.12716/1001.13.03.12 (WoS, SC)
- Filić, M, Filjar, R. (2019). A Considerable Level of Correlation Between SID-Monitoring Time Series and GPS-Derived TEC Observations Taken During Development of a Massive Ionospheric Storm. URSI Radio Sci Bul, 2019(370), 27-33. doi: 10.23919/URSIRSB.2019.8956141
- Filić, M, Filjar, R. (2018). A South Pacific Cyclone-Caused GPS Positioning Error and Its Effects on Remote Island Communities. TransNav, 12(4), 663-670. doi: 10.12716/1001.12.04.03
- Filic, M, Filjar, R, Ruotsalainen, L. (2016). An SDR-Based Study of Multi-GNSS Positioning Performance During Fast-Developing Space Weather Storm. TRANSNAV, 10(3), 395-400. doi: 10.12716/1001.10.03.03 (WoS)

GNSS ionospheric effects mitigation using the statistical learning-based method embedded in the position estimation process (*R Filjar, Croatia*)

### Reference (scientific journals)

- Filjar, R., S. Kos, S. Krajnovic. (2013). Dst index as a potential indicator of approaching GNSS performance deterioration. Journal of Navigation, 66(1), 149-160. Cambridge University Press. doi:10.1017/S037346331200029X
- Filjar, R., T. Kos, S. Kos. (2009). Klobuchar-Like Local Model of Quiet Space Weather GPS lonospheric Delay for Northern Adriatic. Journal of Navigation, 62, 543-554. doi:10.1017/S0373463309005281
- Filjar, R. (2008). A Study of Direct Severe Space Weather Effects on GPS Ionospheric Delay. Journal of Navigation, 61, 115-128. doi:10.1017/S0373463307004420
- Filjar, R, Huljenić, D, and Dešić, S. (2002). Distributed Positioning: A Network-Supported Method for Satellite Positioning Performance. Journal of Navigation, 55, 477-484. doi: 10.1017/S0373463302001996 (CC, WoS, SC)

## 9th Interference Detection and Mitigation Workshop, Vienna, Austria, 24th August, 2021

GNSS ionospheric effects mitigation using the statistical learning-based method embedded in the position estimation process (R Filjar, Croatia)

### Reference (conference papers)

- Sikirica, N, Dimc, F, Jukić, O, Iliev, T B, Špoljar, D, Filjar, R. (2021). A Risk Assessment of Geomagnetic Conditions Impact on GPS Positioning Accuracy Degradation in Tropical Regions Using Dst Index. Proc ION ITM 2021, 606 -615. San Diego, CA. doi: 10.33012/2021.17852
- Filjar, R, Damas, M C, Iliev, T B. (2020). Resilient Satellite Navigation Empowers Modern Science, Economy, and Society. CIEES 2020. IOP Conf. Ser: Mater Sci Eng 1032, 012001 (10 pages). Borovets, Bulgaria. doi:10.1088/1757-899X/1032/1/012001 (Scopus)
- Jukić, O, Iliev, T B, Sikirica, N, Lenac, K, Špoljar, D, Filjar, R. (2020). A method for GNSS positioning performance assessment for location- based services. Proc of 28th Telecommunications Forum TELFOR 2020 (4 pages). Belgrade, Serbia. doi: 10.1109/TELFOR51502.2020.9306548
- Filjar, R, Weintrit, A, Iliev, T, Malčić, G, Jukić, O, Sikirica, N. (2020). Predictive Model of Total Electron Content during Moderately Disturbed Geomagnetic Conditions for GNSS Positioning Performance Improvement. Proc FUSION2020, 256-262. Pretoria, South Africa. Doi: https://doi.org/10.23919/FUSION45008.2020.9190264
- Filić, M, Filjar, R. (2019). On correlation between SID monitor and GPS-derived TEC observations during a massive ionospheric storm development. Student Paper Competition Award at URSI AP-RASC 2019 Meeting. New Delhi, India. doi: 10.23919/URSI AP-RASC.2019.8738664
- Filjar, R. (2019). On suitability of massive GNSS pseudorange data for GNSS positioning performance studies. Proc of 12th Baška GNSS Conference, 7 ... 27. Baška, Krk Island, Croatia. Available at: https://bit.ly/2T1pOeA

## 9th Interference Detection and Mitigation Workshop, Vienna, Austria, 24th August, 2021

GNSS ionospheric effects mitigation using the statistical learning-based method embedded in the position estimation process (R Filjar, Croatia)

### Reference (conference papers)

- Filić, M, Filjar, R. (2018). Modelling the Relation between GNSS Positioning Performance Degradation, and Space Weather and Ionospheric Conditions using RReliefF Features Selection. Proc of 31st International Technical Meeting ION GNSS+ 2018, 1999-2006. Miami, FL. Doi: https://doi.org/10.33012/2018.16016
- Filić, M, Filjar, R. (2018). Smartphone GNSS positioning performance improvements through utilisation of Google Location API. Proc of 41 st International Convention MIPRO/CTI, 507-510. Opatija, Croatia. doi: 10.23919/MIPRO.2018.8400087
- Filić, M, Grubišić, L, Filjar, R. (2018). Improvement of standard GPS position estimation algorithm through utilization of Weighted Least-Square approach. Proc of 11th Annual Baška GNSS Conference, 7-19. Baška, Krk Island, Croatia. Available at: https://www.pfri.uniri.hr/web/hr/dokumenti/zbornici-gnss/2018-GNSS-11.pdf
- Filić, M, Weng, J, Filjar, R. (2018). A comparative study of forecasting methods for space weather-caused GNSS positioning performance degradation. Proc of 11th Annual Baška GNSS Conference, 31-45. Baška, Krk Island, Croatia. Available: at: https://www.pfri.uniri.hr/web/hr/dokumenti/zbornici-gnss/2018-GNSS-11.pdf
- Filjar, R, Filić, M, Mirmakhmudov, E. (2018). Categorisation of space weather and GNSS positioning quality indicators for estimation of GNSS positioning quality degradation. Proc of 11<sup>th</sup> Annual Baška GNSS Conference, 63-75. Baška, Krk Island, Croatia. Available: https://www.pfri.uniri.hr/web/hr/dokumenti/zbornici-gnss/2018-GNSS-11.pdf

APPRECIATE YOUR ATTENTION.

MAY YOU STAY WELL AND SAFE!

Prof Renato Filjar, PhD FRIN
Faculty of Engineering, University of Rijeka, Croatia, and
Krapina University of Applied Sciences, Croatia
E-mail: renato.filjar@gmail.com