

Forest Service National Remote Sensing Program

Civil GPS Service Interface Committee (CGSIC) Fall 2020 Meeting September 21, 2020

Everett A. Kinkley

National Remote Sensing Program Manager USDA Forest Service

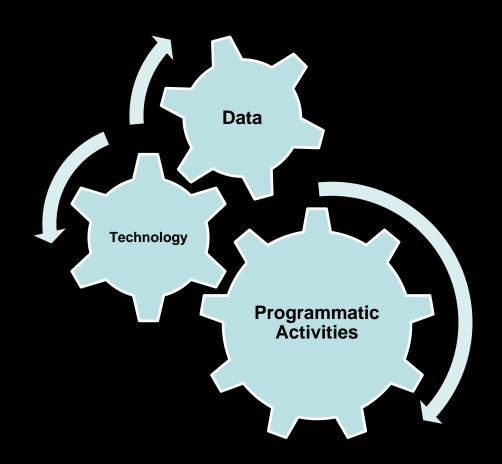
The National Remote Sensing Program

The National Remote Sensing Program provides critical subject matter expertise in the field of remote sensing to a wide range of agency business areas in the Forest Service.

Strategically, the position provides remote sensing leadership and direction to the Geospatial Management Office, Fire, Forest Health, Law Enforcement, and the Forest Service region officess and field units.



The National Remote Sensing Program



The basic pieces – working together



Programmatic Activities

- Work closely with Geospatial Technology Applications Center (GTAC) and Program Leads at GTAC on national remote sensing issues and opportunities. Provide leadership, guidance and support.
- Work with business areas within the Forest Service to gain a full understanding of geospatial information needs followed by developed requirements.
- Provide leadership to regional remote sensing coordinators - Coordinate and moderate special topics calls where appropriate.
- Partnerships Cultivate internal and external partners on initiatives of mutual interest & benefit



Technology - Examples

- UAS Fully participate in national conversation on the utility and application of Unmanned Aircraft Systems to support Forest Service mission needs.
- LIDAR Lead discussion and direction on LiDAR contracting, acquisition, training, data management, etc.
- EO/IR Sensors Hosted on satellites, aircraft platforms, and UAS
- GPS / GNSS Keep Forest Service and USDA apprised of developments, concerns and notices relating to the GPS utility.



Technology – Unmanned Aircraft Systems

A menagerie of UAVs

As drones go domestic, both the models and the missions are multiplying.

GLOBAL HAWK

Used by: NASA
Used for: Tracking
hurricanes and studying
signs of climate change.

PREDATOR

Used by: DHS, NASA
Used for: Border patrol and wildfire mapping.



BAT

Used by: USDA Used for: Digital imagery to monitor rangeland vegetation.



DRAGON EYE

Used by: NASA Used for: Aerial mapping and in situ gas sampling.



Used by: DOE, USGS, NASA Used for: Monitoring land change, wildfire mapping and general research.



Used by: USGS
Used for: Monitoring
Fukushima radiation
emissions and
environmental
mapping.



Technology – UAS Application Areas

- Wildfire
 - Near real-time, high resolution fire detection and characterization
 - Tactical scale imagery and geospatial mapping/visualization products
- Resource Management
 - General remote sensing hi res imagery, LiDAR and others....
 - Forest inventory
 - Resource mapping (fuels, forest health, etc.)
 - Rangeland Monitoring (grazing permits)
- Law Enforcement & Investigations
 - Detection/mapping of illegal activities on Federal Lands
- Precision Agriculture
 - Mapping and managing cropland



UAS PLATFORM





A higher order data collection tool.

Technology – Lidar: Light Detection And Ranging

- What is Lidar?
- What makes lidar unique?
- Are all lidar data of equal quality?
- What is the status of lidar in the FS?
- Partnering opportunities and issues...

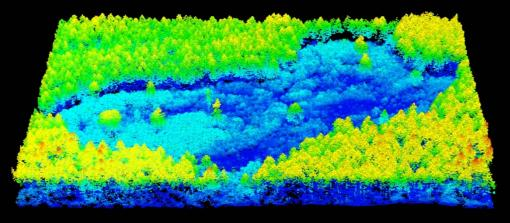


Figure 1: a color-coded (by height) LIDAR image.



Technology - LIDAR Use in Forest Service


LIDAR plays an important role for the Forest Service in two categories: vegetation classification and mapping and topographic analysis: Some important applications include:

- Vegetation Mapping
 - Forest inventories
 - Wildland Fuel Assessments
 - Wildlife habitat assessments
 - Monitoring canopy change
- Topographic Mapping
 - Engineering
 - Floodplain watershed mapping and flood risk assessment
 - Landslide hazard assessment
 - Stream channel mapping Geological mapping



1 Meter vs 1/9 arc-sec DEM at full resolution





Digital Aerial Sketchmapping



DIGITAL AERIAL SKETCHMAPPING SYSTEM

PROVIDING TECHNOLOGY FOR FOREST HEALTH PROTECTION

Aerial sketchmapping is the geo-location of features on the ground as observed from an aerial platform and the subsequent recording of these features on maps or photographs. Forest health surveys are conducted each year over much of the U.S. by trained aerial observers to locate and map insect, disease, and other forest disturbance. Historically, the observer maps and attributes areas of disturbance on paper maps. The information is later transcribed and digitized for use by land managers in geographic information systems.

FHTET, in cooperation with the **Remote Sensing Applications Center (RSAC)**, and the Federal and State aerial survey communities have developed a **Digital Aerial Sketchmapping System** that provides for the direct recording of sketched features on a moving map display into a GIS environment.



Digital Aerial Sketchmapping System in single-engine Cessna aircraft



Digital Aerial Sketchmapping

The Digital Aerial Sketchmapping System offers several advantages over conventional paper maps.

- Relieves the surveyor of having to track aircraft position, allowing more time to observe and map damage.
- Wide array of base map options that may lead to more accurate mapping of features.
- Data available for immediate use in a GIS environment
- Data easily downloaded to GPS units for field checking or management action.

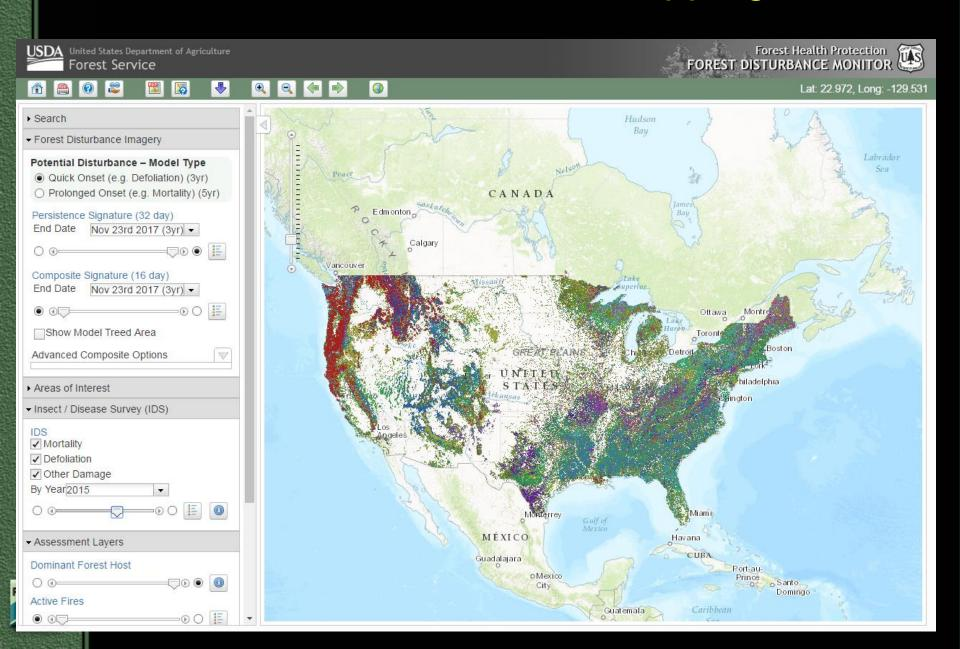


Digital Aerial Sketchmapping





Forest Disturbance Mapping



Using High Resolution Satellite Imagery Early Detection of Mountain Pine Beetle


- Objective: Determine the feasibility of identifying MPB-infested trees prior to the onset of visual symptoms of stress using WorldView-2 imagery
 - Retrospective analysis (Jewel Cave)
 - Live test (Buck Mountain)
 - Develop protocol to map red trees (if early detection fails)





Mapping Red-attack Trees

- SPOT 6 and Aerial Photography
 - eCognition software used to find and segment affected stands





Hi-Resolution Classification

Ecosystem Analysis



Applications





· min 25

Carbon Storage & Sequestration

UFORE Model (local)

Stormwater Calculations

Curve Numbers

Runoff VolumeEconomic Values

GeoCarbon (regional)

Air & Water Pollution

- UFORE Model
- · L-THIA Model

Ancillary Data On of Periods (ch. 1911)

Scenario Modeling

· Green & Gray Infrastructure



In Closing

Every one of the processes and activities shown in this presentation is critically dependent on a reliable and precise global positioning system.







RSAC

Everett Kinkley

National Remote Sensing Program Manager

Everett.hinkley@usda.gov

work cell: 801-455-8764