Maintaining Spatial Data Accuracy in an Increasingly Space-based National Park Service

Neil Winn
GIS Specialist
National Park Service
Assateague Island National Seashore/
Resource Information Services Division

Our Mission

"....to conserve the scenery and the natural and historic objects and the wild life therein and to provide for the enjoyment of the same in such manner and by such means as will leave them

unimpaired for the enjoyment of future generations."

1916 NPS Organic Act

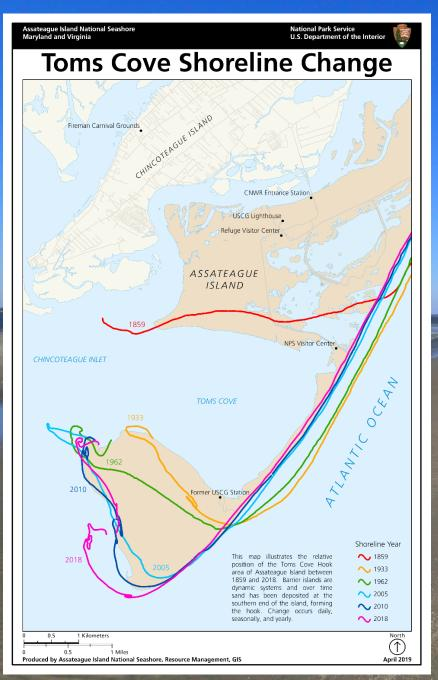


Golden Gate National Recreation Area - California

Presentation Overview

- Importance of Data Accuracy
 - 3 examples
 - Assateague Island NS, Saguaro NP, Cape Hatteras NS
- Reliance on GPS, Productivity with GNSS
- A Complex Future





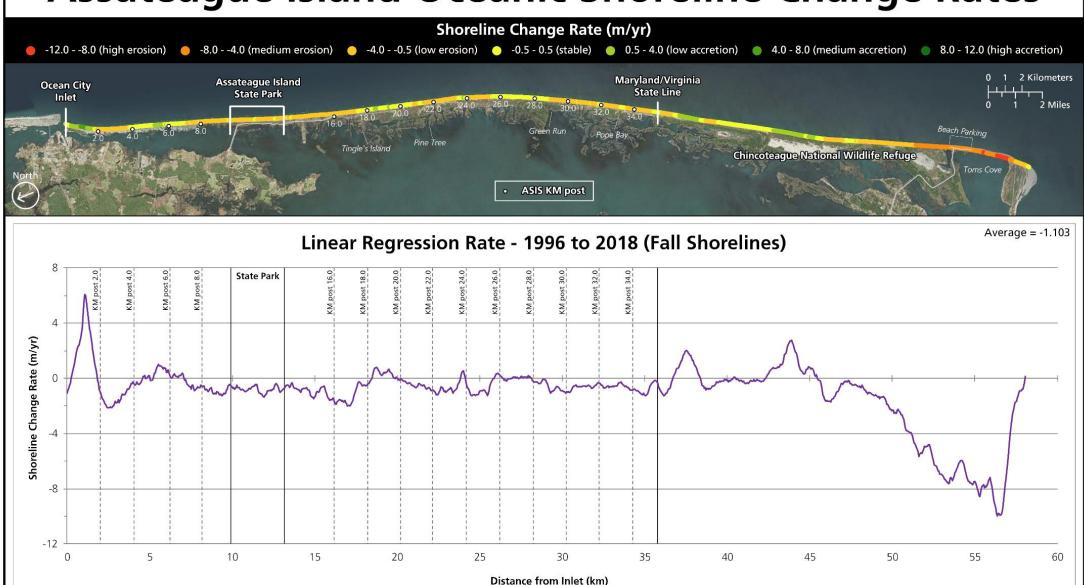
Assateague Island NS Shoreline Monitoring

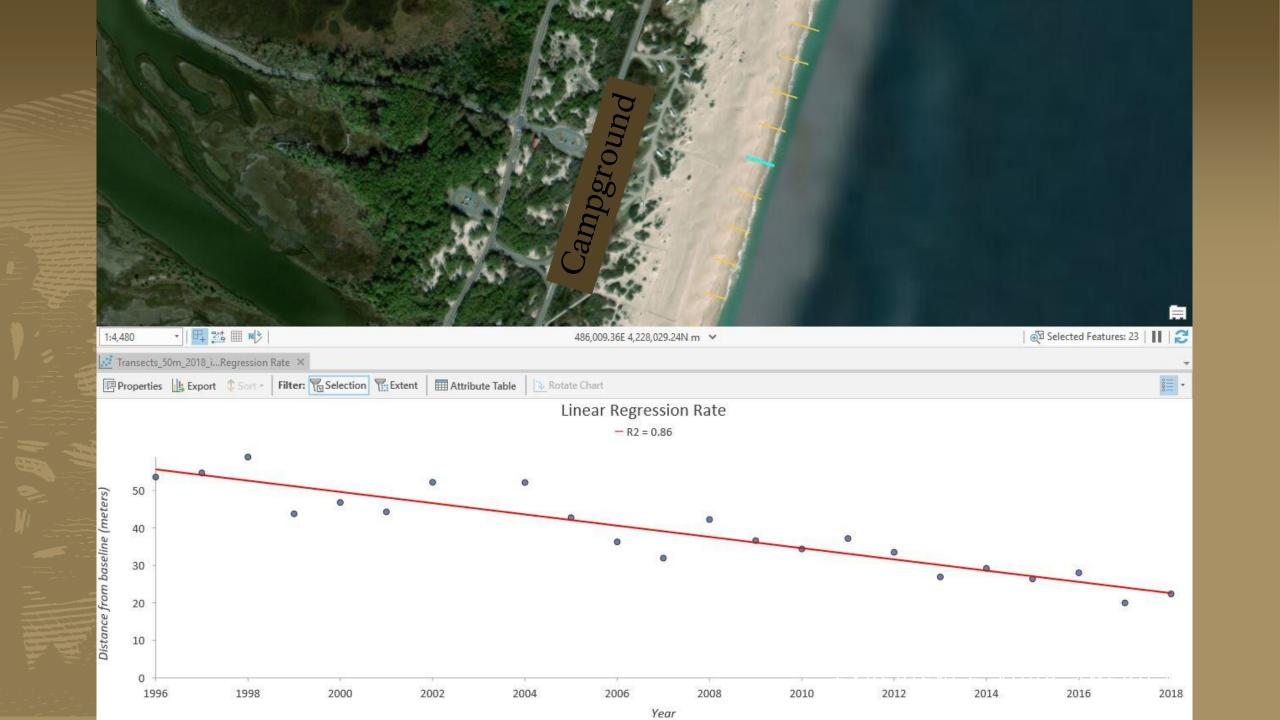


Produced by Assateague Island National Seashore, Resource Management, GIS

March 2019

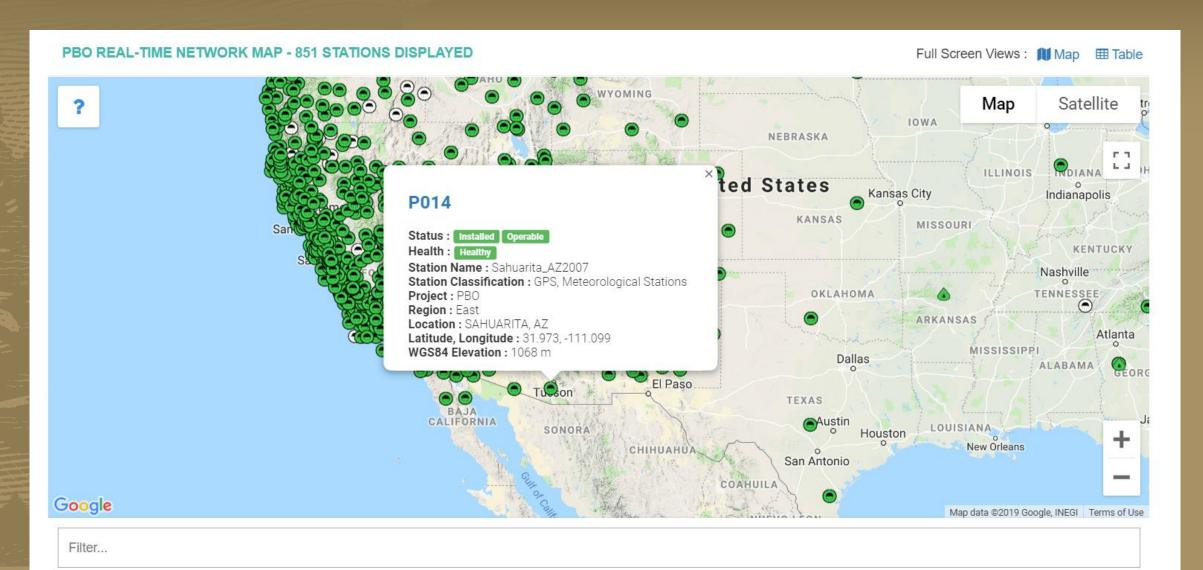
Assateague Island Oceanic Shoreline Change Rates







Saguaro National Park: Vegetation Monitoring



Saguaro National Park: Vegetation Monitoring



NGS OPUS SOLUTION REPORT

All computed coordinate accuracies are listed as peak-to-peak values.

For additional information: https://www.ngs.noaa.gov/OPUS/about.jsp#accuracy

USER: lauren_kramer@nps.gov
DATE: February 12, 2019
RINEX FILE: log0043o.19o
TIME: 21:33:33 UTC

 SOFTWARE: page5 1603.24 master91.pl 160321
 START: 2019/02/12 14:56:00

 EPHEMERIS: igu20402.eph [ultra-rapid]
 STOP: 2019/02/12 17:28:00

 NAV FILE: brdc0430.19n
 OBS USED: 8484 / 8733 : 97%

 ANT NAME: JAVTRIUMPH_2A NONE
 # FIXED AMB: 49 / 50 : 98%

ARP HEIGHT: 2.025 OVERALL RMS: 0.014(m)

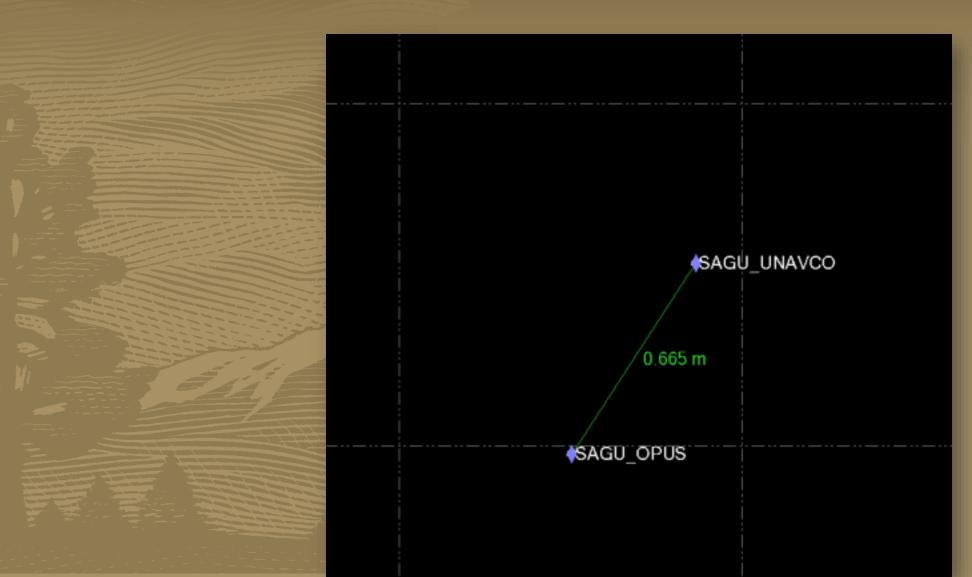
REF FRAME: NAD_83(2011)(EPOCH:2010.0000) IGS08 (EPOCH:2019.1169)

X: -1913485.944(m) 0.018(m) -1913486.804(m) 0.018(m) Y: -5054189.902(m) 0.037(m) -5054188.521(m) 0.037(m) Z: 3377740.383(m) 0.018(m) 3377740.210(m) 0.018(m)

LAT: 32 10 44.64624 0.006(m) 32 10 44.65852 0.006(m)
E LON: 249 15 49.08676 0.004(m) 249 15 49.03740 0.004(m)
W LON: 110 44 10.91324 0.004(m) 110 44 10.96260 0.004(m)
EL HGT: 912.682(m) 0.045(m) 911.754(m) 0.045(m)

ORTHO HGT: 941.220(m) 0.052(m) [NAVD88 (Computed using GEOID12B)]

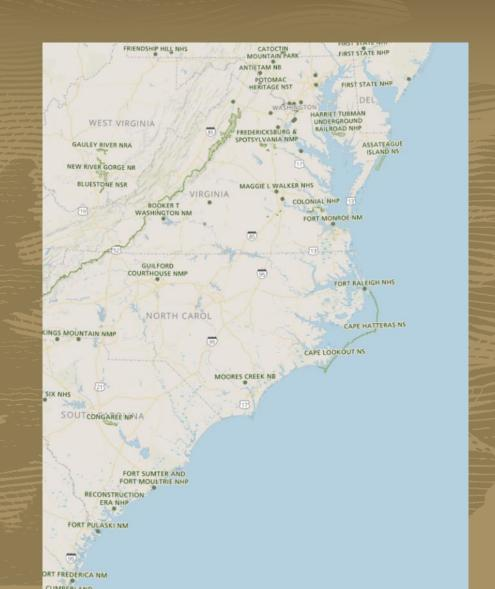
Saguaro National Park: Vegetation Monitoring

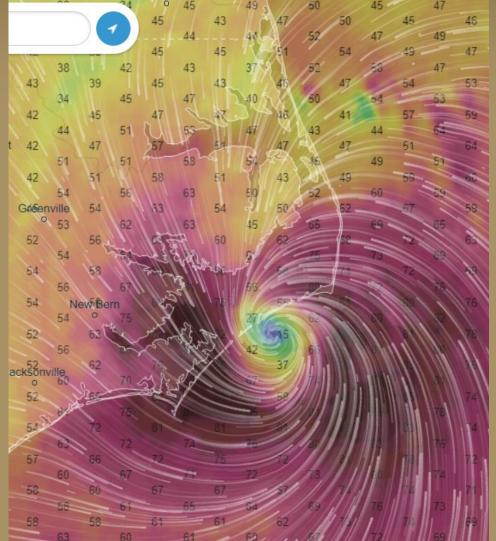


Cape Hatteras NS: Building Elevations

Hurricane Dorian September 6, 2019 8:00am ET

Ventusky.com





Cape Hatteras NS: Building Elevations

Shared Solution

PID: BBDL50 Designation: 2587 A 2006 Stamping: 2587 A 2006

Stability: Monument will probably hold position well Setting: Stainless steel rod in sleeve (10FT+ or 3.048M+)

Description: THE BENCHMARK IS LOCATED ON THE MARINA PROPERTY SSE OF THE OREGON INLET FISHING CENTER. THE BENCH MARK DATUM POINT IS THE TOP OF A STAINLESS STEEL ROD DRIVEN 84 FT (25.6 M) TO REFUSAL AND ENCASED IN A 3 FT (0.9 M) SLEEVE

WITH A CONCRETE KICK BLOCK, 3.5 M (11.5 FT) WEST OF THE FACE OF THE YAUCHT BASIN BULK HEAD, 1.0 M (3.3 FT) SSW OF A 3 FT (0.9 M) X 2.5 FT (0.8 M) CONCRETE WINDBIRD PAD, 0.22 M (0.72

FT) EAST OF THE WITNESS POST.

Observed: 2014-03-11T17:25:00Z Source: OPUS - page5 1209.04



Close-up View

CONTRIBUTED BY

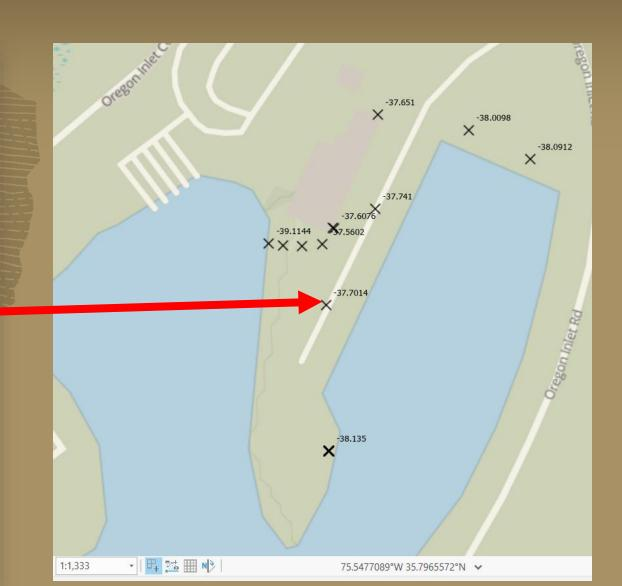
matthew.r.forres

Center for Operational Oceanographic Products and Services




Horizon View






Managing Position Accuracy

Assateague Island National Seashore - Maryland



Datum Conversion Source: HTDP



Reliance on GPS: OPUS Survey Control



NGS OPUS SOLUTION REPORT

All computed coordinate accuracies are listed as peak-to-peak values.

For additional information: https://www.ngs.noaa.gov/OPUS/about.jsp#accuracy

USER: <u>neil_winn@nps.gov</u>

RINEX FILE: 0241153s.17o

DATE: June 15, 2017

TIME: 16:09:42 UTC

SOFTWARE: page5 1603.24 <u>master90.pl</u> 160321 START: 2017/06/02 18:38:00

EPHEMERIS: igr19515.eph [rapid] STOP: 2017/06/03 17:55:00

NAV FILE: brdc1530.17n OBS USED: 59086 / 61782 : 96%

ANT NAME: TRMR10 NONE #FIXED AMB: 197 / 217 : 91%

ARP HEIGHT: 1.7 OVERALL RMS: 0.017(m)

REF FRAME: NAD_83(2011)(EPOCH:2010.0000) IGS08 (EPOCH:2017.4199)

X: -719099.726(m) 0.006(m) -719100.534(m) 0.006(m)
Y: -5618584.924(m) 0.013(m) -5618583.427(m) 0.013(m)
Z: 2921850.552(m) 0.011(m) 2921850.342(m) 0.011(m)

LAT: 27 26 34.59894 0.015(m) 27 26 34.61359 0.015(m)

E LON: 262 42 23.75194 0.008(m) 262 42 23.71583 0.008(m)

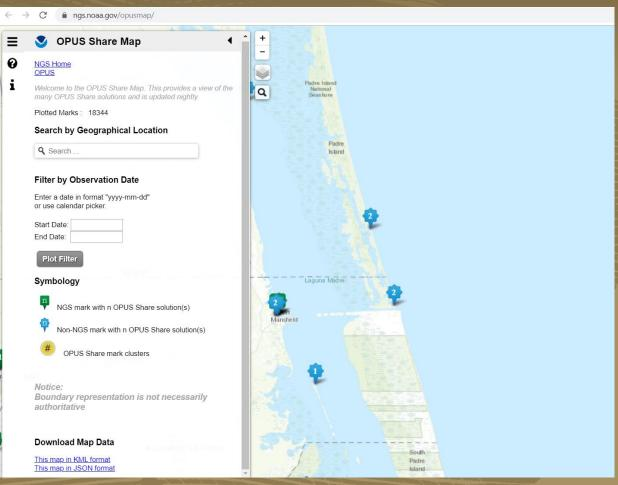
W LON: 97 17 36.24806 0.008(m) 97 17 36.28417 0.008(m)

EL HGT: -22.207(m) 0.006(m) -23.530(m) 0.006(m)

ORTHO HGT: 3.346(m) 0.016(m) [NAVD88 (Computed using GEOID12B)]

Padre Island National Seashore - Texas

Reliance on GPS: Survey Control



https://ngs.noaa.gov/opusmap

PID: SZ0042 Designation: LOOKOUT Stamping: LOOKOUT 1938

Stability: Most reliable; expected to hold position well

Setting: In rock outcrop or ledge

Mark G Condition:

Description: Benchmark is located directly east from the southeast corner leg of Ojibway tower, approximately 70 meters away. The benchmark is on an open rock

ridge, and north of said ridge is a small spruce cluster. Marker can be found 15 meters south of the southern-most spruce.

Stamping reads "Lookout 1938".

Observed: 2017-07-26T14:13:00Z Source: OPUS - page5 1603.24 See Also 2017-07-26

POISTURAL TO A STATE OF THE STA

Close-up View

REF_FRAME: NAD_83(2011) EPOCH: 2010.0000 SOURCE: NAVD88 (Computed using GEOID12B) UNITS: m SET PROFILE DETAILS

LAT: 48° 6′ 30.74033″ ± 0.010 m LON: -88° 36′ 23.17450″ ± 0.003 m

ELL HT: 310.317 ± 0.022 m

 $X: 103771.587 \pm 0.003 \text{ m}$ $Y: -4265686.607 \pm 0.007 \text{ m}$

Z: 4725174.302 ± 0.022 m **ORTHO HT:** 345.301 ± 0.039 m UTM 16 SPC 2111(MI N)

NORTHING: 5329612.056m 370859.944m EASTING: 380420.249m 7880329.445m

CONVERGENCE: -1.19599073° -1.16111675°
POINT SCALE: 0.99977570 1.00041350
COMBINED FACTOR: 0.99972708 1.00036485

CONTRIBUTED BY

lynette_potvin


National Park Service

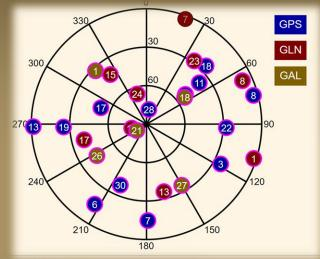




Productivity Improved with GNSS

Death Valley National Park (Devil's Hole) - Nevada







Jean Lafitte National Historical Park and Preserve - Louisiana





Field Spatial Data Collection: A Complex Roadmap

- Increasingly Diverse Field Equipment
- Accuracy as a Service
- Dual-frequency GNSS in a smartphone
 - Four available as of May 2019



Neil Winn National Park Service Assateague Island National Seashore/ Resource Information Services Division

Email: neil_winn@nps.gov