SPACE-BASED POSITIONING NAVIGATION & TIMING

NATIONAL COORDINATION OFFICE

U.S. Space-Based Positioning, Navigation and Timing (PNT) Policy Update

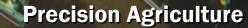
55th Civil GPS Service Interface Committee Meeting

Tampa, Florida

Harold W. Martin III Director National Coordination Office

UNCLASSIFIED

GPS Enables a Diverse Array of Applications



Intelligent Vehicles



Space Applications

Transit Operations





Surveying and Mapping

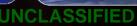






Shipping









- GPS is a constellation of satellites that uses radio frequencies to provide users with precise positioning, navigation, and timing (PNT) services
 - Global coverage, 24 hours a day, all weather conditions
- It's Free to use! No direct fees for GPS services
- GPS cannot track you
- Best performing global navigation system in existence: More accurate than GLONASS, Galileo, or BeiDou – and GPS keeps getting better
- Congressional support for GPS Modernization will keep GPS in the lead

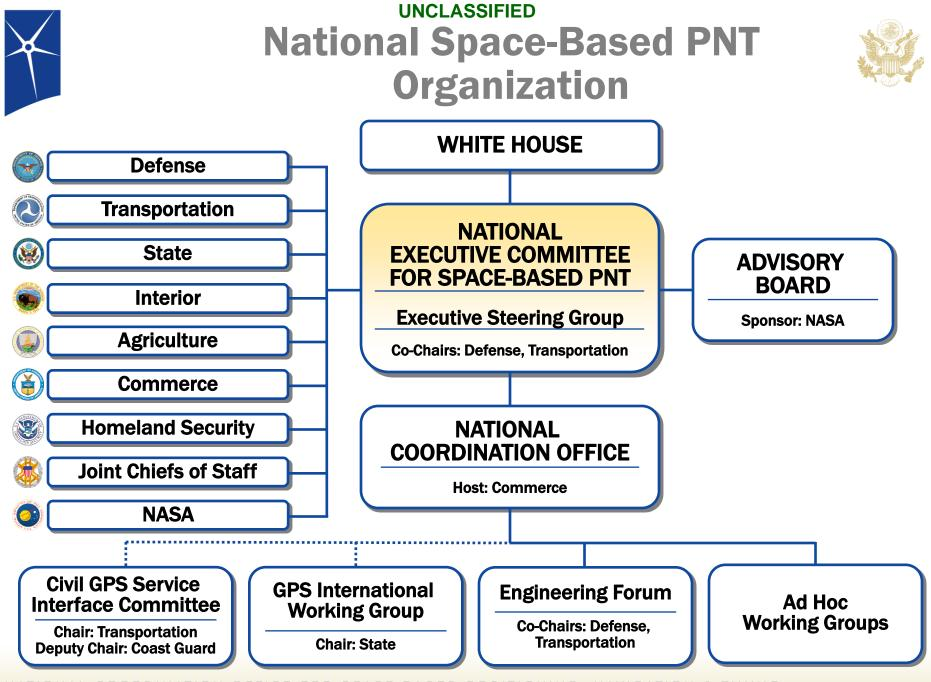
GPS must continue to be the most accurate, capable, and reliable global navigation system

U.S. Policy



The U.S. must maintain its leadership in the service, provision and use of Global Navigation Satellite Systems (GNSS)

- Continuous, worldwide, free of direct user fees
- Encourage compatibility and interoperability with foreign GNSS services and promote transparency in civil service provisioning
- Operate and maintain constellation to satisfy civil and national security needs
 - Foreign PNT services may be used to augment and strengthen the resiliency of GPS
- Invest in domestic capabilities and support international activities to detect, mitigate and increase resiliency to harmful interference



NATIONAL COORDINATION OFFICE FOR SPACE-BASED POSITIONING, NAVIGATION & TIMING

UNCLASSIFIED





Complementary PNT

- EXCOM looked at need for complement to GPS
 - Assessment driven by many factors: from policy to technology
 - U.S. coverage for GPS outage from natural or manmade events
- Current Activity: Identify and assess alternatives
 - Assessed a broad mix of terrestrial RF and autonomous PNT technologies
- Decision timeline: No earlier than summer 2015
 - Supports FY17 investment decisions
- Public stakeholder comments obtained by Federal Register Notice



ing, Navigation, and Timing (PNT)

tion Office for Space-Based INT, a central resource mment for GPS policy information. For more inform

> in-pivement in legislative off of defense, transportation, at

resolutions, privately, and many other aspects of

e affairs that are pe

Launch Success for 10th GPS IIF Satellite

ALL PROPERTY.

robustness. Video and more at GPS.gov

On July 15, the Air Force successfully launched the tenth satellite in the Block IIF series of modernized GPS spacecraft. It will spend several weeks in oheck-out before entering service. The GPS IIF satellites feature new clocks, new civil and military signals, and other upgrades for enhanced accuracy and

and source post pow/compress.

Thank You!

UNCLASSIFIED





"GPS Bulletin" Newsletter published by NCO
Anyone can subscribe or get back issues

Contact Information: National Coordination Office for Space-Based PNT 1401 Constitution Ave, NW – Room 2518 Washington, DC 20230 Phone: (202) 482-5809 www.gps.gov

GPS: Continuous improvement, predictable, dependable performance