Surveying, Mapping and Geosciences Session Monday 8 September 1400-1730h EDT

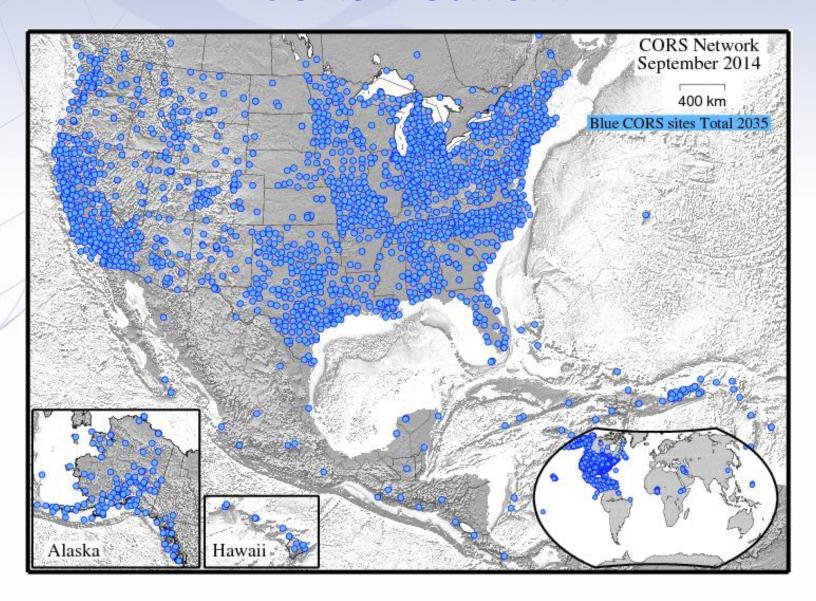
- 1400h: CORS Status Giovanni Sella and Francine Coloma NOAA-NGS
- 1415h: OPUS Updates and Future Geometric Datum Joe Evjen NOAA-NGS
- 1435h: The eGPS RTN History and Lessons Learned Lonnie Sears eGPS
- 1455h: Florida Permanent Reference Network (FPRN): State of the Network - Ron Hanson - Florida Department of Transportation
- 1520h: BREAK
- 1540h: Gulf Coast Subsidence and Greenland Melting: The Role of Satellite Geodesy in Sea Level Rise Studies **Tim Dixon** University of South Florida
- 1600h: Earthquake cycle in Nicoya peninsula Costa Rica Nich Voss and Rocco Malservisi University of South Florida University of South Florida
- 1620h: NRCANs' Precise Point Positioning (PPP) Service Ken MacLeod -NRCAN
- 1700h: General Questions

CORS Status September 2014

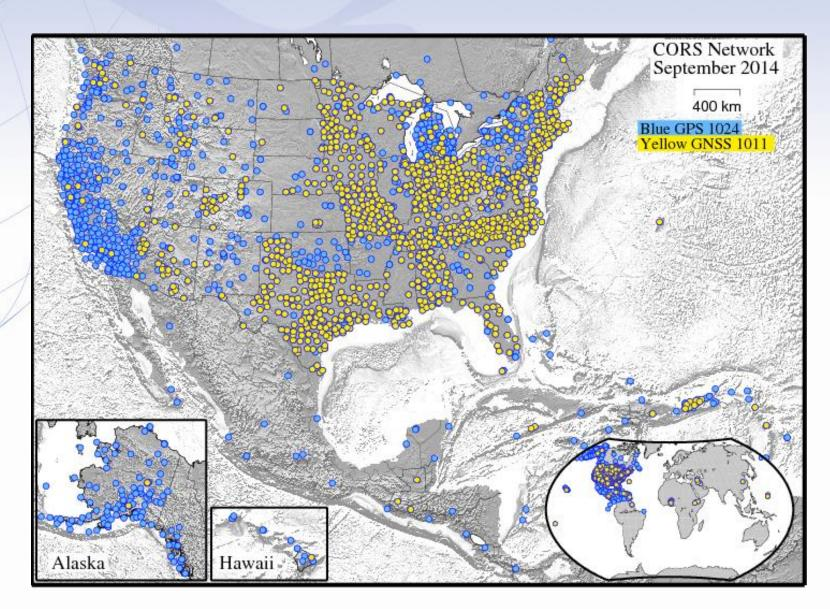
Giovanni Sella

CORS Program Manager giovanni.sella@noaa.gov

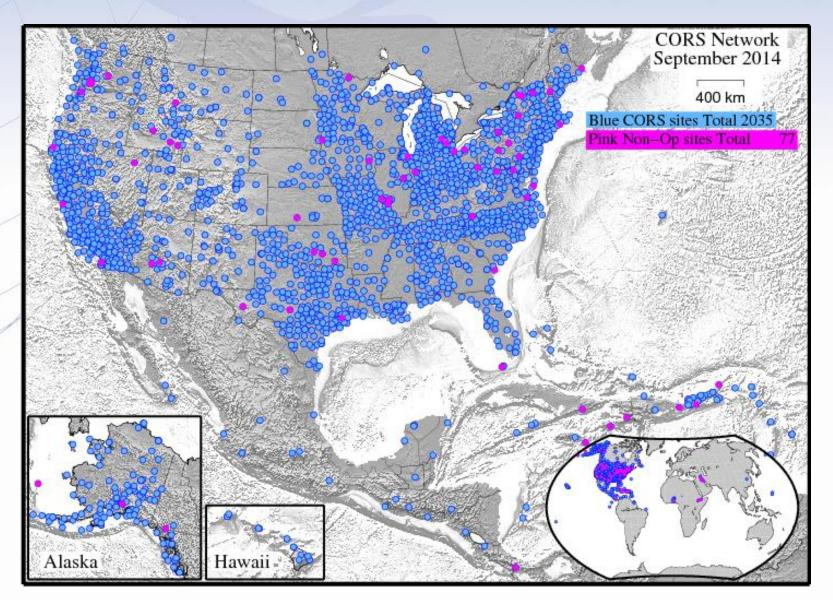
CORS Network



GPS vs GPS+GLONASS



Operational vs 30 days no data



Updates

- > 2014-Feb-03: Started release of GNSS data and updated UFCORS to 4.0
- > 2014-Apri-08: Completed release of all GNSS from 2007-250-present
- > 2014-Apr-11: Updated UFCORS for GPS only users who have software that cannot read L2C and L5
- Suidelines Updated 1 Jan 2013 min 70km (total sites added FY14 ~90)

NGS CORS data archive of "at sampling data" hosted by National Geophysical Data Center/CLASS

Francine Coloma

NOAA affiliate,

University of CO/Cooperative Institute for Research in Environmental Sciences (CIRES)
francine.coloma@noaa.gov



CORS archive holdings

- CORS data from 1994 30 days before current day
- At-sampling data of RINEX files (where available) starting 2004
- Binary data for select CORS sites (FAA, USCG, NOAA)
- GNSS holdings starting 2014 January 01
- Now accessible online from NOAA's CLASS interface
 - Extraction from tape library delivery can take a week or more



