53rd CGSIC Meeting - Timing Subcommittee

Nashville, Tennessee, 16 September 2013

Chair: Włodzimierz Lewandowski, BIPM Co-Chair: Victor Zhang, NIST

09:00 Introduction – *Włodzimierz Lewandowski, BIPM, presented by Victor Zhang*

- 09:30 Report from NIST Victor Zhang, NIST
- 10:00 Report from USNO Demetrios Matsakis, USNO
- **10:30 Coffee Break**
- 11:00 Galileo IOV System Time Status Joerg Hahn, ESA, given by Demetrios Matsakis
- 11:20 Time and Navigation Exhibition at the Smithsonian: Report on Opening - Andrew Johnston, National Museum of American History
- 11:40 Update on ITU-R agenda related to time scales Joe White, NRL
- **12:00 Discussion**
- 12:30 Session End







Bureau International des Poids et Mesures

News from the BIPM

Felicitas Arias, Włodzimierz Lewandowski

Time Department







1/36

Topics

 Improvement of the long term stability od EAL – new model for the clock frequency prediction
 Improvement of time transfer
 Rapid UTC





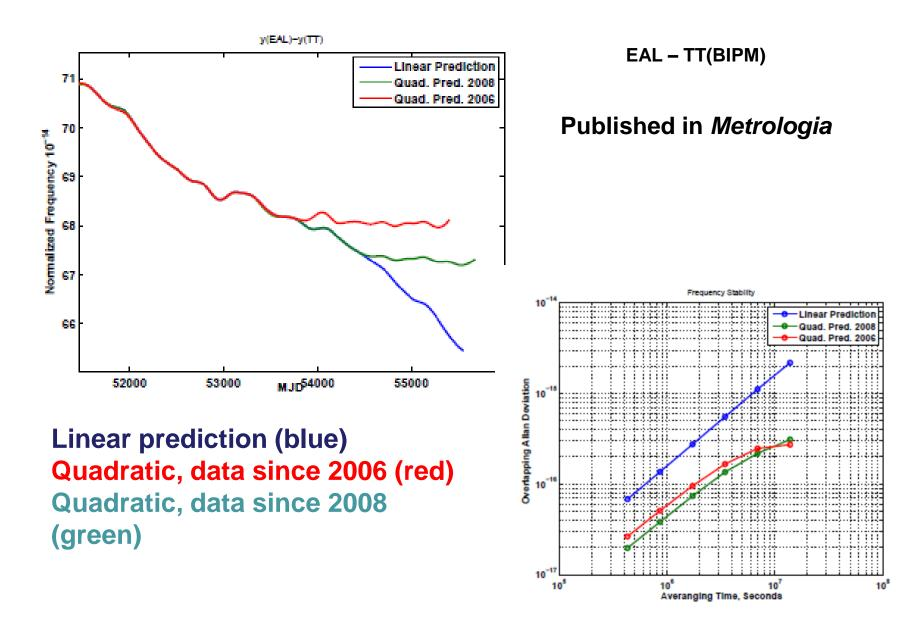
Drift of EAL, improving the long term stability

- ✓ EAL presented a drift of about +4 × 10^{-16} /□ month with respect to TT(BIPM);
- ✓ Strong monthly frequency corrections (see Section 3 *BIPM Circular T*) have shown little of not effect;
- ✓The algorithm (ALGOS) had a linear model for the clock frequency prediction
 - Well adapted when it was developed, with "young" Cs clocks, no H- masers, few primary frequency standards
 - ✓ 23% of the clocks in TAI are H-masers
 - ✓ The Cs are aging
 - About a dozen PFS report measurements, most of them Cs fountains

✓ A new model has been implemented and incorporated in ALGOS, with a parabolic model for all clocks.(Panfilo, Harmegnies, Tisserand). *Circular T* since August 2011 was calculated with the new model.











Time transfer

- ✓ GPS/GLONASS/TW data daily reported Only laboratories with non-adapted GPS receivers still send weekly files.
- All laboratories post data in specific ftp directories.
- ✓ Combined GPS/GLONASS and TWPPP links are routinely used in the calculation of UTC.
- New calibration system for GPS links, allowing maintenance of TW calibration.





Characteristics of UTCr

- Based on daily data reported (daily) by contributing laboratories
- –Weekly access to daily values of [UTCr-UTC(k)]
- Automatically generated weekly solution over four weeks of data (sliding solution)





Implementation of UTCr

- September 2011: UTC contributing laboratories have been invited to participate on a voluntary basis to a pilot experiment.
- January 2012: Pilot experiment started, with the target of reporting to the CCTF in September 2012.
- July 2013: Operational production of UTCr.





Impact of a rapid realization of UTC

- On UTC contributing laboratories:
 - More frequent assessing of the UTC(K) steering, and consequently better stability and accuracy of [UTC(k)];
 - Traceability to UTC will be enhanced.
- On users of UTC(K):
 - Access to a better "local" reference, and indirectly, better traceability to the UTC "global" reference.
- On GNSS:
 - Better synchronization of GNSS times to UTC, through improved UTC and UTC(k) predictions: case of UTC(USNO) for GPS, UTC(SU) for GLONASS, UTC(k) used in the generation of Galileo ST, BeiDou ST and Gagan ST.





Publication

Date 2012

SP

SU

TL

UME

(Boras)

(Moskva)

(Chung-Li)

USNO (Washington DC)

VSL (Delft)

(Gebze-Kocaeli)

UTCr_1211 2012 MARCH 21, 13h UTC

Oh UTC

The results in this page are established by the BIPM Time Department in the frame of the pilot experiment on a rapid UTC, UTCr. The computed values [UTCr-UTC(k)] are reported.

MAR 14 MAR 15 MAR 16

MAR 17

56003

-1.9

-2.3

-9.2

-18.4

-626.7

6747.7

-31.6

-16.5

3.8

37.5

49.0

3.2

-9.8

-6.3

-8.0

1074.2

-797.0

-672.4

-14.0

4.5

-4.7

-0.5

12.4

-4.0

-3.8

-5.8

7.4

0.3

2.7

-15.6

105.3

-1.5

4.5

-21.8

83.0

6.4

-6308.3

MAR 18

56004

-1.2

-5.7

-9.3

-17.1

-627.4

6762.6

-36.7

-12.5

4.0

43.8

50.8

-10.7

1090.9

-799.5

-5.2

-8.2

-13.6

3.8

-1.9

-24.5

-1.0

12.8

-4.6

-4.4

-2.0

-16.0

6.6

0.9

1.3

107.1

-1.5

4.6

-674.5

3.2

88.0

7.7

-6300.0

MAR 12 MAR 13

	Dace	2012 011 010	TIMIN 12	TIAK 15	TIME 11	TIAK 15	TIMIN 10				
		MJD	55998	55999	56000	56001	56002				
	Labor	Laboratory k [UTCr-UTC(k)]/r									
	AOS	(Borowiec)	-2.6	-2.4	-1.9	-1.3	-1.9				
- 40.00		(Wien)	11.9	11.3	10.3	6.5	0.4				
e 18:00			-6291.7	-6290.8	-6293.1	-6291.4	-6298.8				
	CH	(Bern)	-12.5	-12.3	-12.0	-10.9	-9.8				
	CNM	(Queretaro)	-13.8	-15.0	-15.5	-14.9	-17.3				
	CNMP	(Panama)	75.8	81.4	85.5	83.1	83.8				
	DTAG	(Frankfurt/M)		5.1	5.8	5.7	6.8				
	IFAG	(Wettzell)	-620.2	-619.1	-623.8	-627.3	-627.8				
	IGNA	(Buenos Aires)	6691.8	6700.6	6711.9	6724.6	6737.0				
	INTI	(Buenos Aires)	-26.4	-32.2	-32.6	-32.7	-32.5				
	IPQ	(Caparica)	-23.1	-29.1	-27.5	-24.7	-22.6				
	IT	(Torino)	1.2	2.3	2.6	3.0	3.4				
/Results/	KRIS	(Daejeon)	-8.3	-8.7	-9.4	-	-				
(NESUILS)	LT	(Vilnius)	42.4	39.1	32.9	35.0	30.1				
	MSL	(Lower Hutt)	67.0	61.2	55.3	-	-				
	NAO	(Mizusawa)	54.8	49.9	52.4	54.7	50.1				
	NICT	(Tokyo)	2.5	2.7	2.6	3.1	3.4				
	NIM	(Beijing)	-7.1	-7.5	-8.3	-8.9	-9.8				
	NIMT	(Pathumthani)	987.6	1008.5	1026.4	1042.7	1058.3				
	NIS	(Cairo)	-782.1	-784.0	-783.8	-786.8	-794.0				
	NIST	(Boulder)	-4.1	-5.0	-4.2	-3.9	-6.6				
	NMIJ	(Tsukuba)	-8.7	-8.4	-8.5	-8.2	-7.7				
	NMLS	(Sepang)	-664.4	-665.1	-667.1	-667.0	-670.4				
	NRC	(Ottawa)	-18.1	-14.2	-15.1	-13.9	-13.8				
	NTSC	(Lintong)	0.8	2.2	2.1	5.0	4.3				
	ONRJ	(Rio de Janeiro)	-12.3	-9.7	-6.9	-7.5	-7.8				
	OP	(Paris)	-24.5	-22.8	-23.7	-21.8	-21.4				
	ORB	(Bruxelles)	-0.4	-0.1	0.5	0.0	0.4				
	PL	(Warszawa)	15.8	16.5	18.1	16.1	15.0				
	PTB	(Braunschweig)	-3.2	-3.4	-3.6	-3.5	-4.0				
		(San Fernando)			-2.7	-3.1	-3.5				
	SCL	(Hong Kong)		11.5	5.2	5.5	2.8				
	SG	(Singapore)	9.6	9.3	7.5	7.8	7.8				

- Every Wednesday before 18:00 UTC
- on
- ftp://tai.bipm.org/UTCr/Results/

These results should not be used as a prediction of UTC.

-15.7

1.4

6.4

103.3

-0.7

10.0

UTC remains available from the monthly Circular T at

(http://www.bipm.org/jsp/en/TimeFtp.jsp?TypePub=publication).

The BIPM retains full internationally protected copyright of these results. The BIPM declines all liability in the event of improper use of these results.

-15.6

100.2

-1.1

8.1

1.2

6.5

-15.5

104.3

-1.2

3.6

2.0

5.5

-15.6

109.5

-1.3

3.2

2.2

4.9

-15.5

107.7

-1.5

4.4

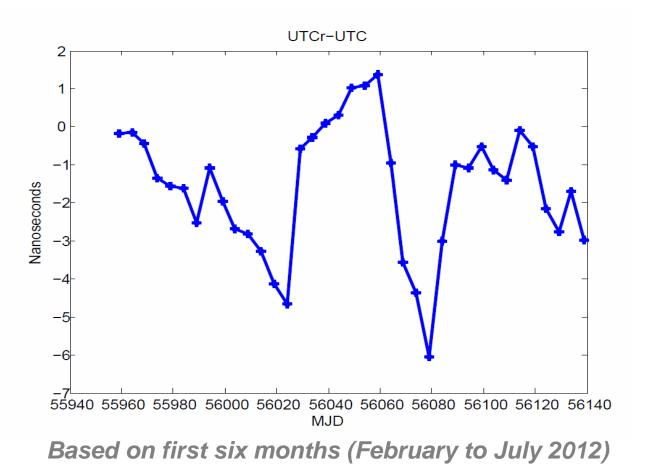
0.6

4.2





Comparisons between UTCr and UTC (1): results





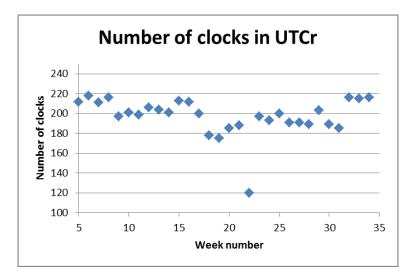


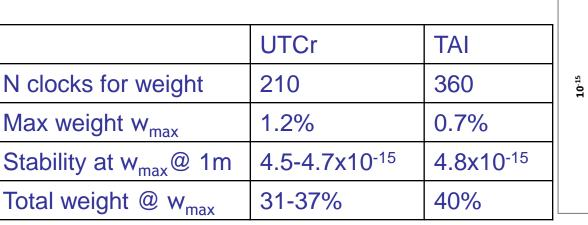
Comparisons between UTCr and UTC (2) : clocks

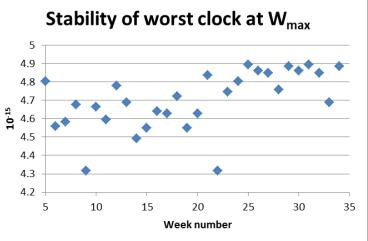
•Comparing the clock populations and statistics for UTCr and UTC over six months: Some 60% of the TAI clocks are in UTCr Maximum weight w_{max} has been kept as 2.5/Nclocks

Slightly less clocks (in proportion) reach w_{max} in UTCr

Globally same behavior with 60% of the clocks => UTCr 20% less stable than UTC?















CCTF WG on TWSTFT 25 years of history

W. Lewandowski

Bureau International des Poids et Measures






CCTF WG on TWSTFT 25 years of history

- 1988 CCTF recommends TWSTFT
- 1989 1st meeting of BIPM ad-hoc WG at VSL
- 1993 1st meeting of CCTF WG at NPL
- 1995 ITU standard format for TWSTFT data
- 1999 1st TWSTFT link in TAI/UTC
- 2005 Europe-Asia link
- 2013 21st meeting in Taipei





Early History of TW 1960-1997



As a promising accurate time transfer technique, TWSTT started its experiments *earlier* than GNSS. -1960 Echo-I: One-way time transfer, not ideal due to the unknown propagation delays; -1962, Telstar: The first transatlantic two-way clock comparisons between USNO-NPL (US-UK) -1965 Relay II: The first transpacific two-way clock comparisons between USNO-RRL (US-Japan). The type A (u_A) and B (u_B) uncertainties were near 100 ns and 1000 ns respectively 1970s ATS-1, 1983 Intelsat-V: u_A reached 200 ps level.







Prof. Hartl Dieter Kirchner Wayne Hanson Terry Quinn Lester Veenstra Gerrit De Jong Jacques Azoubib Michito Imae Bill Klepczynski Wolfgang Schaefer







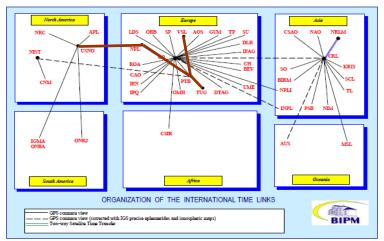


6th Meeting of the CCTF WG on TWSTFT 29-30 October 1998, San Fernando, Spain

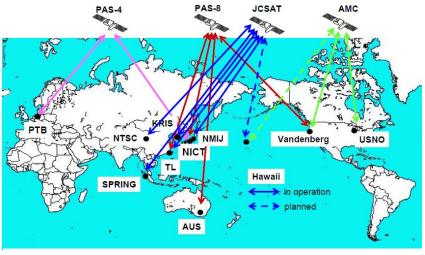


Ongoing 1999 – present

- ITU approved in 1995 the standard data format for TWSTFT;
- The first TWSTT link in UTC was TUG-PTB in Circular T139, Aug. 1999
- GPS therefore finished its solo role for UTC time link
- In 2000, there were four TW time links: TUG-PTB, VSL-PTB, NPL-PTB and USNO-NPL.



The international UTC time link network in 2000



TW links in/between Asia, Europe and America in 2005



TW's contribution to UTC/TAI in 2009

Lab	GPS	TW
AOS	GPS	тw
AUS	GPS	TW
СН	GPS	ТW
IT	GPS	TW
KRIS	GPS	TW
NICT	GPS	TW
NIM	GPS	TW
NIST	GPS	TW
NMIJ	GPS	TW
NPL	GPS	TW
NTSC	GPS	TW
OP	GPS	TW
PTB	GPS	TW
ROA	GPS	TW
SG	GPS	TW
<u>SP</u>	GPS	TW
TL	GPS	TW
USNO	GPS	TW
VSL	GPS	TW

19 labs operate TW
28% over total 68 UTC labs
→ 13 used for UTC

→ They contribute to UTC/TAI with

- 253 clocks (71% of total)

- 88% of total clock weight

- 11/12 Primary Frequency Standards 91%

→→ important role





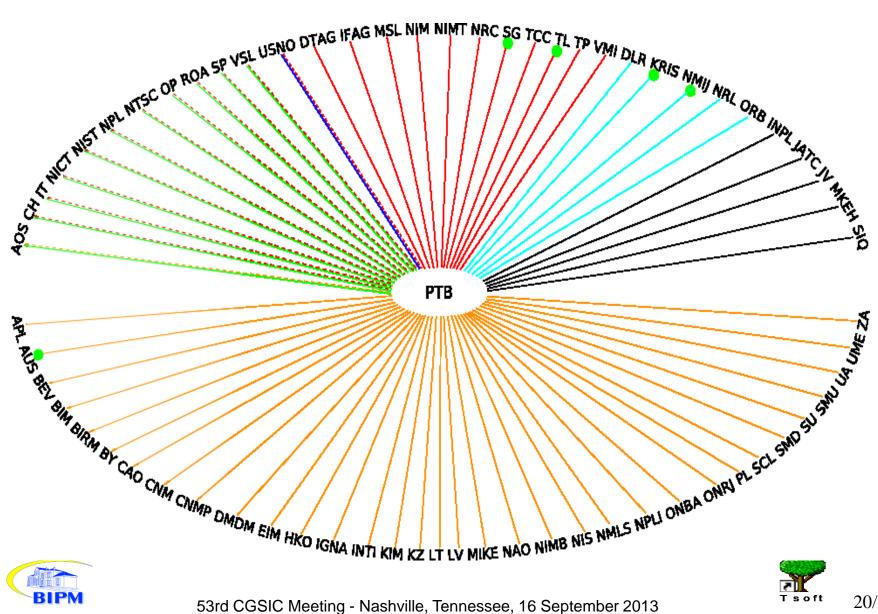
Methods now in use

		uA/ns	uB/ns
•	GPS C/A-code SCH	3.0	5.0
•	GPS C/A-code MCH	1.5	5.0
•	GPS/GLONASS (comb.	1.0	5.0
•	GPS P3	0.7	5.0
•	TW/GPS P3 (comb.)	0.7	5.0
•	GPS PPP	0.3	5.0
•	TWSTFT	0.5	1.0
•	TW/GPS PPP (comb.)	0.3	1.0
•	Fiber Optic	0.01	0.1





UTC time links

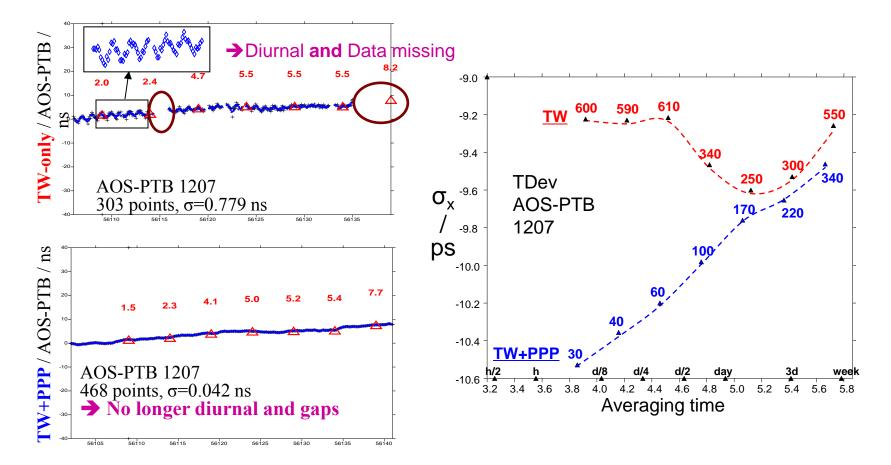


Major challenges





Diurnal



Combination of TW and GPS





Calibration

Mobile TW calibrators

The UTC links must be calibrated. Several calibration campaigns were organized in and between Europe, America and Asia.

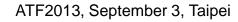




Calibration Period	Laboratories/campaigns						
May-June 2003	IT-PTB-IT						
July 2004	PTB-OP-NPL-VSL-PTB						
OctNov. 2005	PTB-SP-VSL-NPL-OP-IT-PTB						
May-June 2006	TUG-PTB-CH-TUG						
SeptOct. 2008	PTB-NPL-OP-IT-VSL-CH-TUG						
2012-2013	PTB,OP,SP,CH,AOS						









Europe-Asia link


The Europe-Asia transcontinental link between NICT and PTB was established in 2005.

Longest UTC TW baselines

Setup provided by NICT in late 2004

Installation of the Vertex 2.4 m antenna, outdoor and indoor hardware in 2005

Operation since 22 July 2005







Oncoming In the coming years ? 1/6

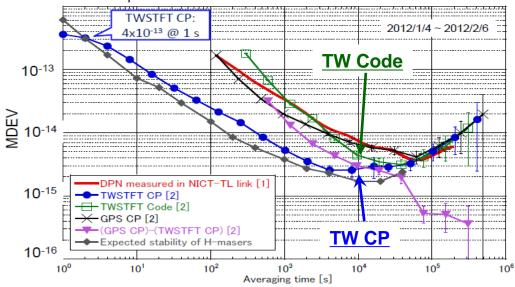
I. Use of TW DPN and Carrier phase

TWSTFT code is affected by noise and diurnals. Further improvements should come from other observables, such as the **DPN** dual pseudo-random noise and **Carrier Phase**.

- TW DPN allows doubly reducing the measurement uncertainty, in particular that from the diurnals
- TW CP is hundred times more precise than code, TW CP transfer may reach a stabilities of 0.1 ns in time and 10⁻¹⁶@1-day in frequency.

MDev of DPN, TW CP, TW code, GPS CP vs. a HM

• H-maser comparison in a 150-km baseline





Oncoming In the coming years ? 2/6 II. Optical Fibre - TWOTFT

- Long-term goal: Compare the optical clocks ~10⁻¹⁸@day
- More than 14 UTC laboratories actively involved
- Already operational UTC(AOS)-UTC(PL) by AGH
- Immediate Applications in UTC:
 - Validate the BIPM GNSS calibrator with $u_B \sim 200 \text{ ps}$
 - Validate the new GNSS and TWSTFT techniques

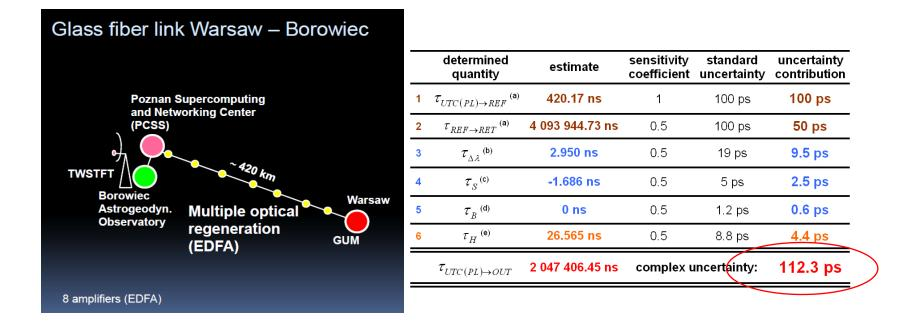
New challenges

- the theoretical issues
- the practical issues: data processing, format, programs ...





Oncoming In the coming years ? 3/6




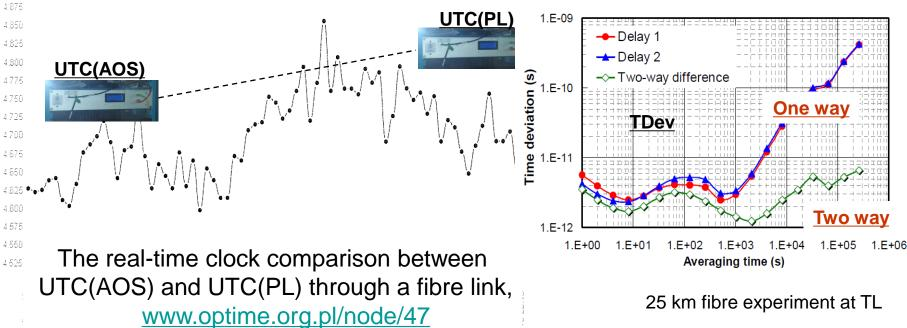
First Operational Optical Fibre Time Link 420 km between UTC Laboratories AOS-PL Combined uncertainty **112 ps**





Oncoming In the coming years ? 4/6









Oncoming In the coming years ? 5/6

Table 7.2 The first 25 lines of the proposed TW%TFT data file T%PTB56.150 in unit ns for delay and ps for statistical terms * tfptb56.150

*	FORMAT	01
*	LAB	PTB
*	REV DATE	2011-08-03
*	ES PTB01	LA: N 52 17 49.787 LO: E 10 27 37.966 HT: 143.41 m
*	REF-FRAME	ITRF
*	LINK 14	fibre: Dark Channel Length: 420.00 Km Amplifiers: 6
*		OPTICAL-TX: 1552.1500 nm RX: 1552.1550 nm
*		MODEM: Dedicated hardware SIGNAL: 1 PPS on square wave
*		Link Stabilization: YES
*	LINK 16	fibre: AAA Network Length: 72.00 Km Amplifiers: 0
*		OPTICAL-TX: 1542.1000 nm RX: 1542.1500 nm
		MODEM: SATRE 037 SIGNAL: PRN, 20 Mcps
*		Link Stabilization: NO
*	CAL XXX	TYPE: CAL XXX BRIDGED MJD: 55769 EST. UNCERT.: X.XXX ns
*	CAL 214	TYPE: CAL 141 BRIDGED MJD: 55769 EST. UNCERT.: 5.000 ns
*	CAL 213	TYPE: CAL 142 BRIDGED MJD: 55769 EST. UNCERT.: 1.300 ns
	LOC-MON	
*	COMMENTS	unit in 0.1 ps
*		
	data boo	dy proposition (I)
*	EARTH-STA	I LI MJD STTIME NTL TW DRMS SMP ATL REFDELAY
		4 hhmmss s 0.1ps 0.1ps s 0.1ps
]	PTB01 TIM	01 14 56150 000400 119 265739347023X 1226X 120 119 0000000408
		1 14 EC1ED 000700 110 00007000EV 0401V 100 110 000000400

It is suggested adapting the ITU TWSTFT data format for **TWOTFT**. Hence all the data exchanges, processing, calibrations, computations and the related methodology can be kept with only slight modifications. This will save huge time and man powers and speed up its applications.

* EARTH	-STAT	LI	MJD	STTIME	NTL	TW	DRMS	SMP	ATL	REFDELAY	RSIG	CI	S CALR	ESDVAR	ESIG	TMP	HUM	PRES
* LOC	REM			hhmmss	s	0.1ps	0.1ps		s	0.1ps	0.1ps		0.1ps	0.1ps	0.1ps	С	8	mbar
PTB01	TIM01	14	56150	000400	119	265739347023X	1226X	120	119	0000000040870X	0020X	999	9 9999999999	1035000X	2800X	12	98	1013
PTB01	PTB01	14	56150	000700	119	266718670995X	2491X	120	119	0000000040870X	0020X	999	9 9999999999	1035000X	2800X	12	98	1013
PTB01	OCA01	14	56150	001000	119	264311268059X	1497X	120	119	0000000040870X	0020X	999	9 9999999999	1035000X	2800X	12	98	1013
PTB01	IT02	14	56150	001300	119	264702466195X	1937X	120	119	0000000040870X	0020X	213	1 479209X	1035000X	2800X	12	98	1013
PTB01	ROA01	14	56150	001600	119	260338922342X	2520X	120	119	0000000040870X	0020X	217	1 298673X	1035000X	2800X	12	98	1013





Oncoming In the coming years ? 6/6

Application of TWOTFT

- Time link calibrations within a few minute?
- Time transfers with 100 ps?
- Change in the UTC network configuration?

.

➔ A new era of the ground based techniques is back ...





RECOMMENDATION CCTF (2012):

Development of continental-scale fiber optical time and frequency transfer networks and support to studies of improved methods for intercontinental comparisons The Consultative Committee for Time and Frequency (CCTF),

considering

the continuing reduction in uncertainties and instabilities of frequency standards based on optical atomic transitions

that the stabilities of the time and frequency transfer techniques currently used for long-distance comparisons around the world, GNSS and TWSTFT, are insufficient for the needs of comparisons between the new frequency standards,

the demonstrated capability of fiber optical links to realise frequency comparisons over distances of up to the order of 1000 km,





CCTF recommends that

metrology institutes vigorously pursue the development of continental-scale fiber optical time and frequency transfer networks,

research aimed at significantly improving time and frequency transfer over intercontinental distances be actively encouraged and supported, and

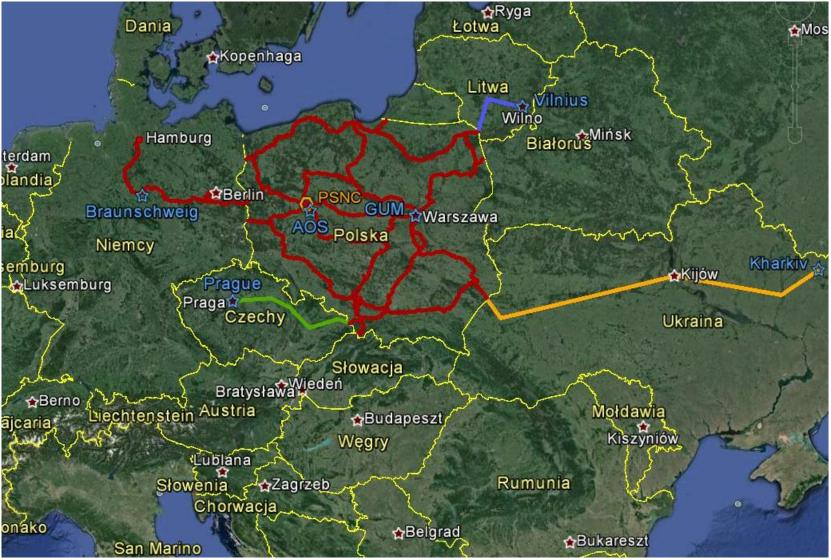
national governments, metrology institutes, optical fiber network providers and operators, space agencies and other relevant bodies consult and coordinate with each other on access to the necessary infrastructures and on possible synergies with other applications of these infrastructures.





PIONIER INTERNATIONAL CONNECTIOS

(courtesy of Pionier International)



Summary

- TW computation at the BIPM since 14 years
- TW plays a major role in evaluation of other techniques
- Combination of TW and GNSS added value
- More TW calibration are needed
- TW DPN and CP expected
- TWOTT a bringing breaking through change
- Real-time developments
- Fundamental role of CCTF WG on TWSTFT





Where we will be in 25 years?





Thank you for your attention!





53rd CGSIC Meeting - Timing Subcommittee

Nashville, Tennessee, 16 September 2013

Chair: Włodzimierz Lewandowski, BIPM Co-Chair: Victor Zhang, NIST

09:00 Introduction – Włodzimierz Lewandowski, BIPM, presented by Victor Zhang

- 09:30 Report from NIST Victor Zhang, NIST
- 10:00 Report from USNO Demetrios Matsakis, USNO
- **10:30 Coffee Break**
- 11:00 Galileo IOV System Time Status Joerg Hahn, ESA, given by Demetrios Matsakis
- 11:20 Time and Navigation Exhibition at the Smithsonian: Report on Opening - Andrew Johnston, National Museum of American History
- 11:40 Update on ITU-R agenda related to time scales Joe White, NRL
- 12:00 Discussion
- 12:30 Session End



