Tennessee Department of Transportation




Field and Aerial Survey Initiatives

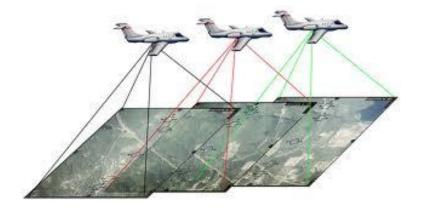
Jim Waters, PE, RLS Assistant Director Design Division

Discussion Topics

- Organization
- Survey Initiatives
- Aerial Survey Initiatives

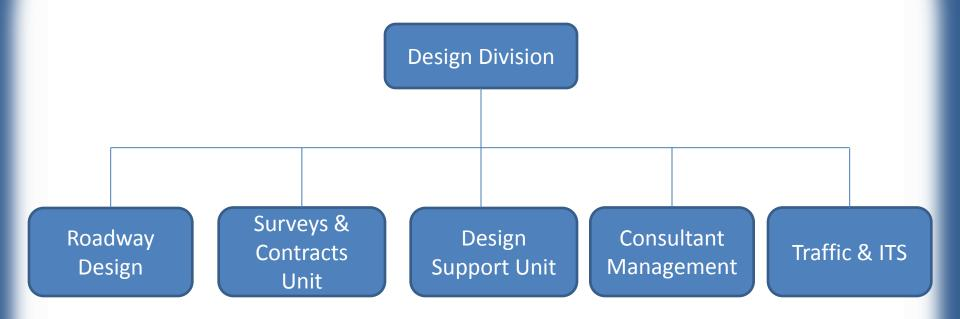






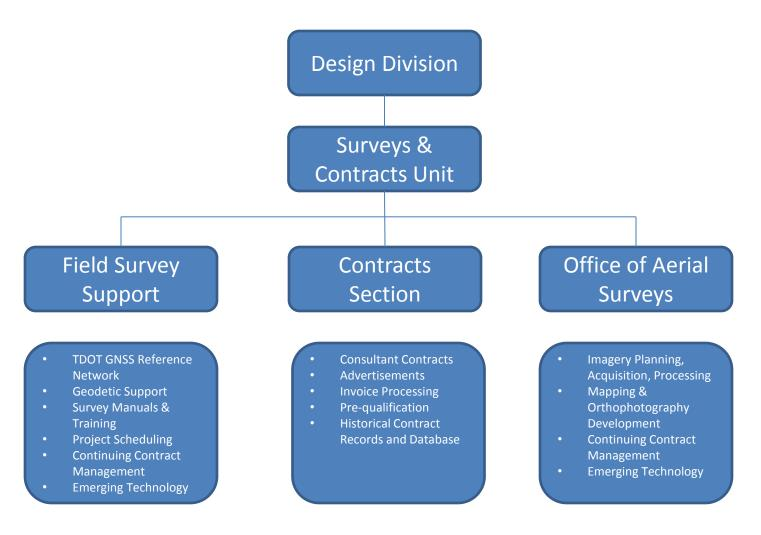


Organization



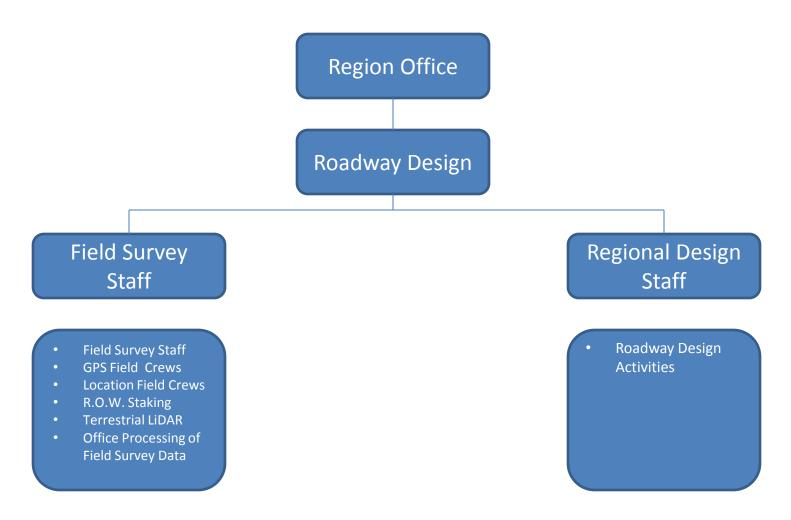


Headquarters





Field Staff Organization





Survey Initiatives















- Installation Began in January 2007
- Reference Stations
 - 42 TDOT Owned Stations
 - 5 ALDOT Stations
 - 9 CERI Stations
 - 6 KYTC Stations
 - 4 MODOT Stations
 - 8 NCDENR Stations
 - 5 USM Stations

79 Stations

22 Supplemental Stations Planned





Typical Reference Station Equipment



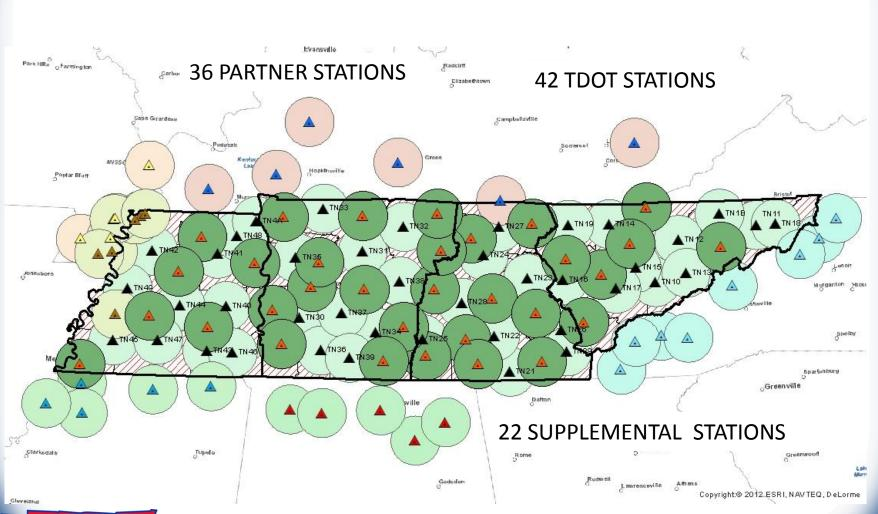










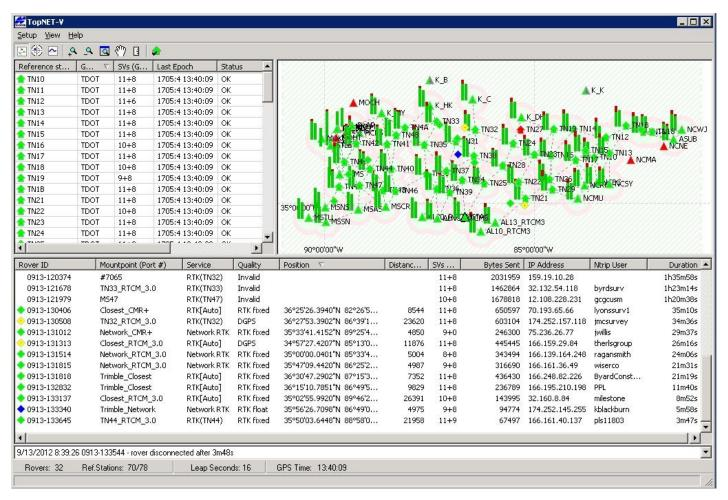




- User Information
 - 154 Contracts in Place
 - 233 Private Rovers
 - 50 TDOT Rovers
 - 283 Potential Rovers
- Contract Fees
 - \$150 Application Fee
 - \$ 25 Per Rover/Per Mo.

- Types of Users
 - Surveying and Engineering Companies
 - Local, State, & Federal Government
 - Equipment Vendors
 - Agricultural Users
 - Utility Companies
 - Construction Contractors
 - Universities
 - Law Enforcement
 - Cemetery
 - Real Estate








- Benefits
 - Ability to do more with less.
 - Real Time Survey Capabilities
 - Post Processing with fewer field staff
 - Others can use network
 - Some Maintenance costs recovered



High Definition Scanning



I-75 Slide in East Tennessee




High Definition Scanning

- 3 Leica Scan Station C10 Scanners Deployed
 - 2 In East TN
 - 1 in West TN
- Collects Up to 50,000 points per second
- Up to 300 mm range
- 360 degree Horizontal Field of View
- 270 degree Vertical Field of View




HDS Example: I-640 Knoxville





HDS Example: I-640 Knoxville





High Definition Scanning

- Benefits
 - Safety
 - Quick Collection
 - Ability to "Mine the Cloud"
 - Collects the Entire Existing Condition
 - As-Builts
 - Safety



Office of Aerial Surveys Initiatives





- Established in 1973
- Responsibilities
 - Collection of Aerial Imagery
 - Processing for Design Scale Mapping
 - Processing for Orthophotography
- Equipment
 - Cesna Grand Caravan (2004)
 - Microsoft Vexcel Ultracam X (2008)
 - Intergraph Photogrammetry Software





- Three Primary Services
 - Flight Acquisition Services
 - Photogrammetry Applications
 - Historical Imagery Support







- Digital Transition
 - Photogrammetry Staff has been using Soft Copy for years.
 - Imagery Acquisition has been film based since inception.
 - Imagery Acquisition began transition to digital in 2008.
- Digital benefits
 - Saves Time
 - Fly, Download, Begin Working (No film developing)
 - Saves Space
 - Large Photo Lab Equipment not required
 - Image Quality
 - Photogrammetrists can see in shadows
 - More Environmentally Friendly
 - Photo Lab Chemicals are eliminated



TDOT's 1st Image



Original Analog Image



2008 Orthophotography






Black and White Film (10,000 Feet AGL)



Digital Color (10,000 Feet AGL)























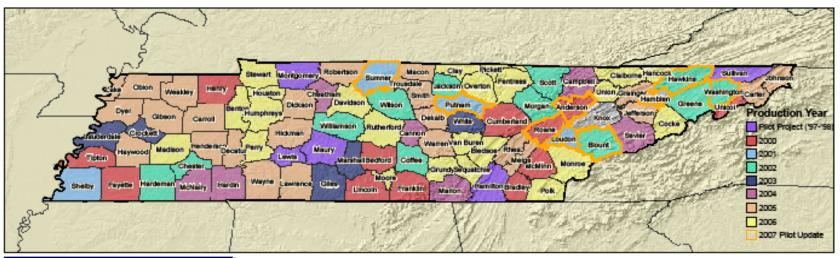
- Tennessee Base Mapping Project (TNBMP)
 - Statewide Imagery managed by the TN
 Department of Finance & Administration (F&A)
 - Historical Imagery Acquired on a county by county basis since 1997, with no plan for maintenance.
 - In 2007, TDOT and F&A developed an agreement where TDOT provides maintenance of TNBMP imagery.
 - One TDOT Administrative Region is collected Annually and processed by TDOT.





Tennessee Base Mapping Program

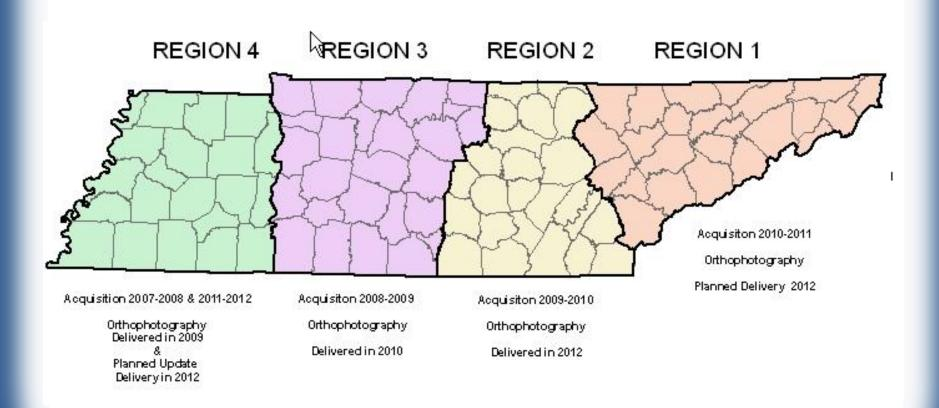
By Production Year



Tennessee Counties By Production Year


Pilot Project: ('97-'98)	2000:	2001:	2002:	2003:	2004:	2005: (*Fall '04 flying)		2006: (*Fall '05 flying)		2007 Pilot Update:
Hamilton Lewis Maury Montgomery Sullivan	Anderson Bedford Bradley Cumberland Fayette Franklin Henry Lincoln McMinn Roane Tipton Unicoi	Sumner Putnam Loudon Hamblen Shelby	Blount Chester Hardeman Hawkins Morgan Scott Coffee Greene Jackson Williamson Washingtor		Hardin Cheatham Campbell Sevier McNairy Cannon Marion	*Haywood *Henderson *Decatur *Wayne *Lawrence Dyer Lake Robertson Jefferson Meigs Hickman Grainger Carter	Weakley Gibson Carroll Warren Obion Trousdale DeKalb Macon Rhea Smith Dickson Johnson	*Madison *Benton *Stewart *Perry *Houston *Humphreys Rutherford Moore Grundy Davidson Sequatchie Van Buren Bledsoe	Clay Overton Pickett Fentress Polk Monroe Union Claiborne Hancock Cocke	Anderson Blount Hamblen Hawkins Loudon Putnam Roane Sumner Washington

TNBMP Schedules





TNBMP Example Image





Questions

CONTACT INFO:

Jim Waters, PE, RLS TDOT – Design Division (615) 741-0450

Jim.Waters@tn.gov



