



GNSS Applications in the Czech Republic

František Vejražka

Czech Technical University in Prague Faculty of Electrical Engineering



Agenda

- ▶ Description of Czech Technical University activities on the field of satellite navigation
- Description of main applications of satellite navigation in the Czech Republic
- Conclusions

Where am I from?



Where am I from? Czech Technical University (CTU)





- ► The oldest technical university in Central Europe
- ► Established on January 18, 1707
- Celebrated 300-th anniversary of formation
- ► Modern polytechnic institute with 25 000 students
- ► Engaged in satellite navigation

- ▶ Omega system precision study for Czech Airlines, 1974
- ► Commuter and military aircrafts navigation
 - Omega receiver, 1975 1980
 - Transit NNSS receiver, 1980 1982
 - GPS receivers, improvement of their precision, 1980 -



- ► R&D of GPS receivers for Czech
 - L410 commuters
 - L159 fighters
 - Army troops



produced by DICOM factory 1990 - 1995



CTU is provider of station, correction

media (CD, flast

► Internet

► VHF RDS Regina


by VLF transmit

users can use our receivers







- Software receiver of GNSS signals for Ministry of Transport
- Experiments with GIOVE A/B signals reception



What have we done there? EGR - development tool for SW receivers



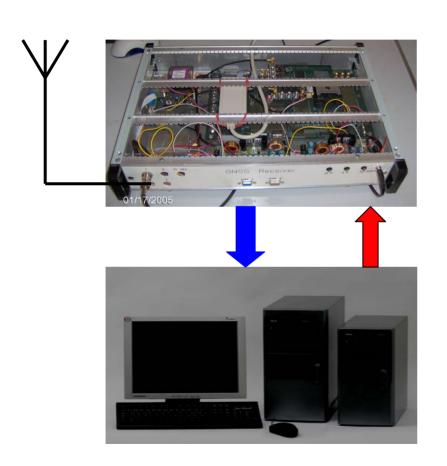
What have we done there? Development procedure with EGR




Compiled program saved in receiver memory Testing

Program in Simulink Compilation
Testing, validation

What have we done there? Development procedure with EGR

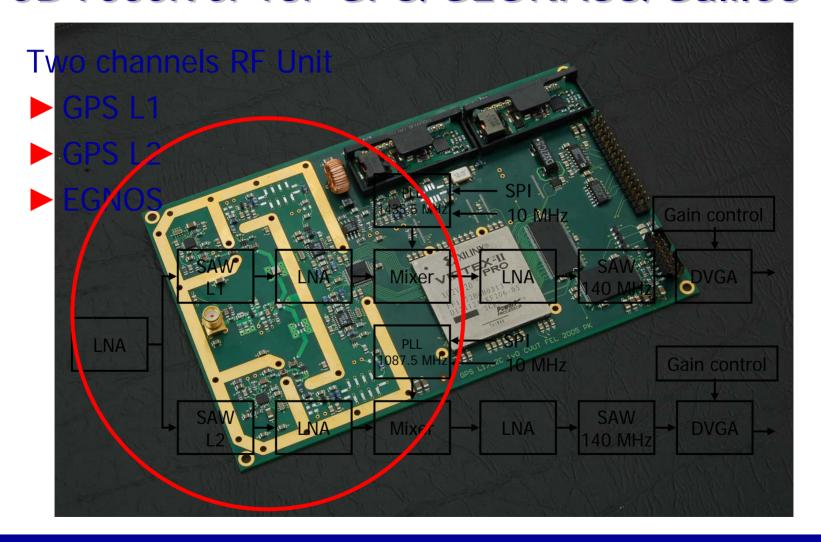




Compiled program saved in receiver memory Testing

Program in Simulink Compilation
Testing, validation

What have we done there? PCB receiver for GPS/GLONASS/Galileo



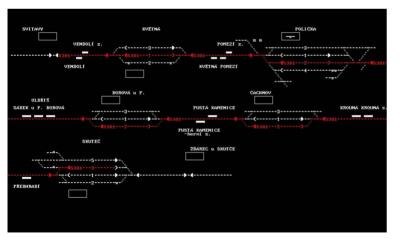
What have we done there? Receiver applications in railway safety

Locomotive On Board Unit



Control Panel of Locomotive On Board Unit

Dispatcher Screen





Czech Republic Ministry of Transport project

"Czech Republic Participation in the Project GALILEO"

- Two activities described above
 - SW receiver
 - SW (Galileo) receiver applications in railways were its pilot projects

"CR participation in GALILEO" pilot projects

- 1. Experimental receiver for GNSS
- 2. Control and securing of secondary railway lines using GNSS
- Optimization of road transport control using GNSS
- 4. Information system for support of danger goods transport using GNSS
- Monitoring and control of movements on airports using GNSS

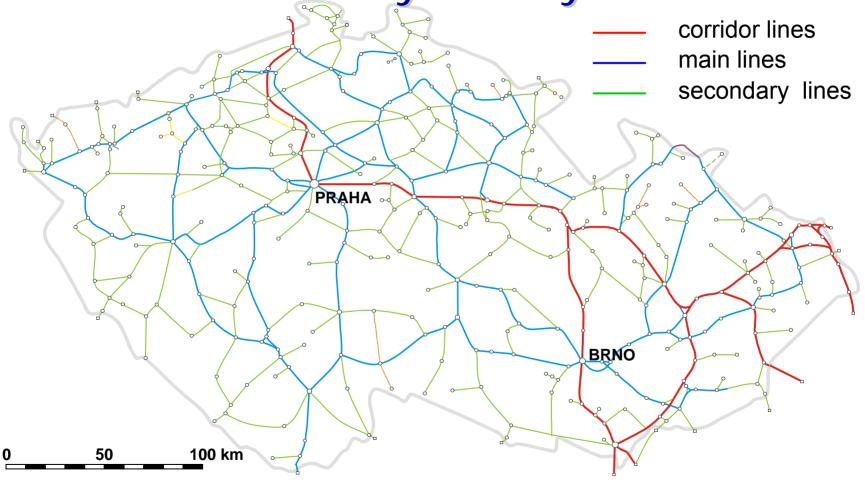
Pilot project 1 Experimental receiver for GNSS

- Described above
- Galileo isn't in the air
 - ⇒ used
 - GPS
 - Glonass
 - Galileo
 - Compas
- ► More complex receiver
- ► EGR powerful development tool

Pilot project 1 Experimental receiver for GNSS

- Described above
- Galileo isn't in the air
 - ⇒ used
 - GPS
 - Glonass
 - Galileo
 - Compas
- ► More complex receiver
- ► EGR powerful development tool


- Corridor and Main Lines
 - agree with European Train Control System (ETCS)
 - very expensive
- Secondary Lines
 - density of lines is very high





- ► Corridor and Main Lines
 - agree with European Train Control System (ETCS)
 - very expensive
- ► Secondary Lines
 - density of lines is very high
 - national system
 - deployed along lines
 - ► damaged by unauthorized persons often
 - unreliable not able to prevent accidents
 - complicated operation
 - calls for human power
 - needs modernization





Pilot project 3 Road transpor

Road transport optimization using GNSS

traffic lights contr

density of transpo

detectors

▶ expensive

▶not flexible

floating cars

priority of rescue

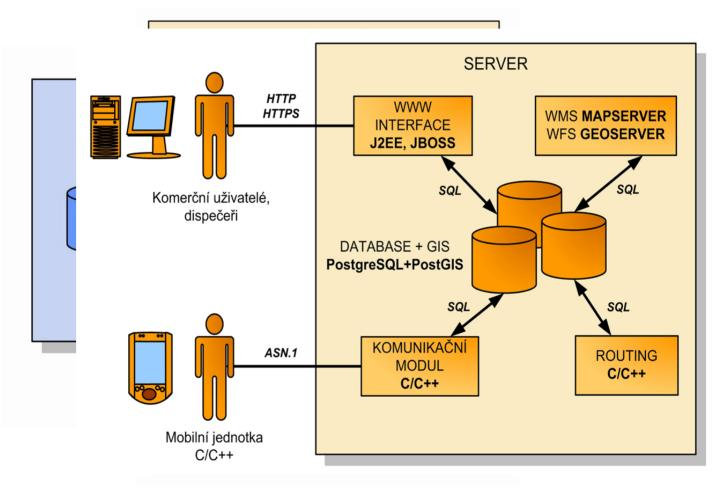
rescue teams support





- ▶ Data sheet describing goods
- ► OBU Initialization
 - data sheet transfer into OBU
- ▶ Track generation
 - client SW
 - transfer into dispatcher unit
- ► Truck surveillance
 - alarm and goods description for rescue unit in danger situation
- ► Final stop
 - generation of protocol about transport







Pilot project 5 GNSS for control of movement on airport



Other activities in CR handicapped people support

- ► Blind people support
 - GPS receiver combined with GPRS communicator
 - transmission of position into centre of supervision
 - TV camera connection is planned
 - backward voice channel as part of GPRS communicator


Other activities in CR CZEPOS - network of reference stations



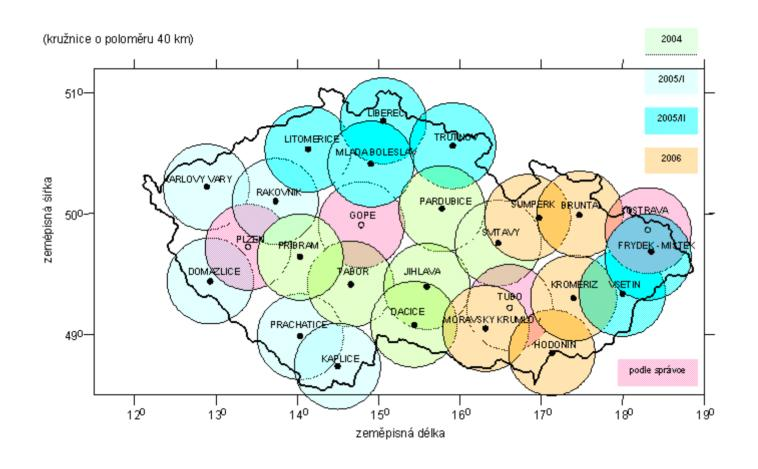
RESEARCH INSTITUTE OF GEODESY, TOPOGRAPHY AND CARTOGRAPHY

Geodetic Observatory Pecný






Other activities in CR CZEPOS - network of reference stations



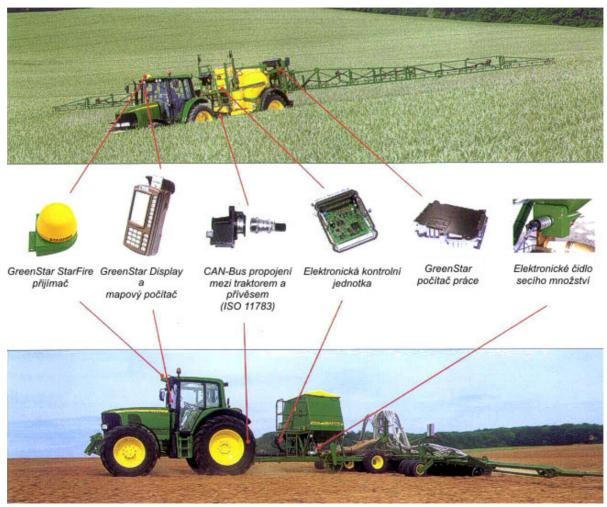
Other activities in CR CZEPOS - network of reference stations







Other activities in CR Precision agriculture



Other activities in the Czech Republic

► R&D and production of

 OBU's for highway toll collection CNS systems for trucks track reco 19:48 Fischb 20:05 Sch

CONCLUSIONS (1/4)

- Many people in the CR don't feel a need for implementation of satellite navigation in common life
 - life is well organized
 - traffic ways are simple and lucid
 - inhabitants density is reasonable
 - satellite navigation is used in mass volume in
 - geodetical works
 - car navigation
 - transmitters and communications systems synchronization
 - recreational activities

CONCLUSIONS (2/4)

- Czech Government pays attention to satellite navigation
 - to Galileo first of all
 - ministry of transport has person charged with attendance of Galileo program development
 - Prime Minister has expressed his personal interest in Galileo applications progress

CONCLUSIONS (3/4)

- Czech governmental officers should
 - have objective information concerning of technical parameters of systems compared in the same point on time scale
 - know week and strong properties of all SATNAV systems
 - recognize that SATNAV systems are not political problems but a means of life safety
 - know that it is impossible to measure given position with probability equal 1

CONCLUSIONS (4/4)

- Czech Technical University
 - is source of theoretical and practical knowledge for our
 - industry
 - users
 - Government (from time to time ©)
 - contributed to implementation of GPS into the Czech Army

Thank you for your attention

František Vejražka vejrazka@fel.cvut.cz phone +420 2 2435 3406





