## **U.S. Coast Guard Navigation Center**





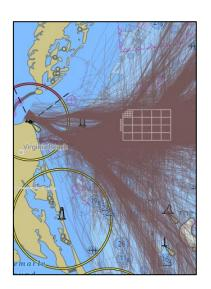
U.S. Department of Homeland Security **United States Coast Guard** 

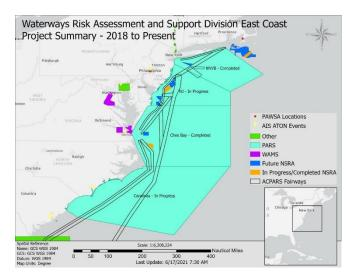


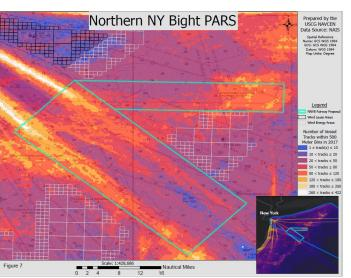


# **U.S. Coast Guard Navigation Center**

Develop products and deliver services that enable a data-driven approach to assessing operational risk in waterways management.














### **NAVCEN Organization**

- **Waterways Risk Assessment and Support Division**
- **Maritime Traffic and Tracking Analysis Division**
- **Navigation Information Service** and GPS Interface Division
- **Maritime Safety Information Distribution Division**



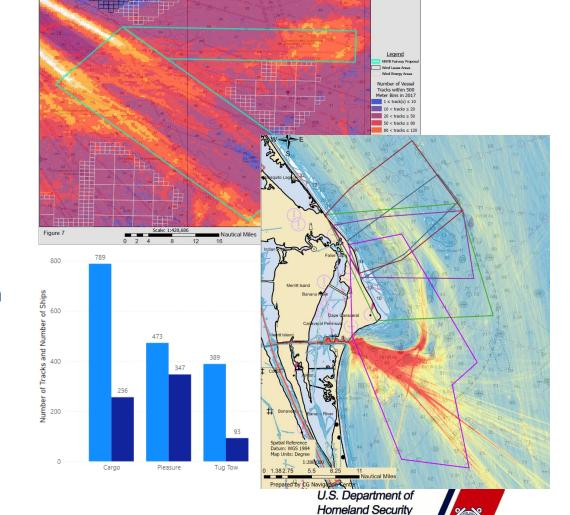






#### **Data Driven Decisions**

- Waterways Utilization Studies
  - Port Access Route Study (PARS)
  - Ports and Waterways Safety Assessment (PAWSA)
  - Waterways AnalysisManagement System (WAMS)
- Adaptable Waterway Analysis
  - Commercial Space Operations
  - 5P Brief to White House Clean Energy Advisor
  - Great Lakes Ice Breaking
  - Field support for OGA coordination



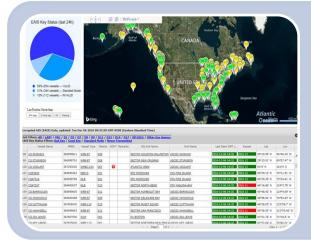
United States

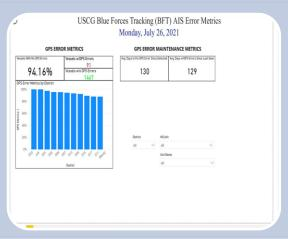
Northern NY Bight PARS





### **Maritime Traffic & Tracking Analysis Division**







AIS Compliance & Enforcement

Commercial Blue Forces

**AIS Data Analysis** 

Data quality

Database

development

Analytical insights

AIS Data Distribution

Historical Data
Sharing
Live Data Feeds



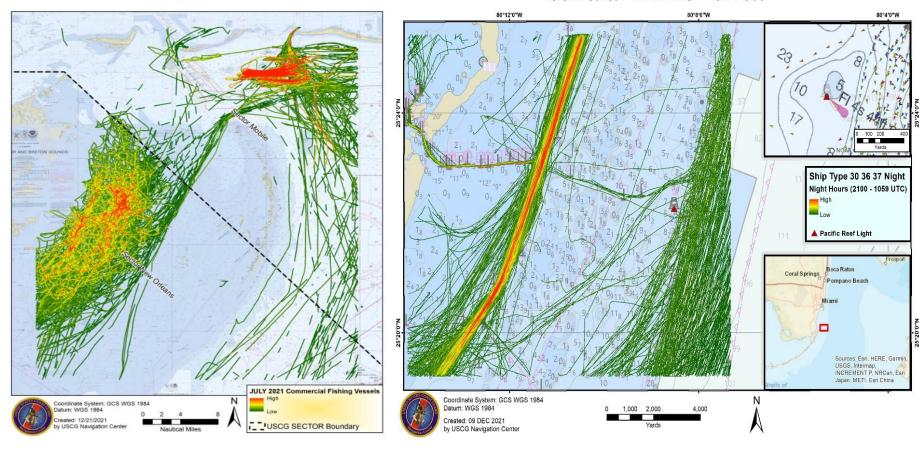




### **Supporting USCG Field Operations**

CG Sector New Orleans HIST 2021-365

CG District 7 DPW HIST 2021-359










#### **Marine Environmental Protection & LMR**

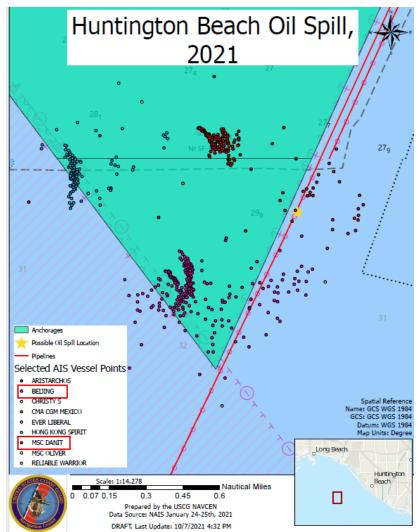


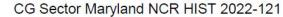


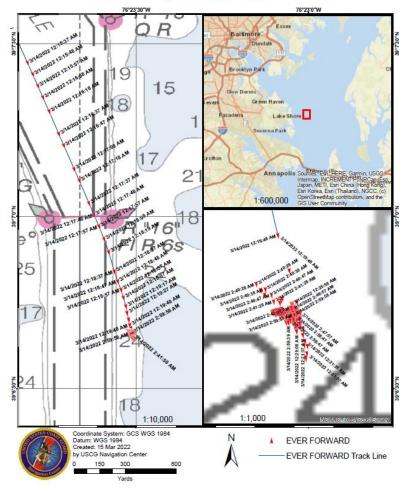




### **Casualty Investigations**





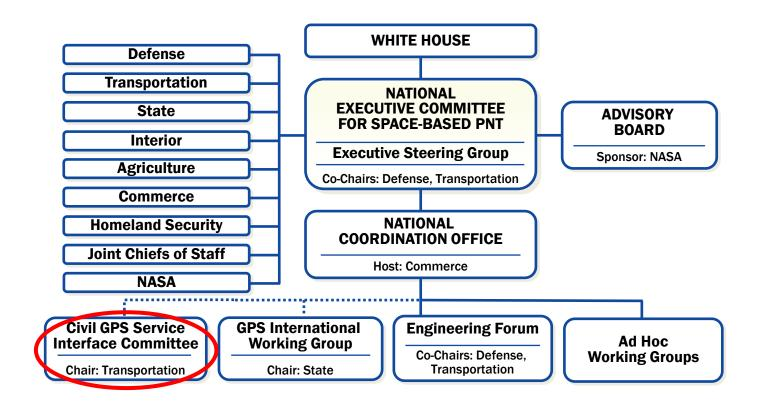








#### **U.S. Space-Based PNT Organization Structure**

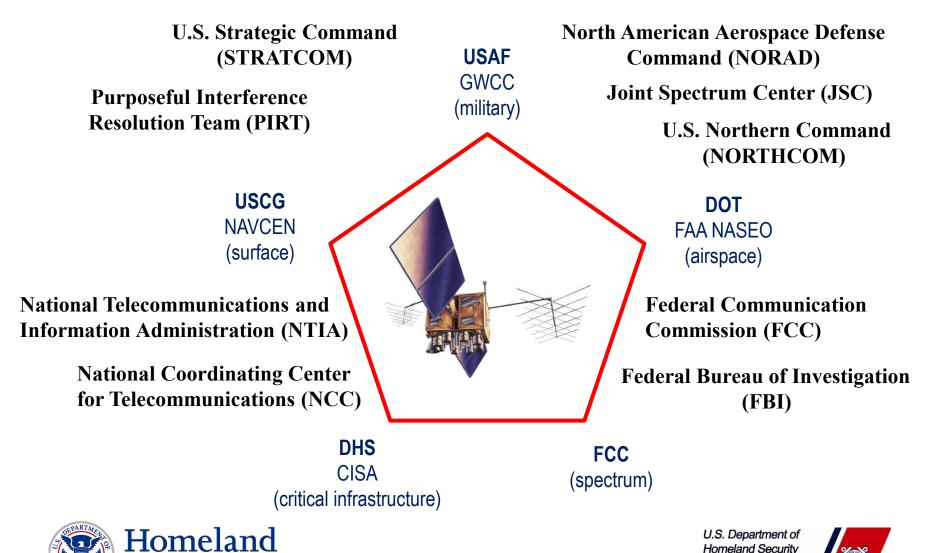






Security

### **CRUCIBLE P5 OPCEN Group**



United States

# **Questions?**



